## +NOTICE!!

### These documents have been scanned!

### Do not place un-scanned documents beneath this notice!

### Do not remove this notice from this file!

GPO Jacket No. 560-102 Print Order 61549 Rise Business Services, LLC Job=AZ15 9/24/2019

# Box Number= AZ15282

### 

### Claim Begin-End: AMC416185-AMC416187

**1 Initial Receipt** 



AZ15282-1 AMC416185-AMC457014

United States Department of the Interior Bureau of Land Management LANDS/RECREATION & PLANNING ONE N CENTRAL AVE PHOENIX, AZ 85004 -2203 Phone: 602-417-9200

Receipt

No:

2582953

Transaction #: 2662557 Date of Transaction: 06/04/2012 ENTERED INTO COMPUTER

JUN 11 2012 PB

CUSTOMER:

THREE METAL MINING COMPANY 2724 W WARNER RD CHANDLER,AZ 85224-1649 US

LINE #	QTY	DESCRIPTION	REMARKS	UNIT PRICE	TOTAL
1	3.00	LOCATABLE MINERALS / MINING CLAIMS- NEW,UNADJUD, ONE OR MORE AUTH NOS / NEW MINING CLAIM LOCATION FEE \$34 <b>CASES:</b> AMC416185/\$34.00, AMC416186/\$34.00, AMC416187/\$34.00		- n/a -	102.00
2		LOCATABLE MINERALS / MINING CLAIMS- NEW,UNADJUD, ONE OR MORE AUTH NOS / NEW MINING CLAIM PROCESSING FEE \$15 <b>CASES:</b> AMC416185/\$15.00, AMC416186/\$15.00, AMC416187/\$15.00		- n/a -	45.00
3	3.00	LOCATABLE MINERALS / MINING CLAIMS- NEW,UNADJUD, ONE OR MORE AUTH NOS / NEW MINING CLAIM MAINT FEE \$140 <b>CASES:</b> AMC416185/\$140.00, AMC416186/\$140.00, AMC416187/\$140.00		- n/a -	420.00
			ТОТА	L:	\$567.00

		PAYMENT INFORMATION		
NOTE: Ite	ms will appear on cred	lit card statement as "Bureau of Land Mgmt	CO".	
1 AMOUNT:		557.00	POSTMARKED:	N/A
	TYPE:	CASH	RECEIVED:	06/04/2012
		THREE METAL MINING COMPANY 2724 W WARNER RD CHANDLER AZ 85224-1649 US		
2	AMOUNT:	10.00	POSTMARKED:	N/A
	TYPE:	CREDIT CARD	RECEIVED:	06/04/2012
	NAME:	THREE METAL MINING COMPANY 2724 W WARNER RD		

Receipt

CHANDLER AZ 85224-1649 US		
CARD NO:	XXXXXXXXXXXX8171 AUTH CODE: 09481	
NAME ON CARD:	MICHAEL R SMITH	
EXPIRES:	03/2015	
SIGNATURE:		

REMARKS

This receipt was generated by the automated BLM Collections and Billing System and is a paper representation of a portion of the official electronic record contained therein.

## NOTICE!!

## These documents have been scanned!

## Do not place un-scanned documents beneath this notice!

### Do not remove this notice from this file!

GPO Jacket No. 560-102 Print Order 61549 Rise Business Services, LLC Job=AZ15 9/24/2019

Box Number= AZ15282

### 

### Claim Begin-End: AMC416185-AMC416187

2 Correspondence



AZ15282-1 AMC416185-AMC457014



BUREAU OF LAND MANAGEMENT Arizona State Office One North Central Avenue, Suite 800 Phoenix, Arizona 85004-4427 www.blm.gov/az/



### JUN 0 9 2015

In Reply Refer To: 3800 (9310) PB AMC412320, AMC412566, AMC416185

#### CERTIFIED MAIL - RETURN RECEIPT REQUESTED No. 7014 0150 0000 5453 0498

#### DECISION

:

THOMAS K BAKER 2724 W WARNER RD CHANDLER, AZ 85224-1649 This decision affects those claims shown in the block below.

#### AMC412320, AMC412566, AMC412567, AMC412568, AMC416187 GOLDEN ARROWHEAD 1, BIG STRIKE, GOLDEN ARROWHEAD 2, THREE METAL MONSTER, GOLDEN ARROWHEAD 3

#### DECISION VACATED

The decision of March 09, 2015, declaring the above listed mining claims forfeit for failure to file the required corrected waiver for the 2015 assessment year, is hereby vacated.

Upon further investigation, our records show receipt of the requested corrected waiver filed on November 13, 2014. Our records have been updated to show the claim in a current status.

Please include your AMC serial number(s) on all correspondence. If additional information is required, please call Pauline Brown at 602-417-9360.

Sincerely

Rebecca Heick Acting Deputy State Director Lands and Minerals Division

OFFICIAL COPIEJ. /CENTRAL FILES/

/READ/ /OTTCE/

/AUTHOR



JUN 0 9 2015

In Reply Refer To: 3800 (9310) PB AMC412320, AMC412566, AMC416185

### CERTIFIED MAIL - RETURN RECEIPT REQUESTED No. 7014 0150 0000 5453 0498

#### DECISION

:

:

THOMAS K BAKER 2724 W WARNER RD CHANDLER, AZ 85224-1649 This decision affects those claims shown in the block below.

AMC412320, AMC412566, AMC412567, AMC412568, AMC416187 GOLDEN ARROWHEAD 1, BIG STRIKE, GOLDEN ARROWHEAD 2, THREE METAL MONSTER, GOLDEN ARROWHEAD 3

188 ENTERED JUN 1 2 2015

#### DECISION VACATED

The decision of March 09, 2015, declaring the above listed mining claims forfeit for failure to file the required corrected waiver for the 2015 assessment year, is hereby vacated.

Upon further investigation, our records show receipt of the requested corrected waiver filed on November 13, 2014. Our records have been updated to show the claim in a current status.

Please include your AMC serial number(s) on all correspondence. If additional information is required, please call Pauline Brown at 602-417-9360.

Sincerely

5/ VJ Garret

/s/Rebecca Heick Rebecca Heick Acting Deputy State Director Lands and Minerals Division



BUREAU OF LAND MANAGEMENT Arizona State Office One North Central Avenue, Suite 800 Phoenix, Arizona 85004-4427 www.blm.gov/az/

MAR 0 9 2015

In Reply Refer To: 3800 (9330) PB AMC412320, AMC412566, AMC416185

#### CERTIFIED MAIL - RETURN RECEIPT REQUESTED No. 7014 0150 0000 5453 5738

DECISION

THOMAS K BAKER 2724 W WARNER RD CHANDLER, AZ 85224-1649 This decision affects those claims shown in the block below:

AMC412320, AMC412566, AMC412567, AMC412568, AMC416187 GOLDEN ARROWHEAD 1, BIG STRIKE, GOLDEN ARROWHEAD 2, THREE METAL MONSTER, GOLDEN ARROWHEAD 3

#### MINING CLAIMS DECLARED FORFEIT

The mining claims listed above have been declared forfeit for failure to file the required maintenance fee payment or submit an <u>acceptable</u> small miner's maintenance fee waiver (waiver).

Claimants are required to pay an annual non-refundable maintenance fee of \$155 per 20 acres or portion thereof, or submit a waiver, on or before September 1 of each year. These requirements were established by 30 (United States Code) 28f-l, as amended, and 43 Code of Federal Regulations (CFR) 3834 and 3835.

Our records show receipt of a small miner's waiver received on or before September 1, 2014, for the 2015 assessment year, for the claims listed above, however, there were defects on the waiver and it was not acceptable as submitted. You received a certified letter requesting that the defects be cured within 60 days from the date you received the letter or the claims would be declared forfeit. The 60-day time period has expired and the defects on the waiver have not been corrected. Therefore, the claims are forfeit.

#### **Reclamation Requirements**

This decision does not relieve you of the liability for reclamation of all areas disturbed by your activities on lands covered by the subject mining claim(s) and/or site(s). After you complete the reclamation, you must notify the authorized officer of the appropriate surface managing agency so that the authorized officer may conduct a final site inspection and determine whether you may be released from liability.

If you fail to reclaim the land to the satisfaction of the authorized officer, the surface management agency may cite you for noncompliance under its surface management regulations. (U) For land administered by the Bureau of Land Management (BLM), if you fail to reclaim the land to the satisfaction of the authorized officer as required in 43 CFR Subpart 3809, BLM will issue an order of noncompliance under 43 CFR 3809.601(a). If you fail to comply with the noncompliance order, BLM may take further action under 43 CFR 3809.604. Failure to conduct reclamation is a prohibited act that may subject you to criminal penalties. See 43 CFR 3809.605(h) and 43 CFR 3809.700.

#### **Appeal Procedures**

This decision may be appealed to the Interior Board of Land Appeals, Office of the Secretary, in accordance with the regulations contained in 43 CFR, Part 4, and the enclosed Form 1842-1. If an appeal is taken, your notice of appeal must be filed in this office (at the above address) within 30 days from receipt of this decision. The appellant has the burden of showing that the decision appealed from is in error.

If you wish to file a petition pursuant to regulation 43 CFR 4.21 (58 FR 4939, January 19, 1993) for a stay of the effectiveness of this decision during the time that your appeal is being reviewed by the Board, the petition for a stay must accompany your notice of appeal. A petition for a stay is required to show sufficient justification based on the standards listed below. Copies of the notice of appeal and petition for a stay **must** also be submitted to each party named in this decision and to the Interior Board of Land Appeals and to the appropriate Office of the Solicitor (see 43 CFR 4.413) at the same time the original documents are filed with this office. If you request a stay, you have the burden of proof to demonstrate that a stay should be granted.

#### **Standards for Obtaining a Stay**

Except as otherwise provided by law or other pertinent regulation, a petition for a stay of a decision pending appeal shall show sufficient justification based on the following standards:

- 1) The relative harm to the parties if the stay is granted or denied,
- 2) The likelihood of the appellant's success on the merits,
- 3) The likelihood of immediate and irreparable harm if the stay is not granted, and
- 4) Whether the public interest favors granting the stay.

Please include your AMC serial number(s) on all correspondence. If additional information is required, please call Pauline Brown, at 602-417-9360.

Sincerely,

Beblecco Heich

Rebecca Heick Acting Deputy State Director Lands and Minerals Division

Enclosure



BUREAU OF LAND MANAGEMENT Arizona State Office One North Central Avenue, Suite 800 Phoenix, Arizona 85004-4427 www.blm.gov/az/



MAR 0 9 2015

In Reply Refer To: 3800 (9330) PB AMC412320, AMC412566, AMC416185

#### CERTIFIED MAIL - RETURN RECEIPT REQUESTED No. 7014 0150 0000 5453 5738

#### DECISION

THOMAS K BAKER 2724 W WARNER RD CHANDLER, AZ 85224-1649

This decision affects those claims shown in the block below:

AMC412320, AMC412566, AMC412567, AMC412568, AMC416187 GOLDEN ARROWHEAD 1, BIG STRIKE, GOLDEN ARROWHEAD 2, THREE METAL MONSTER, GOLDEN ARROWHEAD 3

#### MINING CLAIMS DECLARED FORFEIT

The mining claims listed above have been declared forfeit for failure to file the required maintenance fee payment or submit an <u>acceptable</u> small miner's maintenance fee waiver (waiver).

Claimants are required to pay an annual non-refundable maintenance fee of \$155 per 20 acres or portion thereof, or submit a waiver, on or before September 1 of each year. These requirements were established by 30 (United States Code) 28f-l, as amended, and 43 Code of Federal Regulations (CFR) 3834 and 3835.

Our records show receipt of a small miner's waiver received on or before September 1, 2014, for the 2015 assessment year, for the claims listed above, however, there were defects on the waiver and it was not acceptable as submitted. You received a certified letter requesting that the defects be cured within 60 days from the date you received the letter or the claims would be declared forfeit. The 60-day time period has expired and the defects on the waiver have not been corrected. Therefore, the claims are forfeit.

#### **Reclamation Requirements**

This decision does not relieve you of the liability for reclamation of all areas disturbed by your activities on lands covered by the subject mining claim(s) and/or site(s). After you complete the reclamation, you must notify the authorized officer of the appropriate surface managing agency so that the authorized officer may conduct a final site inspection and determine whether you may be released from liability.

If you fail to reclaim the land to the satisfaction of the authorized officer, the surface management agency may cite you for noncompliance under its surface management regulations.

For land administered by the Bureau of Land Management (BLM), if you fail to reclaim the land to the satisfaction of the authorized officer as required in 43 CFR Subpart 3809, BLM will issue an order of noncompliance under 43 CFR 3809.601(a). If you fail to comply with the noncompliance order, BLM may take further action under 43 CFR 3809.604. Failure to conduct reclamation is a prohibited act that may subject you to criminal penalties. See 43 CFR 3809.605(h) and 43 CFR 3809.700.

#### **Appeal Procedures**

This decision may be appealed to the Interior Board of Land Appeals, Office of the Secretary, in accordance with the regulations contained in 43 CFR, Part 4, and the enclosed Form 1842-1. If an appeal is taken, your notice of appeal must be filed in this office (at the above address) within 30 days from receipt of this decision. The appellant has the burden of showing that the decision appealed from is in error.

If you wish to file a petition pursuant to regulation 43 CFR 4.21 (58 FR 4939, January 19, 1993) for a stay of the effectiveness of this decision during the time that your appeal is being reviewed by the Board, the petition for a stay must accompany your notice of appeal. A petition for a stay is required to show sufficient justification based on the standards listed below. Copies of the notice of appeal and petition for a stay **must** also be submitted to each party named in this decision and to the Interior Board of Land Appeals and to the appropriate Office of the Solicitor (see 43 CFR 4.413) at the same time the original documents are filed with this office. If you request a stay, you have the burden of proof to demonstrate that a stay should be granted.

#### **Standards for Obtaining a Stay**

Except as otherwise provided by law or other pertinent regulation, a petition for a stay of a decision pending appeal shall show sufficient justification based on the following standards:

- 1) The relative harm to the parties if the stay is granted or denied,
- 2) The likelihood of the appellant's success on the merits,
- 3) The likelihood of immediate and irreparable harm if the stay is not granted, and
- 4) Whether the public interest favors granting the stay.

Please include your AMC serial number(s) on all correspondence. If additional information is required, please call Pauline Brown, at 602-417-9360.

Sincerely,

Bebecca Heich

Rebecca Heick Acting Deputy State Director Lands and Minerals Division

Enclosure

#### **CERTIFIED MAIL UNITED STATES** 1.52 ÷ FIRST-CLASS MAIL DEPARTMENT OF THE INTERIOR neopost 03/10/2015 Bureau of Land Management **\$06.69** Arizona State Office **US POSTAGE** US OFFICIAL MAIL \$ 300 Penalty For Private Use 1 North Central Avenue, Suite 800 Phoenix, Arizona 85004 ZIP 85004 7014 0150 0000 5453 5738 041L11101433 **Official Business** Penalty for Private Use, \$300 THOMAS K BAKER PHOENIX ARIZONA 2724 W WARNER RD CHANDLER AZ 85224-1649 2015 APR 13 🗁 2:33 301300 AMJa NIXIE 850 5E 1009 0004/08/15 RETURN TO SENDER UNCLAIMED UNABLE TO FORWARD BC: 85004442700 85004442700 ±1714-00980-11-38 80522444293

5	- Barris ()		
	-	*	

and the	SENDER: COMPLETE THIS SECTION	COMPLETE THIS SECTION ON DELIVERY
*	<ul> <li>Complete items 1, 2, and 3. Also complete item 4 if Restricted Delivery is desired.</li> <li>Print your name and address on the reverse so that we can return the card to you.</li> <li>Attach this card to the back of the mailpiece, or on the front if space permits.</li> <li>1. Article Addressed to: THOMAS K BAKER 2724 W WARNER RD</li> </ul>	A. Signature       □ Agent         X       □ Addressee         B. Received by (Printed Name)       C. Date of Delivery         D. Is delivery address different from item 1?       □ Yes         If YES, enter delivery address below:       □ No
	CHANDLER AZ 85224-1649 ADJ/PB/AMC412320, AMC412566, AMC416185	3. Service Type         □ Certified Mail <sup>®</sup> □ Priority Mail Express <sup>™</sup> □ Registered       □ Return Receipt for Merchandise         □ Insured Mail       □ Collect on Delivery         4. Restricted Delivery? (Extra Fee)       □ Yes
	(Transfer from service labely	01.50 0000 5453 5738 Return Receipt



BUREAU OF LAND MANAGEMENT Arizona State Office One North Central Avenue, Suite 800 Phoenix, Arizona 85004-4427 www.blm.gov/az/

MAR 0 9 2015

In Reply Refer To: 3800 (9330) PB AMC412320, AMC412566, AMC416185

CERTIFIED MAIL - RETURN RECEIPT REQUESTED No. 7014 0150 0000 5453 5721

#### DECISION

THREE METAL MINING CO MICHAEL R SMITH 5348 E DECATUR ST MESA, AZ 85205-6504

This decision affects those claims shown in the block below:

AMC412320, AMC412566, AMC412567, AMC412568, AMC416187 GOLDEN ARROWHEAD 1, BIG STRIKE, GOLDEN ARROWHEAD 2, THREE METAL MONSTER, GOLDEN ARROWHEAD 3

#### MINING CLAIMS DECLARED FORFEIT

The mining claims listed above have been declared forfeit for failure to file the required maintenance fee payment or submit an <u>acceptable</u> small miner's maintenance fee waiver (waiver).

Claimants are required to pay an annual non-refundable maintenance fee of \$155 per 20 acres or portion thereof, or submit a waiver, on or before September 1 of each year. These requirements were established by 30 (United States Code) 28f-l, as amended, and 43 Code of Federal Regulations (CFR) 3834 and 3835.

Our records show receipt of a small miner's waiver received on or before September 1, 2014, for the 2015 assessment year, for the claims listed above, however, there were defects on the waiver and it was not acceptable as submitted. You received a certified letter requesting that the defects be cured within 60 days from the date you received the letter or the claims would be declared forfeit. The 60-day time period has expired and the defects on the waiver have not been corrected. Therefore, the claims are forfeit.

#### **Reclamation Requirements**

This decision does not relieve you of the liability for reclamation of all areas disturbed by your activities on lands covered by the subject mining claim(s) and/or site(s). After you complete the reclamation, you must notify the authorized officer of the appropriate surface managing agency so that the authorized officer may conduct a final site inspection and determine whether you may be released from liability.

If you fail to reclaim the land to the satisfaction of the authorized officer, the surface management agency may cite you for noncompliance under its surface management regulations.



VATCATE

For land administered by the Bureau of Land Management (BLM), if you fail to reclaim the land to the satisfaction of the authorized officer as required in 43 CFR Subpart 3809, BLM will issue an order of noncompliance under 43 CFR 3809.601(a). If you fail to comply with the noncompliance order, BLM may take further action under 43 CFR 3809.604. Failure to conduct reclamation is a prohibited act that may subject you to criminal penalties. See 43 CFR 3809.605(h) and 43 CFR 3809.700.

#### **Appeal Procedures**

This decision may be appealed to the Interior Board of Land Appeals, Office of the Secretary, in accordance with the regulations contained in 43 CFR, Part 4, and the enclosed Form 1842-1. If an appeal is taken, your notice of appeal must be filed in this office (at the above address) within 30 days from receipt of this decision. The appellant has the burden of showing that the decision appealed from is in error.

If you wish to file a petition pursuant to regulation 43 CFR 4.21 (58 FR 4939, January 19, 1993) for a stay of the effectiveness of this decision during the time that your appeal is being reviewed by the Board, the petition for a stay must accompany your notice of appeal. A petition for a stay is required to show sufficient justification based on the standards listed below. Copies of the notice of appeal and petition for a stay **must** also be submitted to each party named in this decision and to the Interior Board of Land Appeals and to the appropriate Office of the Solicitor (see 43 CFR 4.413) at the same time the original documents are filed with this office. If you request a stay, you have the burden of proof to demonstrate that a stay should be granted.

#### **Standards for Obtaining a Stay**

Except as otherwise provided by law or other pertinent regulation, a petition for a stay of a decision pending appeal shall show sufficient justification based on the following standards:

- 1) The relative harm to the parties if the stay is granted or denied,
- 2) The likelihood of the appellant's success on the merits,
- 3) The likelihood of immediate and irreparable harm if the stay is not granted, and
- 4) Whether the public interest favors granting the stay.

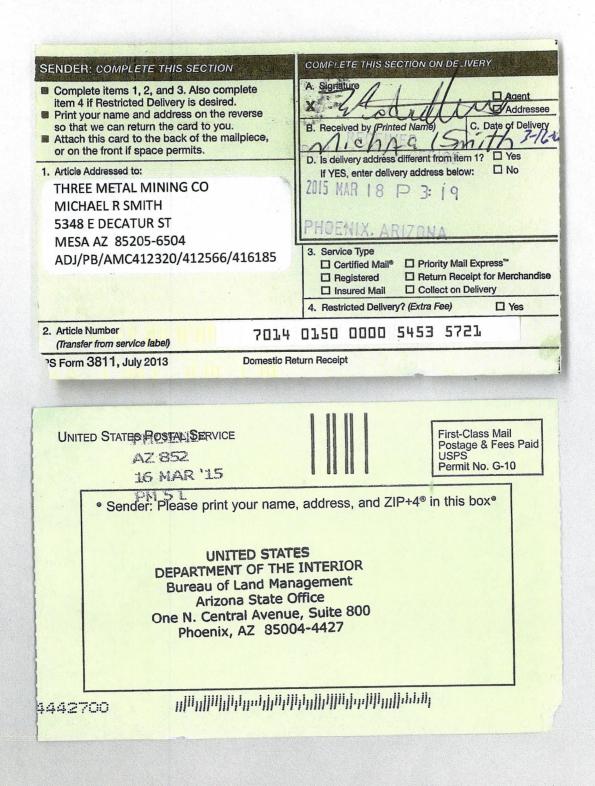
Please include your AMC serial number(s) on all correspondence. If additional information is required, please call Pauline Brown, at 602-417-9360.

Sincerely,

Bebecco Heich

Rebecca Heick Acting Deputy State Director Lands and Minerals Division

Enclosure





BUREAU OF LAND MANAGEMENT Arizona State Office One North Central Avenue, Suite 800 Phoenix, Arizona 85004-4427 www.blm.gov/az/



NOV 0 4 2014

In Reply Refer To: 3800 (9310) PB AMC412320, AMC412566, AMC414062, AMC416185, AMC420271, AMC421120

CERTIFIED MAIL - RETURN RECEIPT REQUESTED 7014 0150 0000 5453 3406

NOTICE

THREE METAL MINING CO, MICHAEL R. SMITH 5348 E. DECATUR ST. MESA, AZ 85205-6504

GOLDEN ARROWHEAD 1, BIG STRIKE, GOLDEN ARROWHEAD 2, THREE METAL MONSTER, THREE METAL MONSTER2, THREE METAL MONSTER3, THREE METAL MONSTER4, GOLDEN ARROWHEAD 3, TROY #1, GOLDEN ARROWHEAD #4 AMC412320, AMC412566, AMC412567, AMC412568, AMC414062, AMC414063, AMC414064, AMC416187, AMC420271, AMC421120

Maintenance Fee Waiver Held for Rejection

This office received the Maintenance Fee Waiver Certification (waiver) for the above listed mining claim(s). The waiver is not properly completed and does not meet the annual filing requirements.

In accordance with 43 Code of Federal Regulations (CFR) 3835.10, the name, address, and original signatures of all owners of the mining claim must be included on the waiver form. Please correct the discrepancy as noted below:

The person signing a waiver on behalf of a company should always include on the signature line, information noting in what capacity they are signing (i.e. President, Secretary, Agent, Personal Representative, etc.). Your 2015 waiver document is missing this vital information. If an agent has Power of Attorney to sign, they should identify themself as signing on behalf of an owner or company and should always include a copy of the power of attorney document.

According to our records, the AMC serial number you listed on the waiver and the affidavit of annual assessment work forms, for the GOLDEN ARROWHEAD 1 mining claim, does not match the claim name. The correct AMC serial number for the GOLDEN ARROWHEAD 1 mining claim is AMC412320, please correct your documentation.

In order to correct the defect in the waiver, per 43 CFR 3835.93, you must provide this office with the requested information within 60 days of your receipt of this notice. If you are unable to provide this information, you have the option of paying the annual maintenance fee of \$155 per claim (\$155 per 20 acres for placer claims larger than 20 acres). If we do not receive the requested corrections within the 60 day time frame, the claim(s) will be declared forfeited and closed.

Please include your AMC serial number on all correspondence. If additional information is required, please contact Pauline Brown, at 602-417-9360.

Sincerely,

Rebecca Heick

Rebecca Heick Acting Deputy State Director Lands and Minerals Division

Enclosure Copy of waiver

and the second sec	
SENDER: COMPLETE THIS SECTION	COMPLETE THIS SECTION ON DELIVERY
<ul> <li>Complete items 1, 2, and 3. Also complete item 4 if Restricted Delivery is desired.</li> <li>Print your name and address on the reverse so that we can return the card to you.</li> <li>Attach this card to the back of the malipiece, or on the front if space permits.</li> </ul>	A. Signature
1. Article Addressed to: THREE METAL MINING CO, MICHAEL R. SMITH 5348 E. DECATUR ST. MESA AZ 85205-6504 9310/PB/AMC412320/412566/414062/ 416185/420271/421120	D. is delivery address different from item 1?       Yes         If YES, enter delivery address below:       No         Z014 NOV 10 P 3: 13       No         PHOENIX, ARIZOMA         3. Service Type         Procentified Mail*       Priority Mail Express**         Registered       Return Receipt for Merchandise         Insured Mail       Collect on Delivery         4. Restricted Delivery? (Extra Fee)       Yes
2. Article Number 7014 0150	0000 5453 3406
(Transfer from service label,	
UNITED STATES POSTAL SERVICE	
	First-Class Mail Postage & Fees Paid USPS
07 NOV 14	Postage & Fees Paid
07 NOV '14 FM 11 1 • Sender: Please print your nam	Postage & Fees Paid USPS Permit No. G-10
07 NOV '14 <u>PM 111</u> • Sender: Please print your nam U.S. DEPARTMEN BUREAU OF LAND ARIZONA STATE (	Postage & Fees Paid USPS Permit No. G-10 me, address, and ZIP+4® in this box® IN OF THE INTERIOR D MANAGEMENT OFFICE ITRAL AVENUE, SUITE 800



BUREAU OF LAND MANAGEMENT Arizona State Office One North Central Avenue, Suite 800 Phoenix, Arizona 85004-4427 www.blm.gov/az/



NOV 0 4 2014

In Reply Refer To: 3800 (9310) PB AMC412320, AMC412566, AMC414062, AMC416185, AMC420271, AMC421120

CERTIFIED MAIL - RETURN RECEIPT REQUESTED 7014 0150 0000 5453 3413

NOTICE

THOMAS K. BAKER 2724 W. WARNER RD. CHANDLER, AZ 85224-1649

GOLDEN ARROWHEAD 1, BIG STRIKE, GOLDEN ARROWHEAD 2, THREE METAL MONSTER, THREE METAL MONSTER2, THREE METAL MONSTER3, THREE METAL MONSTER4, GOLDEN ARROWHEAD 3, TROY #1, GOLDEN ARROWHEAD #4 AMC412320, AMC412566, AMC412567, AMC412568, AMC414062, AMC414063, AMC414064, AMC416187, AMC420271, AMC421120

Maintenance Fee Waiver Held for Rejection

This office received the Maintenance Fee Waiver Certification (waiver) for the above listed mining claim(s). The waiver is not properly completed and does not meet the annual filing requirements.

In accordance with 43 Code of Federal Regulations (CFR) 3835.10, the name, address, and original signatures of all owners of the mining claim must be included on the waiver form. Please correct the discrepancy as noted below:

The person signing a waiver on behalf of a company should always include on the signature line, information noting in what capacity they are signing (i.e. President, Secretary, Agent, Personal Representative, etc.). Your 2015 waiver document is missing this vital information. If an agent has Power of Attorney to sign, they should identify themself as signing on behalf of an owner or company and should always include a copy of the power of attorney document.

According to our records, the AMC serial number you listed on the waiver and the affidavit of annual assessment work forms, for the GOLDEN ARROWHEAD 1 mining claim, does not match the claim name. The correct AMC serial number for the GOLDEN ARROWHEAD 1 mining claim is AMC412320, please correct your documentation.

In order to correct the defect in the waiver, per 43 CFR 3835.93, you must provide this office with the requested information within 60 days of your receipt of this notice. If you are unable to provide this information, you have the option of paying the annual maintenance fee of \$155 per claim (\$155 per 20 acres for placer claims larger than 20 acres). If we do not receive the requested corrections within the 60 day time frame, the claim(s) will be declared forfeited and closed.

Please include your AMC serial number on all correspondence. If additional information is required, please contact Pauline Brown, at 602-417-9360.

Sincerely,


Rebecca Heick

Rebecca Heick Acting Deputy State Director Lands and Minerals Division

Enclosure Copy of waiver

SENDER: COMPLETE THIS SECTION	COMPLETE THIS SECTION ON DELIVERY		
<ul> <li>Complete items 1, 2, and 3. Also complete item 4 if Restricted Delivery is desired.</li> <li>Print your name and address on the reverse so that we can return the card to you.</li> <li>Attach this card to the back of the mailpiece, or on the front if space permits.</li> </ul>	A Signature A Signature A Agent Addressee B, Received by (Printed Name) C. Date of Delivery C. Date of Deliv		
1. Article Addressed to: THOMAS K. BAKER 2724 W. WARNER RD.			
CHANDIER AZ 85224-1649 9310/PB/AMC412320/412566/ 414062/416185/420271/421120	3. Service Type         Ø         Ø         Certified Mail <sup>®</sup> □ Registered         □ Return Receipt for Merchandise         □ Insured Mail         □ Collect on Delivery         4. Restricted Delivery? (Extra Fee)         □ Yes		
2. Article Number 7014 0150 (Transfer from service label)	0000 5453 3413		
PS Form 3811, July 2013 Domestic Re	turn Receipt		

and the second





BUREAU OF LAND MANAGEMENT Arizona State Office One North Central Avenue, Suite 800 Phoenix, Arizona 85004-4427 www.blm.gov/az/



In Reply Refer To: 3800 (9310) PB AMC412320, AMC412566, AMC414062, AMC416185, AMC420271, AMC421120

CERTIFIED MAIL - RETURN RECEIPT REQUESTED 7014 0150 0000 5453 3420

NOTICE

DOUGLAS L. DALMOLIN 87 JONES RANCH RD. GLOBE, AZ 85501-1488

GOLDEN ARROWHEAD 1, BIG STRIKE, GOLDEN ARROWHEAD 2, THREE METAL MONSTER, THREE METAL MONSTER2, THREE METAL MONSTER3, THREE METAL MONSTER4, GOLDEN ARROWHEAD 3, TROY #1, GOLDEN ARROWHEAD #4 AMC412320, AMC412566, AMC412567, AMC412568, AMC414062, AMC414063, AMC414064, AMC416187, AMC420271, AMC421120

Maintenance Fee Waiver Held for Rejection

This office received the Maintenance Fee Waiver Certification (waiver) for the above listed mining claim(s). The waiver is not properly completed and does not meet the annual filing requirements.

In accordance with 43 Code of Federal Regulations (CFR) 3835.10, the name, address, and original signatures of all owners of the mining claim must be included on the waiver form. Please correct the discrepancy as noted below:

The person signing a waiver on behalf of a company should always include on the signature line, information noting in what capacity they are signing (i.e. President, Secretary, Agent, Personal Representative, etc.). Your 2015 waiver document is missing this vital information. If an agent has Power of Attorney to sign, they should identify themself as signing on behalf of an owner or company and should always include a copy of the power of attorney document.

According to our records, the AMC serial number you listed on the waiver and the affidavit of annual assessment work forms, for the GOLDEN ARROWHEAD 1 mining claim, does not match the claim name. The correct AMC serial number for the GOLDEN ARROWHEAD 1 mining claim is AMC412320, please correct your documentation.

In order to correct the defect in the waiver, per 43 CFR 3835.93, you must provide this office with the requested information within 60 days of your receipt of this notice. If you are unable to provide this information, you have the option of paying the annual maintenance fee of \$155 per claim (\$155 per 20 acres for placer claims larger than 20 acres). If we do not receive the requested corrections within the 60 day time frame, the claim(s) will be declared forfeited and closed.

Please include your AMC serial number on all correspondence. If additional information is required, please contact Pauline Brown, at 602-417-9360.

Sincerely,

Rebecca Heick

Rebecca Heick Acting Deputy State Director Lands and Minerals Division

Enclosure Copy of waiver

Amc 420271 UNITED STATES DEPARTMENT OF THE INTERIOR Form 3830-2 **BUREAU OF LAND MANAGEMENT** (October 2013) FORM APPROVED OMB NO. 1004-0114 **MAINTENANCE FEE WAIVER CERTIFICATION** Expires: October 31, 2016 SEE INSTRUCTIONS ON PAGE 2 24 This small miner waiver is filed for the assessment year beginning on September 1, 2014 and ending on September 1, 2015 1.

- The undersigned and all related parties owned ten or fewer mining claims, mill, or tunnel sites located and maintained on Federal lands in the United States of America on September 1, 2014.
- 3. The undersigned have performed the assessment work required by law for each mining claim listed prior to filing this waiver and understand that by filing this form, the undersigned must file an affidavit of assessment work with the Bureau of Land Management (BLM) by the December 30th following the filing of this waiver.
- 4. The undersigned understand that if the assessment work obligation has not yet come due under 30 U.S.C. 28 (for those claims in their first assessment year only), a notice of intent to hold reciting this condition must be recorded by the December 30th following the filing of this waiver.
- The undersigned understand that mill and tunnel sites may also be listed on this waiver and be waived from payment of the maintenance fee, and that a notice of intent to hold for these sites is required to be filed with the BLM by the December 30th following the filing of this waiver.
- 6. The undersigned understand and acknowledge that pursuant to 43 U.S.C. 1212 and 18 U.S.C. 1001, the filing or recording of a false, fictitious, or fraudulent document with the BLM may result in a fine of up to \$250,000, a prison term not to exceed five years, or both.

7. The mining claims, mill or turnel sites for which this waiver from payment of the maintenance fees is requested are:

CLAIM OR SITE NAME	BLM RECORDATION SERI	LAL NUMBER
1. GOLDEN ARROWHEAD #1 247 - title of sign	hur 412230 412320	Morrey AMC
2. GOLDEN ARROWHEAD #2	L ( ) D D D D	
3. GOLDEN ARROWHEAD #3	416187	
4. GOLDEN ARROWHEAD #4	421120	
5. THREE METAL MONSTER #1	412568	TO DE C
6. THREE METAL MONSTER #2	414062	HO H
7. THREE METAL MONSTER #3	414063	AUG
8. THREE METAL MONSTER #4	414064	ST/ST/
9. BIG STRIKE	412566	ARTE
10. TROY #1 のど	420271	
The owner(s) (claimants) of the above mining claims and sites are:		FICE
MICHAEL R. SMITH	staultin	
(Owner's Name - Please Print)	(Owner's Signature)	
5348 E. DECATUR ST. MESA, A	AZ. AZ	85205
(Owner's Mailing Address)	(City) (State)	(Zip Code)
THREE METAL MINING COMPANY	touthow	
(Owner's Name - Please Print)	(Owner's Signature)	· · · · · · · · · · · · · · · · · · ·
5348 E. DECATUR ST. MESA	AZ	85205
(Owner's Mailing Address)	(City) (State)	(Zip Code)
THOMAS K. BAKER 72	omar & Bake	<u>~</u>
(Owner's Name - Please Print)	(Owner's Signature)	
2724 W. WARNER RD. CHAND	LER AZ	85224
(Owner's Mailing Address) 10-16-2014 DOUGLAS L. DALMOLIN Address Updated per por ATTACHED.	L Dalmole (State)	(Zip Code)
(Owner's Name - Please Print)	(Owner's Signature)	
87 ELTON JONES RANCH RD. welteress weter Det FLAN GLOBE	AZ	85501
(Owner's Mailing Address)	(City) E a E (State)	(Zip Code)
	SEP 15 2014	

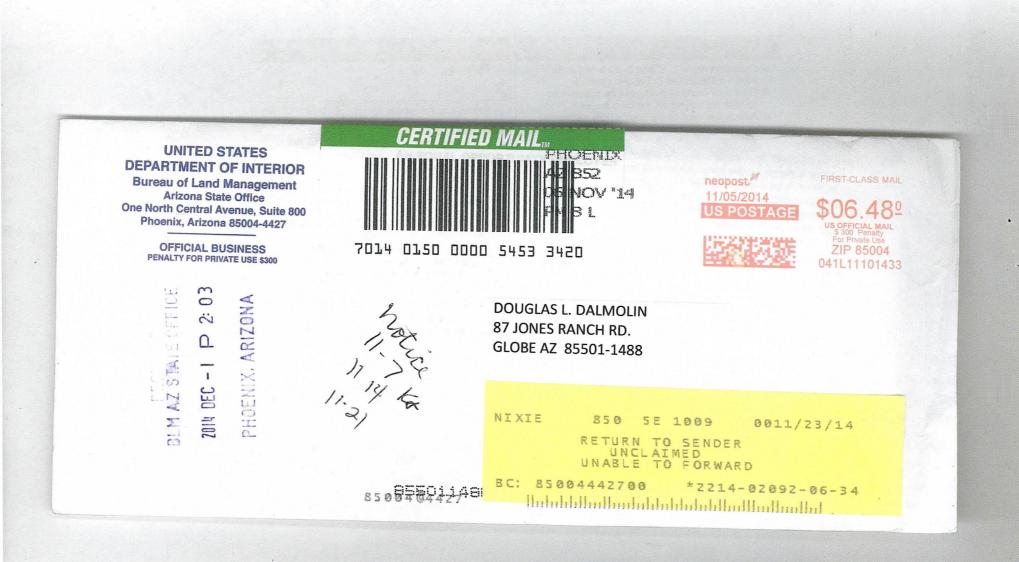
(Owner's Name - Please Print)			(Owner's Signature)	
(Owner Straine - Hease Hinty				'n
(Owner's Mailing Address)	a traditional and the second		in a strikter and a particular (source) a strikter (source) a strikter and source)	
				andra an ann an an an an an a' an Islanair an
(1,2,2,2,3) = (1,2,2,3) + (1,2,3)	e e construction de la second		and the second	
(Owner's Name - Please Print)		an a		elle 1208-63 (Coppers) - las
	an a	या विद्युवेधा हो प्राप्त स्थान के स्थित हा सालकि कि साथ किंद्र सालकहर कि	- Andreas in the construction of the second of the construction of the second of the s	en control de la control de la composition de la control de la control de la control de la control de la contro La control de la control de
(Owner's Mailing Address)	n - provinsko predstava se		(Sta	
(Owner a Maining Marchard		· · · · · · · · · · · · · · · · · · ·		
				·
(Owner's Name - Please Print)		· · · ·	(Owner's Signature)	
		ili je	(4) 网络拉拉拉拉 (4) 网络拉拉拉 (4) 网络拉拉 (4) 网络拉 (4) 内 (4) (4) 内 (4) (4) 内 (4) (4) (	
(Owner's Mailing Address)		(City)	(Sta	te) (Zip Code)
			success the second s	oz Eryanda, az kelet
(Owner's Name - Please Print)			(Owner's Signature)	an ann ann ann ann an ann ann an ann an
(Owner Straine "Traine Timb)	3 <sup>10</sup> - 1 <sup>10</sup>			ANDER AND A
···				
(Owner's Mailing Address)		(City)		te) (Zip Code)

18 U.S.C. 1001 and 43 U.S.C. 1212 make it a crime for any person knowingly and willfully to make to any department or agency of the United States any false, fictitious or fraudulent statements or representations as to any matter within its jurisdiction.

#### INSTRUCTIONS

- 1. This certification is made under the provisions of 43 U.S.C. § 1744 and 30 U.S.C. §28-28k and the regulations thereunder (43 CFR Part 3830).
- 2. The claimant(s) must fill in the dates in paragraph 1 for the beginning and ending of the assessment year for which this waiver is sought.
- 3. The claimant(s) must fill in the date in paragraph 2 for the beginning of the assessment year for which this waiver is sought.
- 4. All claim and site names and BLM serial numbers must be listed for the mining claims, mill sites, and tunnel sites for which the waiver is sought.
- 5. All owners of the mining claims, mill sites, and tunnel sites and their addresses must be given.
- 6. This waiver form must be signed by all the claimants or their designated agent, in original form. If an agent is designated, a notarized designation of agent, signed by all of the claimants with proper address given, must be submitted with this waiver.
- 7. This form must be filed no later than September 1st for the upcoming assessment year in the BLM State Office where the mining claims or sites are recorded, or the waiver cannot be granted by the BLM. (Example: To obtain a waiver for the assessment year 2012, which begins on September 1, 2011, you must qualify for and file for a waiver no later than September 1, 2011, in the proper BLM State Office.)
- 8. For all mining claims which require assessment work, you must record an affidavit of labor on or before the December 30th immediately following the filing of this waiver. For all other mining claims or sites waived, you must record a notice of intent to hold on or before the December 30th immediately following the filing of this waiver.
- 9. Mill and tunnel sites may also be listed on this waiver and be waived from payment of the maintenance fee. A notice of intent to hold for these sites is required to be filed by the December 30th following the filing of this waiver.

PHOENIX. AR FOR OFFICIAL HSIFIDINLY JOINTO BIATO ZA M



#### PLACE STICKER AT TOP OF EAVELOPE TO THE RIGHT OF THE RETURN ADDRESS, FOLD AT DOTTED LINE

<ul> <li>Complete items 1, 2, and 3. Also complete item 4 if Restricted Delivery is desired.</li> <li>Print your name and address on the reverse</li> </ul>	A. Signature X Qent Addressee
<ul> <li>so that we can return the card to you.</li> <li>Attach this card to the back of the mailpiece, or on the front if space permits.</li> </ul>	B. Received by (Printed Name) C. Date of Delivery
1. Article Addressed to:	D. Is delivery address different from item 1? ☐ Yes If YES, enter delivery address below: ☐ No
DOUGLAS L. DALMOLIN 87 JONES RANCH RD. GLOBE AZ 85501-1488 9310/PB/AMC412320/412566/ 414062/416185/420271/421120	3. Service Type         □ Certified Mail <sup>®</sup> □ Priority Mail Express <sup>™</sup> □ Registered       □ Return Receipt for Merchandise         □ Insured Mail       □ Collect on Delivery
	4. Restricted Delivery? (Extra Fee)
2. Article Number 70140150 (Transfer from service label)	0000 5453 3420

2.8



BUREAU OF LAND MANAGEMENT Arizona State Office One North Central Avenue, Suite 800 Phoenix, Arizona 85004-4427 www.blm.gov/az/



NOV 0 4 2014

In Reply Refer To: 3800 (9310) PB AMC412320, AMC412566, AMC414062, AMC416185, AMC420271, AMC421120

CERTIFIED MAIL - RETURN RECEIPT REQUESTED 7014 0150 0000 5453 3420

NOTICE

DOUGLAS L. DALMOLIN 87 JONES RANCH RD. GLOBE, AZ 85501-1488

GOLDEN ARROWHEAD 1, BIG STRIKE, GOLDEN ARROWHEAD 2, THREE METAL MONSTER, THREE METAL MONSTER2, THREE METAL MONSTER3, THREE METAL MONSTER4, GOLDEN ARROWHEAD 3, TROY #1, GOLDEN ARROWHEAD #4 AMC412320, AMC412566, AMC412567, AMC412568, AMC414062, AMC414063, AMC414064, AMC416187, AMC420271, AMC421120

Maintenance Fee Waiver Held for Rejection

This office received the Maintenance Fee Waiver Certification (waiver) for the above listed mining claim(s). The waiver is not properly completed and does not meet the annual filing requirements.

In accordance with 43 Code of Federal Regulations (CFR) 3835.10, the name, address, and original signatures of all owners of the mining claim must be included on the waiver form. Please correct the discrepancy as noted below:

The person signing a waiver on behalf of a company should always include on the signature line, information noting in what capacity they are signing (i.e. President, Secretary, Agent, Personal Representative, etc.). Your 2015 waiver document is missing this vital information. If an agent has Power of Attorney to sign, they should identify themself as signing on behalf of an owner or company and should always include a copy of the power of attorney document.

According to our records, the AMC serial number you listed on the waiver and the affidavit of annual assessment work forms, for the GOLDEN ARROWHEAD 1 mining claim, does not match the claim name. The correct AMC serial number for the GOLDEN ARROWHEAD 1 mining claim is AMC412320, please correct your documentation.

In order to correct the defect in the waiver, per 43 CFR 3835.93, you must provide this office with the requested information within 60 days of your receipt of this notice. If you are unable to provide this information, you have the option of paying the annual maintenance fee of \$155 per claim (\$155 per 20 acres for placer claims larger than 20 acres). If we do not receive the requested corrections within the 60 day time frame, the claim(s) will be declared forfeited and closed.

Please include your AMC serial number on all correspondence. If additional information is required, please contact Pauline Brown, at 602-417-9360.

Sincerely,

Robecca Heick

Rebecca Heick Acting Deputy State Director Lands and Minerals Division

Enclosure Copy of waiver



BUREAU OF LAND MANAGEMENT Arizona State Office One North Central Avenue, Suite 800 Phoenix, Arizona 85004-4427 www.blm.gov/az/



July 28, 2013

In Reply Refer To: 3809 (9310) RE AMC412320, AMC412566, AMC414062, AMC416185

#### CERTIFIED MAIL - RETURN RECEIPT REQUESTED No. 7012 3050 0001 1019 3920

NOTICE

THOMAS BAKER 2724 W. WARNER RD. CHANDLER, AZ. 85224-1649

This Notice Affects Those Claims Shown in the Block Below.

AMC412320, AMC412566 - AMC412568, AMC414062 - AMC414064, AMC416185 - AMC416187

GOLDEN ARROWHEAD 1, BIG STRIKE, GOLDEN ARROWHEAD 2, THREE METAL MONSTER, THREE METAL MONSTER 2 - THREE METAL MONSTER 4, BIG STRIKE 3, BIG STRIKE 2, GOLDEN ARROWHEAD 3

#### 2013 Maintenance Fees Due on Claims under a Waiver

A Maintenance Fee Waiver Certification (small miner waiver) was filed for the 2013 assessment year for the mining claims listed above. In accordance with 43 CFR 3835.1, to qualify for a small miner waiver you and all related parties must hold no more than a total of 10 mining claims or sites nationwide. Since the commencement of the 2013 assessment year, the owner(s) of these mining claims has acquired and now owns in excess of 10 mining claims nationwide, which means they no longer qualify for the small miner waiver.

Michael Smith owns a total of 12 mining claims. These include 10 of the claims listed above that were listed on the waiver originally filed August 29, 2012, corrected on November 19, 2012, and the new claims, AMC420271 and AMC421120, filed December 13, 2012, and February 7, 2013, respectively.

Therefore, in accordance with 43 CFR 3835.20, and *Randi Rovetto, Et Al.*, 177 IBLA 257, the waiver is immediately cancelled and the 2013 Maintenance Fees of \$140 per claim per 20 acres are due on the claims listed above. The Bureau of Land Management (BLM) must receive the maintenance fee for these mining claims on or before September 1, 2013. If we do not receive the fee, the claims will be forfeited and closed. At that same time (on or before September 1, 2013) the maintenance fees for the 2014 assessment year are also due.

When paying the fees please specify which assessment year is being paid so we can apply the fees accurately to the claims. Please also include an explanation as to why the fees for the assessment year that has already begun are being paid; e.g., the claim owner no longer qualified for a small miner waiver.

If additional information is required, please contact Rod Ebert, at 602-417-9397. Please include your AMC serial numbers on all correspondence.

Rebecca Heick

Rebecca Heick Group Administrator Lands and Minerals

		and the second
ENDER: COMPLETE THIS	SECTION	COMPLETE THIS SECTION ON DELIVERY
Complete items 1, 2, and 3. Also complete item 4 if Restricted Delivery is desired.     Print your name and address on the reverse so that we can return the card to you,     Attach this card to the back of the mailpiece, or on the front if space permits.     Article Addressed to:     THOMAS BAKER     2724 W. WARNER RD.     CHANDLER, AZ. 85224-1649		A. Signature X B. Beceived by (Printed Name) B. Received by (Printed Name) C. Date of Delivery C. Date of Deli
9310/RE/AMC412320, AMC41256 AMC416185	56, AMC414062,	3. Service Type         Certified Mall         Registered         Insured Mall         C.O.D.         4. Restricted Delivery? (Extra Fee)
Article Number (Transfer from service label)	7012 3050	

1. 1. 1. 1.

First-Class Mail Postage & Fees Paid USPS Permit No. G-10

UNITED STATES POSTAL SERVICE

• Sender: Please print your name, address, and ZIP+4 in this box of the Interior U.S. Deportment of the Interior Bureau Of Land Management Arizona State Office One North Central Avenue Phoenix, AZ 85004-4423



BUREAU OF LAND MANAGEMENT Arizona State Office One North Central Avenue, Suite 800 Phoenix, Arizona 85004-4427 www.blm.gov/az/



July 28, 2013

In Reply Refer To: 3809 (9310) RE AMC412320, AMC412566, AMC414062, AMC416185, AMC420271, AMC421120

### CERTIFIED MAIL - RETURN RECEIPT REQUESTED No. 7012 3050 0001 1019 3913

#### NOTICE

MICHAEL SMITH, THREE METALS MINING CO., & DOUGLAS L. DALMOLIN 2014 N. HUNT CIR #201 MESA, AZ. 85203-2062

4

This Notice Affects Those Claims Shown in the Block Below.

AMC412320, AMC412566 - AMC412568, AMC414062 - AMC414064, AMC416185 - AMC416187, AMC420271, AMC421120

GOLDEN ARROWHEAD 1, BIG STRIKE, GOLDEN ARROWHEAD 2, THREE METAL MONSTER, THREE METAL MONSTER 2 - THREE METAL MONSTER 4, BIG STRIKE 3, BIG STRIKE 2, GOLDEN ARROWHEAD 3, TROY #1, GOLDEN ARROWHEAD #4

#### 2013 Maintenance Fees Due on Claims under a Waiver

A Maintenance Fee Waiver Certification (small miner waiver) was filed for the 2013 assessment year for the mining claims listed above. In accordance with 43 CFR 3835.1, to qualify for a small miner waiver you and all related parties must hold no more than a total of 10 mining claims or sites nationwide. Since the commencement of the 2013 assessment year, the owner(s) of these mining claims has acquired and now owns in excess of 10 mining claims nationwide, which means they no longer qualify for the small miner waiver.

Michael Smith owns a total of 12 mining claims. These include 10 of the claims listed above that were listed on the waiver originally filed August 29, 2012, corrected on November 19, 2012, and the new claims, AMC420271 and AMC421120, filed December 13, 2012, and February 7, 2013, respectively.

Therefore, in accordance with 43 CFR 3835.20, and *Randi Rovetto, Et Al.*, 177 IBLA 257, the waiver is immediately cancelled and the 2013 Maintenance Fees of \$140 per claim per 20 acres are due on the claims listed above. The Bureau of Land Management (BLM) must receive the maintenance fee for these mining claims on or before September 1, 2013. If we do not receive the fee, the claims will be forfeited and closed. At that same time (on or before September 1, 2013) the maintenance fees for the 2014 assessment year are also due.

When paying the fees please specify which assessment year is being paid so we can apply the fees accurately to the claims. Please also include an explanation as to why the fees for the assessment year that has already begun are being paid; e.g., the claim owner no longer qualified for a small miner waiver.

If additional information is required, please contact Rod Ebert, at 602-417-9397. Please include your AMC serial numbers on all correspondence.

Rebecca Heick

Rebecca Heick Group Administrator Lands and Minerals



BUREAU OF LAND MANAGEMENT Arizona State Office One North Central Avenue, Suite 800 Phoenix, Arizona 85004-4427 www.blm.gov/az/



July 28, 2013

In Reply Refer To: 3809 (9310) RE AMC412320, AMC412566, AMC414062, AMC416185, AMC420271, AMC421120

#### CERTIFIED MAIL - RETURN RECEIPT REQUESTED No. 7012 3050 0001 1019 3913

#### NOTICE

MICHAEL SMITH, THREE METALS MINING CO., & DOUGLAS L. DALMOLIN 2014 N. HUNT CIR #201 MESA, AZ. 85203-2062

This Notice Affects Those Claims Shown in the Block Below.

AMC412320, AMC412566 - AMC412568, AMC414062 - AMC414064, AMC416185 - AMC416187, AMC420271, AMC421120

GOLDEN ARROWHEAD 1, BIG STRIKE, GOLDEN ARROWHEAD 2, THREE METAL MONSTER, THREE METAL MONSTER 2 - THREE METAL MONSTER 4, BIG STRIKE 3, BIG STRIKE 2, GOLDEN ARROWHEAD 3, TROY #1, GOLDEN ARROWHEAD #4

#### 2013 Maintenance Fees Due on Claims under a Waiver

A Maintenance Fee Waiver Certification (small miner waiver) was filed for the 2013 assessment year for the mining claims listed above. In accordance with 43 CFR 3835.1, to qualify for a small miner waiver you and all related parties must hold no more than a total of 10 mining claims or sites nationwide. Since the commencement of the 2013 assessment year, the owner(s) of these mining claims has acquired and now owns in excess of 10 mining claims nationwide, which means they no longer qualify for the small miner waiver.

Michael Smith owns a total of 12 mining claims. These include 10 of the claims listed above that were listed on the waiver originally filed August 29, 2012, corrected on November 19, 2012, and the new claims, AMC420271 and AMC421120, filed December 13, 2012, and February 7, 2013, respectively.

Therefore, in accordance with 43 CFR 3835.20, and *Randi Rovetto, Et Al.*, 177 IBLA 257, the waiver is immediately cancelled and the 2013 Maintenance Fees of \$140 per claim per 20 acres are due on the claims listed above. The Bureau of Land Management (BLM) must receive the maintenance fee for these mining claims on or before September 1, 2013. If we do not receive the fee, the claims will be forfeited and closed. At that same time (on or before September 1, 2013) the maintenance fees for the 2014 assessment year are also due.

When paying the fees please specify which assessment year is being paid so we can apply the fees accurately to the claims. Please also include an explanation as to why the fees for the assessment year that has already begun are being paid; e.g., the claim owner no longer qualified for a small miner waiver.

If additional information is required, please contact Rod Ebert, at 602-417-9397. Please include your AMC serial numbers on all correspondence.

Rebecca Heick

Rebecca Heick Group Administrator Lands and Minerals

	40j000	Return Re	Domestic	PS Form 3811, February 2004
E	TOT 1000	0506	2107	2. Article Number (Transfer from service label)
(Extra Fee)	Restricted Delivery?	4.1		
Express Mail Return Receipt for Merchandise	Registered		'Z90¢T†	9310/RE/AMC412320, AMC412566, AMC 9310/RE/AMC412320, AMC421250
		-		MESA, AZ. 85203-2062
				2014 N. HUNT CIR #201
			NI	CO., & DOUGLAS L. DALMOL
			the second se	
			DNINIM STAT	MICHAEL SMITH, THREE ME
ifferent from item 1? □ Yes y address below: □ No	Is delivery address d If YES, enter deliver	.a	TALS MINING	1. Article Addressed to: MICHAEL SMITH, THREE ME
ifferent from item 1?	Received by ( Printe Is delivery address d	<u>в</u> Х	desired. the reverse to you.	<ul> <li>Print A IT Hestificted Delivery is the front if a safe safe safe safe safe safe safe s</li></ul>
ifferent from item 1?	Signature Received by ( Printe Is delivery address d	.A X .8 	so complete desired. In the reverse to you.	<ul> <li>Philit your name and address of so that we can return the card of or on the front if space permits</li> <li>Article Addressed to:</li> </ul>

# CERTIFIED MAIL.

## 





# TATES

Avenue, Suite 800

na 85004-4427

AL BUSINESS

**OR PRIVATE USE \$300** 

**OF INTERIOR** Management te Office

12.24

MICHAEL SMITH, THREE METALS MINING ENIX, ARE ONA CO., & DOUGLAS L. DALMOLIN 2014 N. HUNT CIR #201 MESA, AZ. 85203-2062

850

9310/RE/AMC412320, AMC412566, AMC414062, AMC416185, AMC420271, AMC421120

NIXIE

8408/07/13

\*2414-04544-30-37

80 1009

RETURN TO SENDER ATTEMPTED - NOT KNOWN UNABLE TO FORWARD

BC: 85004442700

9526526626184

# NOTICE!!

# These documents have been scanned!

# Do not place un-scanned documents beneath this notice!

## Do not remove this notice from this file!

GPO Jacket No. 560-102 Print Order 61549 Rise Business Services, LLC Job=AZ15 9/24/2019

Box Number= AZ15282

## 

## Claim Begin-End: AMC416185-AMC416187

3 Transfers



AZ15282-1 AMC416185-AMC457014

## 414062 **RELINQUISHMENT OF ALL RIGHTS TO ARIZONA** MINING CLAIM (S).

LOPY: TILEO W/BLM Phx Office 7/29 STAMPED STAMPED 8:50

I Thomas K Baker on this 20 day of JULY do hereby forfeit all my rights of involvement, or to profit in any way from the Arizona

mining claims listed below.

CLAIM(S) NAME(S) and BLM SERIAL NUMBERS:

	GOLDEN ARROWHEAD #1 GOLDEN ARROWHEAD #2 GOLDEN ARROWHEAD #3 THREE METAL MONSTER #1 THREE METAL MONSTER #2 THREE METAL MONSTER #3 THREE METAL MONSTER #4	AMC 412320 AMC 412567 AMC 416187 AMC 412568 AMC 414062 AMC 414063 AMC 414064	HOENIX, ARIZONA	016 AUG - 4 A 9: 09	M AZ STATE OFFICE
--	---	--	-----------------	---------------------	-------------------


I Thomat Bal	do hereby agree to the relinquishment of all
SIGN NAME	
rights to the Arizona Mining Claim	a listed above

its to the Arizona Mining Claims listed above.

State of Arizona

County of Maricopa This instrument was acknowledged before me on this 20 day of July 2016 By <u>Ryan Rocke</u> <u>Branch Manager</u> Notary Public Title (and rank:)

My Commission Expires 9/15/2017And ent



8:58 AM

2

~

412320 416185

412566

PROCESSED RElinquishments on 17 sun 11. Duplicate lo 4 aug. 16



3

1.

# RELINQUISHMENT OF ALL RIGHTS TO ARIZONA MINING CLAIM (S).

I Thomas K Baker on this 20 day of JUly do

hereby forfeit all my rights of involvement, or to profit in any way from the Arizona mining claims listed below.

CLAIM(S) NAME(S) and BLM SERIAL NUMBERS:

GOLDEN ARROWHEAD #1 GOLDEN ARROWHEAD #2 GOLDEN ARROWHEAD #3 THREE METAL MONSTER #1 THREE METAL MONSTER #2 THREE METAL MONSTER #3	AMC 412320 AMC 412567 AMC 416187 AMC 412568 AMC 414062 AMC 414063 AMC 414064	HOENIX, ARIZONA	116 JUL 29 A 8:58	M AZ STATE OFFICE
THREE METAL MONSTER #4	AMC 414064		60	rn.

do hereby agree to the relinquishment of all

rights to the Arizona Mining Claims listed above.

State of Arizona County of Maricopa .ss This instrument was acknowledged before me on this 20 day of July 2016 By Ryan Roche Branch Manager Notary Public Title (and rank:) My Commission Expires 9/15/2017 RYAN ROCHE Notary Public - Arizona Maricopa County My Comm. Expires Sep 15, 2017

RElinguishments previously processed on 6/17/16. Duplicate 15 29 MILIG

# RELINQUISHMENT OF ALL RIGHTS TO ARIZONA MINING CLAIM (S).

I Thomas K Bake on this 14 day of JUNG do

hereby forfeit all my rights of involvement, or to profit in any way from the Arizona mining claims listed below.

CLAIM(S) NAME(S) and BLM SERIAL NUMBERS:

GOLDEN ARROWHEAD #1	AMC 412320
<b>GOLDEN ARROWHEAD #2</b>	AMC 412567
GOLDEN ARROWHEAD #3	
THREE METAL MONSTER #1	AMC 416187
THREE METAL MONSTER #1 THREE METAL MONSTER #2	AMC 412568
	AMC 414062
THREE METAL MONSTER #3	AMC 414063
THREE METAL MONSTER #4	AMC 414064


I <u>Thomal</u> <u>(CBalla</u> do hereby agree to the relinquishment of all sights to the Arizona Mining Chained in the last

rights to the Arizona Mining Claims listed above.

State of Arizona	County of MAYICOPA	.ss
This instrument was acknowledg	ted before me on this $14^{\text{th}}$ day of <u>Sune</u>	2016
By Br A	2 Notary	/
Notary Public	Title (and rank:)	

My Commission Expires Dec 7, 2018

PHOENIX, ARIZONA SOLA JUN IT P 1:28 BEW VS STATE DEFICE





HIY ANIY, PLEASE LET ME KNOW IF ANY PROBLEMS with PAPERWORK. THANK YOU, Smitty

.

· · ·

·

•

8186425448

BLM AZ STATE OFFICE HOENIX, ARIZONA

. . .

•

PHOENDX AZ BZ

15 J.M 2016 PM81



BLM AZ STAT CUFLOE 2016 JUN 17 P 1: 28 PHJENIX, ARIZONA

1 North CENTRAL AVE. #800 PhOENIX, A2. 85004 Att: AMY THROWER

85004-442700

BLM

SMITTY - THREE METAL MINING CO. 5348 E. DECATUR ST. MESA, AZ 85205

the state of the s

# UNITED STATES

1

MERUP

×

χ

				412130
		DEPARTMENT	O STATES OF THE INTERIOR ND MANAGEMENT	416185
	I (We) Thores Thomas John Hereby relinquish and a claim(s): Thom	METAL MI		ng described mining iChAEIR. Smith
	Names of Claim(s)	Description of land (approximate legal description of lode claim(s) $M_{1} \sqrt{2} \alpha A L M T$ .	Dates of Original, Supplemental, and Amended Locations $A \mathcal{M} \mathcal{C}$ 416186	Volume and Page where recorded:, County of <u>PINAL</u> State A2
V	Big STRIKEZ Big STRIKES	Mining DiST, 201 11 11	AMC 416185	Pingl County, AZ Pingl Cainty, AZ
	Date: AUGUST 30, 201 State of: AP120NA	3		G 30 P I2:
	County of: MARicold		) ss. )	> 3 8
5 0	On this <u>3074</u> efore me, <u>MATTHEW F.</u> MITH AND THOMAS <u>F.</u> ath of <u>AFFICMATTON</u> astrument, and acknowled	Bhown a	notary public, personall , known to me (or	y appeared MrHAEL R.
	ly commission expires: M	(Notar Count	Ty Public in and for the S y of MALICOLA	State of <u>ARIZONA</u> ,
	EN		MATTHEW R BRO Notary Public - Ari Maricopa Count My Comm. Expires May	zona ty

MAINTENANCE FEE PAYMENT	r			
Claimant Name: <u>MichArlR. Smith</u>		ី	Bandara I	anna ga anna No No No No No No No No No No
Address: 5348 E. DECATUR ST		Marine and Andrews	67	0-4.5%P 0-1175
City: <u>ME.s.4</u> State: <u>AZ</u> Zip: <u>8520</u> 5	BLM Date	<u>~</u>	30	
Telephone: 8181642-5448	Stamp	Aq.	σ	
E-mail address: Smitty, there ne TAI MINING CORDONA. L		Zœla	<u>i</u>	-11)
Signature: Michum Alina	•	]>	£	Ř
Check here if this is a change of address.				

CEXP		LINE NO.	AMC NUMBER	CLAIM/SITE NAME	COUNTY RECORDER DATA (If available) TWP RNG SEC	;]
X	$\checkmark$	1	412320	Golden Arnowhead	# 2011-104.096 25 11E 33	,
Х		2	412567	11 11	22011-106936 2511E 33-	28
Х	V	3	416187	11 11 -	3 2012-058275 25 1/E 33	7
		4	APA 2	OPADOG	000000000	5
¥	$\checkmark$	5	412568	THREE METAL MONSTER	2011-100060 25 11E 34	/
×		,6 <sup>,</sup>	414062	11 11 2	2012-015886325 11E 34	7
Х	$\checkmark$	7	-114063	<u>11 11 3</u>	2012-015863 25 11E 34	7
	1	8	414064	11 11 4	2012-01586425 11E 34-	
	$\checkmark$	9	412566	Big STRIKE	2011-10005825 11E 27	
	Ĺ	10				
	List additional claims on Form MCF114. No. of Claims: $\frac{8}{140} = \frac{120}{20}$					
Bureau of Land Management Arizona State Office www.blm.gov/az/		nent	Check No: <u>308 + CC</u> Init. <u>26</u> Receipt No.: <u>2870538</u> For BLM Use Only			

This form is available from the Arizona Department of Mines and Mineral Resources and may be reproduced.

Form: MCF112 Revised July 2009



United States Department of the Interior

BUREAU OF LAND MANAGEMENT Arizona State Office One North Central Avenue, Suite 800 Phoenix, Arizona 85004-4427 www.blm.gov/az/

July 28, 2013

In Reply Refer To: 3809 (9310) RE AMC412320, AMC412566, AMC414062, AMC416185

## CERTIFIED MAIL - RETURN RECEIPT REQUESTED No. 7012 3050 0001 1019 3920

NOTICE

THOMAS BAKER 2724 W. WARNER RD. CHANDLER, AZ. 85224-1649 This Notice Affects Those Claims Shown in the Block Below.

AMC412320, AMC412566 - AMC412568, AMC414062 - AMC414064, AMC416185 - AMC416187

GOLDEN ARROWHEAD 1, BIG STRIKE, GOLDEN ARROWHEAD 2, THREE METAL MONSTER, THREE METAL MONSTER 2 - THREE METAL MONSTER 4, BIG STRIKE 3, BIG STRIKE 2, GOLDEN ARROWHEAD 3

### 2013 Maintenance Fees Due on Claims under a Waiver

A Maintenance Fee Waiver Certification (small miner waiver) was filed for the 2013 assessment year for the mining claims listed above. In accordance with 43 CFR 3835.1, to qualify for a small miner waiver you and all related parties must hold no more than a total of 10 mining claims or sites nationwide. Since the commencement of the 2013 assessment year, the owner(s) of these mining claims has acquired and now owns in excess of 10 mining claims nationwide, which means they no longer qualify for the small miner waiver.

Michael Smith owns a total of 12 mining claims. These include 10 of the claims listed above that were listed on the waiver originally filed August 29, 2012, corrected on November 19, 2012, and the new claims, AMC420271 and AMC421120, filed December 13, 2012, and February 7, 2013, respectively.

Eth IZI CI DE SAY EIOZ

Therefore, in accordance with 43 CFR 3835.20, and *Randi Rovetto*, *Et Al.*, 177 IBLA 257, the waiver is immediately cancelled and the 2013 Maintenance Fees of \$140 per claim per 20 acres are due on the claims listed above. The Bureau of Land Management (BLM) must receive the maintenance fee for these mining claims on or before September 1, 2013. If we do not receive the fee, the claims will be forfeited and closed. At that same time (on or before September 1, 2013) the maintenance fees for the 2014 assessment year are also due.

When paying the fees please specify which assessment year is being paid so we can apply the fees accurately to the claims. Please also include an explanation as to why the fees for the assessment year that has already begun are being paid; e.g., the claim owner no longer qualified for a small miner waiver.

If additional information is required, please contact Rod Ebert, at 602-417-9397. Please include your AMC serial numbers on all correspondence.

Rebecca Heick Rebecca Heick Group Administrator Lands and Minerals KTONY Smith

PHOZIAA XINBOH9

En :21 d OE 901 E102

BUM AZ SIVIE OLIADE VECEIAED 2

United States Department of the Interior Bureau of Land Management LANDS/RECREATION & PLANNING ONE N CENTRAL AVE PHOENIX, AZ 85004 -2203 Phone: 602-417-9200

Receipt

No:

2870538

Transaction #: 2956513 Date of Transaction: 08/30/2013

..........

CUSTOMER:

MICHAEL SMITH 5348 E DECATUR ST MESA,AZ 85205-6504 US

LINE #	QTY	DESCRIPTION	REMARKS	UNIT PRICE	TOTAL	
1	1.00	LOCATABLE MINERALS / MINING CLAIMS- NOT NEW-UNADJUD,ONE AUTH NO. ONLY / MINING CLAIM MONEY RECEIVED <b>CASES:</b> AMC412320/\$1120.00	2613 EX 2014 MAINT (8)	- n/a -	1120.00	
	TOTAL: \$1,120.00					

		PAYMENT INFORMATION	N	
NOTE: It	ems will appear on a	credit card statement as "Bureau of L	and Mgmt CO".	
1	AMOUNT:	525.00	POSTMARKED:	N/A
	TYPE:	CREDIT CARD	RECEIVED:	08/30/2013
		SMITH, MICHAEL R 5348 E DECATUR ST MESA AZ 85205		
		XXXXXXXXXXX4699	AUTH CODE:	034215
	NAME ON CARD:	MICHAEL R SMITH		
	EXPIRES:	11/2015		
	SIGNATURE:			
2	AMOUNT:	595.00	POSTMARKED:	N/A
	TYPE:	CHECK	RECEIVED:	08/30/2013
	CHECK NO:	308		
		BAKER, THOMAS 2724 W WARNER RD CHANDLER AZ 85224		

8/30/2013

1

# NOTICE!!

# These documents have been scanned!

Do not place un-scanned documents beneath this notice!

Do not remove this notice from this file!

GPO Jacket No. 560-102 Print Order 61549 Rise Business Services, LLC Job=AZ15 9/24/2019

Box Number= AZ15282

Claim Begin-End: AMC416185-AMC416187

**4 Annual Filings** 



AZ15282-1 AMC416185-AMC457014

Form 3830-2	,
January 2017)	

## UNITED STATES DEPARTMENT OF THE INTERIOR BUREAU OF LAND MANAGEMENT

MAINTENANCE FEE WAIVER CERTIFICATION

412566 416/85 421120 FORM APPROVED 0MB NO. 1004-0114 41906 Expires: January 31, 2020

SEE INSTRUCTIONS ON PAGE 2

- 1. This small miner waiver is filed for the assessment year beginning on September 1, 2019 and ending on September 1, 2020
- 2. The undersigned and all related parties owned ten or fewer mining claims, mill, or tunnel sites located and maintained on Federal lands in the United States of America on September 1, 2020 .
- 3. The undersigned have performed the assessment work required by law for each mining claim listed prior to filing this waiver and understand that by filing this form, the undersigned must file an affidavit of assessment work with the Bureau of Land Management (BLM) by the December 30th following the filing of this waiver.
- 4. The undersigned understand that if the assessment work obligation has not yet come due under 30 U.S.C. 28 (for those claims in their first assessment year only), a notice of intent to hold reciting this condition must be recorded by the December 30th following the filing of this waiver.
- 5. The undersigned understand that mill and tunnel sites may also be listed on this waiver and be waived from payment of the maintenance fee, and that a notice of intent to hold for these sites is required to be filed with the BLM by the December 30th following the filing of this waiver.
- 6. The understand and acknowledge that pursuant to 43 U.S.C. 1212 and 18 U.S.C. 1001, the filing or recording of a false, fictitious, or fraudulent
- document with the BLM may result in a fine of up to \$250,000, a prison term not to exceed five years, or both. 7. The mining claims, mill or tunnel sites for which this waiver from payment of the maintenance fees is requested are:

CLAIM OR SITE NAME	BLM RECORDATION SERIAL NUMBER
1. GOLDEN ARROWHEAD # 2	412567 0
2. GOLDEN ARROWHEAD # 3	416187 @
3. GOLDEN ARROWHEAD # 4	421120 #
4. THREE METAL MONSTER	412568 •
5. THREE METAL MONSTER # 2	414062 .
6. THREE METAL MONSTER # 3	414063 .
7. THREE METAL MONSTER # 4	414064 -
8. IRISHMAN # 5	454393
9.	
10.	

**MESA** 

MESA

(City)

(City)

(City)

The owner(s) (claimants) of the above mining claims and sites are:

	THREE	METAL	MINING	COMPANY
--	-------	-------	--------	---------

(Owner's Name - Please Print)

5348 E. DECATUR ST.

(Owner's Mailing Address)

MICHAEL R. SMITH

(Owner's Name - Please Print)

5348 E. DECATUR ST.

(Owner's Mailing Address)

(Owner's Name - Please Print)

(Owner's Mailing Address)

(Owner's Name - Please Print)

(Owner's Signature)

(Owner's Signature)

(Owner's Signature)

(Owner's Signature)

85205

85205

(Zip Code)

(Zip Code)

(Zip Code)

AZ

(State)

AZ

(State)

ā

(State)

(Owner's Mailing Address) (Zip Code) (City) (State) (Continued on page 2) 2015

			•
(Owner's Name - Please Print)	(Own	er's Signature)	
(Owner's Mailing Address)	(City)	(State)	(Zip Code)
(Owner's Name - Please Print)	(Own	er's Signature)	
(Owner's Mailing Address)	(City)	(State)	(Zip Code)
(Owner's Name - Please Print)	(Own	er's Signature)	
(Owner's Mailing Address)	(City)	(State)	(Zip Code)
(Owner's Name - Please Print)	(Own	er's Signature)	
(Owner's Mailing Address)	(City)	(State)	(Zip Code)

18 U.S.C. 1001 and 43 U.S.C. 1212 make it a crime for any person knowingly and willfully to make to any department or agency of the United States any false, fictitious or fraudulent statements or representations as to any matter within its jurisdiction.

### INSTRUCTIONS

- 1. This certification is made under the provisions of 43 U.S.C. § 1744 and 30 U.S.C. §28-28k and the regulations thereunder (43 CFR Part 3830).
- 2. The claimant(s) must fill in the dates in paragraph 1 for the beginning and ending of the assessment year for which this waiver is sought.
- 3. The claimant(s) must fill in the date in paragraph 2 for the beginning of the assessment year for which this waiver is sought.
- 4. All claim and site names and BLM serial numbers must be listed for the mining claims, mill sites, and tunnel sites for which the waiver is sought.
- 5. All owners of the mining claims, mill sites, and tunnel sites and their addresses must be given.
- 6. This waiver form must be signed by all the claimants or their designated agent, in original form. If an agent is designated, a notarized designation of agent, signed by all of the claimants with proper address given, must be submitted with this waiver.
- 7. This form must be filed no later than September 1st for the upcoming assessment year in the BLM State Office where the mining claims or sites are recorded, or the waiver cannot be granted by the BLM. (Example: To obtain a waiver for the assessment year 2012, which begins on September 1, 2011, you must qualify for and file for a waiver no later than September 1, 2011, in the proper BLM State Office.)
- 8. For all mining claims which require assessment work, you must record an affidavit of labor on or before the December 30th immediately following the filing of this waiver. For all other mining claims or sites waived, you must record a notice of intent to hold on or before the December 30th immediately following the filing of this waiver.
- 9. Mill and tunnel sites may also be listed on this waiver and be waived from payment of the maintenance fee. A notice of intent to hold for these sites is required to be filed by the December 30th following the filing of this waiver.

SHOENIX' VUISUNS E th :01 \ P - 3UA 8105 BECEIVED

FOR OFFICIAL USE ONLY

1				4	1232
	UNITED STATES DEPARTMENT OF THE INTERIO	OR The	DIDER	. 4	1256
Form 3830-2 (January 2017)	BUREAU OF LAND MANAGEME		91 70	FORM APPRO	
	MAINTENANCE FEE WAIVER CERTI			OMB NO. 1004	-0114
	SEE INSTRUCTIONS ON PAG	F 2		Expires: January	31, 2020
	iver is filed for the assessment year beginning on Sept			14062	11610
<ol> <li>The undersigned and of America on Septe</li> <li>The undersigned have the undersigned musical the undersigned undersigned</li></ol>	all related parties owned ten or fewer mining claims .	, mill, or tunnel sites locat each mining claim listed of Land Management (BI yet come due under 30 U ecember 30th following th n this waiver and be waive ecember 30th following th 212 and 18 U.S.C. 1001, rm not to exceed five year	ted and maintained on Fe prior to filing this waiver (M) by the December 30 U.S.C. 28 (for those claim he filing of this waiver. ed from payment of the r e filing of this waiver. the filing or recording o rs, or both.	ederal lands in the Un r and understand that th following the filir as in their first assess maintenance fee, and	by filing this ng of this waiv ment year onl
	CLAIM OR SITE NAME			DATION SERIAL	NUMBER
GOLDEN ARR		J	412320		
GOLDEN ARR		v	412567		
3. GOLDEN ARR			416187	- 143	0
4. GOLDEN ARR			421120	PHO	5
5. THREE META			412568	AUG	>
	L MONSTER #2		414062	× ·	20
7. THREE META	L MONSTER #3		414063		N
8. THREE META	L MONSTER #4		414064	ARIZON	
9.					
10.					1
ick	s) of the above mining claims and sites are:	nt	alle	~	
•	(Owner's Name - Please Print)	- 1/200	(Owner's	Signature)	
5348 E. DECATU	IR	MESAL		AZ	85205
	(Owner's Mailing Address)		(City)	(State)	(Zip Code)
MICHAEL R. SMI	тц	-A-	Al.		
MICHAEL R. SMI	V ~ 1	W/re	terta	Signature)	
5348 E. DECATU	(Owner's Name - Please Print)	MESA	(Owner's	AZ	85205
	(Owner's Mailing Address)		(City)	(State)	(Zip Code
MICHAEL R. SM		<u>_</u>	n A//	~	
	(Owner's Name - Please Print)	- Mic	(Owner's	Signature)	
5348 E. DECATU		MESA	(o mer s	AZ	85205
	(Owner's Mailing Address)		(City)	(State)	(Zip Code
	(Owner's Name - Please Print)	Acyss Aczyn	- Fanit Read S(Swner's	Signature) Jong /	Auth ?
			1111.1300.1111	and a second	
	(Owner's Mailing Address)	And I have found 194	(City) - PERAMY D.	(State)	(Zip Code

Mining Claims - Customer Informenon Report

Date and Time Run: 9/28/2018 3:33:59 PM

Page 1 of @{numberOfPages}

DEPARTMENT OF THE INTERIOR BUREAU OF LAND MANAGEMENT

**Mining Claims** 

## **CUSTOMER INFORMATION**

Admin State: AZ Geo State: AZ SMITH Mi		Int Rel: CLAII	MANT CU	istomer ID:	2323786	
5348 E DE MESA AZ 8	5205-6504			•		
Serial Lead Serial Number Number	Claim Name		se Last A pe Yr	Location Date	Meridian Township Range Section	Subdiv
AMC412320 AMC412320	GOLDEN ARROWHEAD 1	PINAL A LO	DE 2018	09/02/2011	14 0020S 0110E 033	NW
AMC412567 AMC412566	golden Arrowhead 2	PINAL A LO	DE 2019	10/01/2011	14 0020S 0110E 028 14 0020S 0110E 033	SW NW
AMC412568 AMC412566	THREE METAL MONSTER	PINAL A LO	DE 2019	10/01/2011	14 0020S 0110E 034	NW,SW
AMC414062 AMC414062	THREE METAL MONSTER2	PINAL A LO	DE 2019	01/01/2012	14 0020S 0110E 034	NE,NW,SW
AMC414063 AMC414062	THREE METAL MONSTER3	PINAL A LO	DE 2019	01/01/2012	14 0020S 0110E 034	SW
AMC414064 AMC414062	THREE METAL MONSTER4	PINAL A LO	DE 2019	01/01/2012	14 0020S 0110E 033 14 0020S 0110E 034	SE NW,SW
AMC416187 AMC416185	golden Arrowhead 3	PINAL A LO	DE 2019	04/04/2012	14 0020S 0110E 033	NW
AMC420271 AMC420271	TROY #1	PINAL A LO	DDE 2019	12/13/2012	14 0020S 0110E 033 14 0020S 0110E 034	SE NW,SW
AMC421120 AMC421120	Golden Arrowhead #4	PINAL A LO	DDE 2019	12/01/2012	14 0020S 0110E 033	NW

#### NO WARRANTY IS MADE BY BLM FOR USE OF THE DATA FOR PURPOSES NOT INTENDED BY BLM

## Mining Claims - Customer Informon Report

**Date and Time Run:** 9/28/2018 3:35:01 PM

Page 1 of @{numberOfPages}

#### DEPARTMENT OF THE INTERIOR BUREAU OF LAND MANAGEMENT

**Mining Claims** 

## **CUSTOMER INFORMATION**

Admin State: AZ Geo State: AZ

#### THREE METAL MINING CO 5348 E DECATUR ST MESA AZ 85205-6504

Int Rel: CLAIMANT

Customer ID: 2331032

Serial Number	Lead Serial Number	Claim Name	County	D	Case Type	Last A Yr	Location Date	Meridian Township Range Section	Subdiv
AMC412320	AMC412320	golden Arrowhead 1	PINAL	A	LODE	2018	09/02/2011	14 0020S 0110E 033	NW
AMC412567	AMC412566	GOLDEN ARROWHEAD 2	PINAL	A	LODE	2019	10/01/2011	14 0020S 0110E 028 14 0020S 0110E 033	SW NW
AMC412568	AMC412566	THREE METAL MONSTER	PINAL	A	LODE	2019	10/01/2011	14 0020S 0110E 034	NW,SW
AMC416187	AMC416185	GOLDEN ARROWHEAD 3	PINAL	Α	LODE	2019	04/04/2012	14 0020S 0110E 033	NW

#### NO WARRANTY IS MADE BY BLM FOR USE OF THE DATA FOR PURPOSES NOT INTENDED BY BLM

## MC Nationwide Claimant Listin

#### DEPARTMENT OF THE INTERIOR BUREAU OF LAND MANAGEMENT

#### MINING CLAIMS

## MC Nationwide Claimant Listing

ST City, State, Zip	Address	Customer	BLM Admin State	Int Rel Cd	Int Rel	Count
AZ MESA AZ 85205-6504	5348 E DECATUR ST	SMITH MICHAEL R	AZ	58	CLAIMANT	9
AZ MESA AZ 85205-6504	5348 E DECATUR ST	THREE METAL MINING CO	AZ	58	CLAIMANT	4

13

#### NO WARRANTY IS MADE BY BLM FOR USE OF THE DATA FOR PURPOSES NOT INTENDED BY BLM

## MC Nationwide Claimant Listing

Date and Time Run: 9/28/2018 3:30:54 PM

Page 1 of @ {numberOfPages}

#### DEPARTMENT OF THE INTERIOR BUREAU OF LAND MANAGEMENT

MINING CLAIMS

## MC Nationwide Claimant Listing

Case Dispositon is equal to / is in **ACTIVE** 

and Claimant Name contains any SMITH MICHAEL R, THREE METAL MINING CO

13

#### NO WARRANTY IS MADE BY BLM FOR USE OF THE DATA FOR PURPOSES NOT INTENDED BY BLM

Page 1 of 1

Form 3830-4     UNITED STATES     DEPARTMENT THE INTERIOR     BUREAU OF LAND MANAGEMENT     AFFIDAVIT OF ANNUAL ASSESSMEN	Г		FORM APPROV OMB NO.: 1004 Expires: January	ED -0114 412320 31, 2020 412566 <u>416185</u>
				421120
WHEN RECORDED, MAIL DOCUMENT TO:				
NAME: MICHAEL R. SMITH				
ADDRESS: 5348 E. DECATUR ST.				
CITY, STATE, ZIP: MESA, AZ. 85205		FOR COU	NTV RECORDER'	SUSE

No. of Claims<sup>8</sup>

x \$10/claim

Total due BLM \$ 80.00

## TO ALL WHOM IT MAY CONCERN:

The undersigned certifies that at least \$100 per claim was expended for development, labor and improvements, or equivalent value added, as the annual assessment work for the assessment year ending September 1, 2018 for the following contiguous unpatented mining claim(s), located in the County of PINAL , in the State of ARIZONA.

BLM Serial No.	Name of Claim	Tp Exa	Rg mple: 131	Sec N 5E 14 M	Mer IDM	County Recordation Book and Page No.	Co. Recording Date
412230	GOLDEN ARROWHEAD #1	2S	11E	33		FEE#2013-010419	2-6-13
412567	GOLDEN ARROWHEAD #2	2S	11E	28&33	200	FEE#2013-010418	2-6-13
416187	GOLDEN ARROWHEAD #3	2S	11E	33		FEE#2012-058275	7-10-12
421120	GOLDEN ARROWHEAD #4	2S	11E	33		FEE# NOT AVAILABLE	2-7-13
412568	THREE METAL MONSTER	2S	11E	34		FEE#2011-100060	12-13-11
414062	THREE METAL MONSTER #2	2S	11E	34		FEE#2012-015862	2-28-12
414063	THREE METAL MONSTER #3	2S	11E	34	8	FEE#2012-015863	2-28-12
414064	THREE METAL MONSTER #4	2S	11E	33&34		FEE#2012-015864	2-18-12
			14	NOZINY	ENIX	рна	
6				2 :7 d	L - 901		

JOILIO UN VI CLUIE DELICE

AUG 0 8 2018

(Continued on page 2)

2. Type of labor and improvements (specify what was done and give the total value for that labor and improvement to show at least \$100 for each claim). If a geological, geochemical, or geophysical survey was performed, as per 30 U.S.C. 28-1, reference the title of the report of survey, give cost and date of the survey and report, and indicate it was filed with the County Recorder:

Description of Work Performed	Value of Work Performed	Date Work Was Performed
ROAD REPAIR, TRENCHING, SAMPLING, ASSAYS	\$1000'S	ALL YEAR LONG

3. Name and mailing address of each person who performed the labor and improvements:

Name (please print) MICHAEL R. SMITH	Current Mailing Address (please print) 5348 E. DECATUR ST. MESA, AZ 85205

4. Name and mailing address of each person who holds and claims the subject mining claim(s) for the valuable minerals contained therein. Be sure to indicate if there is a change of address:

Name (please print) MICHAEL R. SMITH	Current Mailing Address (please print) 5348 E. DECATUR ST. MESA, AZ 85205
DOUGLAS L. DALMOLIN	6234 YORK TOWN WAY FLORNCE, AZ 85312
The undersigned testifies that on	

required by law were erected upon the subject claim(s), and all notices required by law were posted on the subject claim(s) or copies thereof were in place, and at said date, each corner monument bore or contained

5.

markings sufficient to appropriately designate the corner of the claim to which it pertains and the name of the claim(s).

I hereby certify under penalty of perjury under the laws of the State of ARIZONA foregoing statements are/true and correct:	that the
$\frac{2}{3} = \frac{3}{3} = \frac{3}{3}$ (Signature of person responsible for above statement) Date: $\frac{3}{3} = \frac{3}{18}$	·
Title 18 U.S.C. 1001 and 43 U.S.C. 1212 make it a crime for any person knowingly and willfully to make to any depart agency of the United States any false, fictitious or fraudulent statements or representations as to any matter within its juris	
Notary Block	
SUBSCRIBED AND SWORN TO before me, this <u>3rd</u> day of <u>Huyust</u> 20_18_	
By: Bliftcome m Ville	
Title: Kilationship Banker	5
My Commission Expires: ely 14 2020 Notary Public - Arizon Maricopa Gounty My Comm. Expires Jul 14	占 2020 人

### INSTRUCTIONS

- This is an optional form that may be used to satisfy the requirements for the Bureau of Land Management (BLM) under the provisions of 43 U.S.C. §1744 and 30 U.S.C. §28-28d and the regulations thereunder (43 CFR part 3835). Since local and State laws may vary, you should contact your local and State agencies where the claims are located to ensure all applicable laws and requirements are satisfied.
- 2. The claimant(s) must fill in the date in paragraph 1 for the applicable assessment year and the county and state where the claims are located.
- 3. All claim names, BLM serial numbers, legal descriptions, and original county recording information must be listed for the claims pertaining to this assessment notice.
- 4. The claimant(s) must complete paragraph 2 listing all labor or improvements which was performed on or did benefit the subject mining claims. The value and date of the labor or improvements must also be listed. The total amount of labor or improvements can be listed, but the total expenditure must equal at least \$100 for each claim.
- 5. The names and current mailing addresses of the person(s) performing the labor shall be listed paragraph 3.
- 6. The name and current mailing address of each owner (claimant) of the claims shall be listed in paragraph 4. The mailing address shall be the owner's address and not the address of an agent or anyone representing the claimant. Be sure to note if there has been a change of address.
- 7. Paragraph 5 shall be completed to show the date it was verified that all monuments required by law were properly erected, all notices were posted, and that corners were appropriately designated for all claims ligted.
- 8. An exact legible reproduction or duplicate (other than microfilm or other electronic media) of this affidavit or another type of affidavit of assessment work that you file or will file in the county where each claim is located, must be filed with the BLM on or before December 30 of the calendar year in which the assessment year ends. For mill or tunnel sites, a separate notice of intent to hold must be filed with the BLM on or before December 30. Requirements for filing a notice of intent to hold can be found at 43 CFR 3835.33.
- 9. A processing fee of \$10 for each claim listed must be remitted to the BLM along with this or any other affidavit of assessment work.

...\*

2. Type of labor and improvements (specify what was done and give the total value for that labor and improvement to show at least \$100 for each claim). If a geological, geochemical, or geophysical survey was performed, as per 30 U.S.C. 28-1, reference the title of the report of survey, give cost and date of the survey and report, and indicate it was filed with the County Recorder:

Description of Work Performed	Value of Work Performed	Date Work Was Performed
NEW ROAD WORK, ROAD REPAIR AND TRENCHING	\$1,000"S	ALL YEAR LONG
SAMPLING & ASSAYS	\$100'S	ALL YEAR LONG
TRENCHING	\$1,000'S	ALL YEAR LONG
· · · · · · · · · · · · · · · · · · ·		

3. Name and mailing address of each person who performed the labor and improvements:

Name (please print) MICHAEL R. SMITH	Current Mailing Address (please print) 5348 E. DECATUR ST. MESA, AZ 85205
	· · · · · · · · · · · · · · · · · · ·

4. Name and mailing address of each person who holds and claims the subject mining claim(s) for the valuable minerals contained therein. Be sure to indicate if there is a change of address:

Name (please print)	Current Mailing Address (please print	t)		
THREE METAL MINING CO.	5348 E. DECATUR ST. MESA, AZ	85205		
MICHAEL R. SMITH	5348 E. DECATUR ST. MESA, AZ	85205		
MICHAEL R. SMITH DOUGLAS	5348 E. DECATUR ST. MESA, AZ	85205		
· · · · · · · · · · · · · · · · · · ·				
		PH	1117	3
		DE	ANV.	2.3
	· · · · · · · · · · · · · · · · · · ·	~	1	
		Nn V		
		0.21	<u>i</u> 21 o	
The undersigned testifies that on the	ne date of AUGUST 3rd	, 20 <b>5</b> 18	, all	monuments

required by law were erected upon the subject claim(s), and all notices required by law were posted on the subject claim(s) or copies thereof were in place, and at said date, each corner monument bore or contained

5.

markings sufficient to appropriately designate the corner of the claim to which it pertains and the name of the claim(s).

I hereby certify under penalty of perjury under the laws of	the State of ARIZONA	that the
foregoing statements are true and correct:		
	01-10	

1

 $\frac{2}{(\text{Signature of person responsible for above statement)}} Date: \frac{3/3/18}{3}$ 

Title 18 U.S.C. 1001 and 43 U.S.C. 1212 make it a crime for any person knowingly and willfully to make to any department or agency of the United States any false, fictitious or fraudulent statements or representations as to any matter within its jurisdiction.

Notary Block Srd SUBSCRIBED AND SWORN TO before me, this dav of 20 By: Signature Title: BETTEANE M VILLA Notary Public - Arizona My Commission Expires: Maricopa County Comm. Expires Jul 14, 2021

## **INSTRUCTIONS**

- 1. This is an optional form that may be used to satisfy the requirements for the Bureau of Land Management (BLM) under the provisions of 43 U.S.C. §1744 and 30 U.S.C. §28-28d and the regulations thereunder (43 CFR part 3835). Since local and State laws may vary, you should contact your local and State agencies where the claims are located to ensure all applicable laws and requirements are satisfied.
- 2. The claimant(s) must fill in the date in paragraph 1 for the applicable assessment year and the county and state where the claims are located.
- 3. All claim names, BLM serial numbers, legal descriptions, and original county recording information must be listed for the claims pertaining to this assessment notice.
- The claimant(s) must complete paragraph 2 listing all labor or improvements which was performed on or did 4. benefit the subject mining claims. The value and date of the labor or improvements must also E listed. The total amount of labor or improvements can be listed, but the total expenditure must equal at least \$100 for each claim.
- The names and current mailing addresses of the person(s) performing the labor shall be listed in paragraph 3. 5.
- 6. The name and current mailing address of each owner (claimant) of the claims shall be listed in baragraph 4. The mailing address shall be the owner's address and not the address of an agent or anyone representing the elaimant. Be sure to note if there has been a change of address. T
- 7. Paragraph 5 shall be completed to show the date it was verified that all monuments required by law were properly erected, all notices were posted, and that corners were appropriately designated for all claims listed.
- 8. An exact legible reproduction or duplicate (other than microfilm or other electronic media) of this affidavit or another type of affidavit of assessment work that you file or will file in the county where each claim is located, must be filed with the BLM on or before December 30 of the calendar year in which the assessment year ends. For mill or tunnel sites, a separate notice of intent to hold must be filed with the BLM on or before December 30. Requirements for filing a notice of intent to hold can be found at 43 CFR 3835.33.
- 9. A processing fee of \$10 for each claim listed must be remitted to the BLM along with this or any other affidavit of assessment work.

Receipt

United States Department of the Interior Bureau of Land Management DIV OF LANDS, MINRLS & ENERGY ONE N CENTRAL AVE PHOENIX, AZ 85004 -4427 Phone: 602-417-9200

No:

4229590

Transaction #: 4344863 Date of Transaction: 08/07/2018

## CUSTOMER:

MICHAEL SMITH 5348 E DECATUR ST MESA,AZ 85205-6504 US

LINE #	QTY	DESCRIPTION	REMARKS	UNIT PRICE	TOTAL
1	1.00	LOCATABLE MINERALS / MINING CLAIMS-NOT NEW-	2018 POL/8		80.00
			TOTAL	:	\$80.00

	PAYMENT INFORMATION						
NOTE: Ite	ms will appear on crea	lit card statement as "Bureau of Land Mgmt	CO".				
1	AMOUNT:	80.00	POSTMARKED:	N/A			
	TYPE:	CREDIT CARD	RECEIVED:	08/07/2018			
		SMITH, MICHAEL 5348 E DECATUR ST MESA AZ 85205-6504 US					
	CARD NO:	XXXXXXXXXXX6923	AUTH CODE:	004215			
	NAME ON CARD:	MICHAEL R SMITH	·				
	SIGNATURE:						

## REMARKS

This receipt was generated by the automated BLM Collections and Billing System and is a paper representation of a portion of the official electronic record contained therein.

For 3830-4 (January 2017) UNI STAT DEPARTMENT OF THE BUREAU OF LAND MAN AFFIDAVIT OF ANNUAL ASS	INTERIOR NAGEMENT	FORM APPROVED OMB NO.: 1004-0114 Expires: January 31, 2020 MMC 412320 412566
WHEN RECORDED, MAIL DOCUMEN NAME: THREE METAL MINING CO		414062 420271 421120 <u>416185</u>
ADDRESS: 5348 E. DECATUR ST CITY, STATE, ZIP: MESA, AZ. 8520		
		COUNTY RECORDER'S USE

No. of Claims 9

x \$10/claim

Total due BLM \$ 90.00

## TO ALL WHOM IT MAY CONCERN:

ESG # 3928743 1. The undersigned certifies that at least \$100 per claim was expended for development, labor and improvements, or equivalent value added, as the annual assessment work for the assessment year ending September 1, 2017 for the following contiguous unpatented mining claim(s), located in the County of PINAL , in the State of ARIZONA

BLM Serial No.	Name of Claim	Tp Exa	Rg mple: 13	Sec N 5E 14 N	Mer IDM	County Recordation Book and Page No.	Co. Recording Date
320 412230	GOLDEN ARROWHEAD #1	2S	11E	33		FEE# 2013-010419	
412567	GOLDEN ARROWHEAD #2	2S	11E	28&33		FEE#2013-010418	2-6-13
416187	GOLDEN ARROWHEAD#3	2S	11E	33		FEE#2012-058275	7-10-12
421120	GOLDEN ARROWHEAD #4	2S	11E	33		NOT AVAILABLE	2-7-13
412568	THREE METAL MONSTER	2S	11E	34		FEE#2011-100060	12-13-11
414062	THREE METAL MONSTER #2	2S	11E	34		FEE#2012-015862	2-28-12
414063	THREE METAL MONSTER #3	2S	11E	34		FEE#2012-014863	2-28-12
414064	THREE METAL MONSTER #4	2S	11E	33&34		FEE#2012-015864	2-28-12
420271	TROY #1	2S	11E	33		FEE#2012-107546	12-14-12
				01201			

2011 MUS -9 A 11: 29

AUG 2 2 2017

(Continued on page 2)

2. Type of labor and improvements (specify what was done and give the total value for that labor and improvement to show at least \$100 for each claim). If a geological, geochemical, or geophysical survey was performed, as per 30 U.S.C. 28-1, reference the title of the report of survey, give cost and date of the survey and report, and indicate it was filed with the County Recorder:

Description of Work Performed	Value of Work Performed	Date Work Was Performed
ROAD WORK AND REPAIR	\$1,000'S	ALL YEAR
SAMPLING AND ASSAYS	\$100'S	ALL YEAR
MAN HOURS WORKING ROADS AND CLAIMS	\$1,000's	ALL YEAR

3. Name and mailing address of each person who performed the labor and improvements:

Name (please print) MICHAEL R. SMITH	Current Mailing Address (please print) 5248 E. DECATUR ST. MESA, AZ. 85205
DOUGLAS L. DALMOLIN	6234 W. YORKTOWN WAY FLORENCE, AZ. 85312
DOUG'S GRANDSON	SAME ADDRESS
5.	

4. Name and mailing address of each person who holds and claims the subject mining claim(s) for the valuable minerals contained therein. Be sure to indicate if there is a change of address:

Name (please print) THREE METAL MINING COMPANY	Current Mailing Address (please print) 5348 E. DECATUR ST. MESA, AZ. 85205			
MICHAEL R. SMITH	5348 E. DECATUR ST. MESA, AZ. 85205	-		
DOUGLAS DALMOLIN	6234 YORKTOWN WAY FLORENCE, AZ. 85312			
		7		
		-		
		55		
		$\supset$		
		$\geq$		
		1: 00		
The undersigned testifies that on t	the date of, 20 , all monu	ment		

required by law were erected upon the subject claim(s), and all notices required by law were posted on the subject claim(s) or copies thereof were in place, and at said date, each corner monument bore or contained

(Continued on page 3)

5.

markings sufficient to appropriately designate the corner of the claim to which it pertains and the name of the claim(s).

I hereby certify under penalty of perjury under the laws of the State of ARIZONA that the foregoing statements are/true and correct:
(Signature of person responsible for above statement) Date: 8/8/17
Title 18 U.S.C. 1001 and 43 U.S.C. 1212 make it a crime for any person knowingly and willfully to make to any department or agency of the United States any false, fictitious or fraudulent statements or representations as to any matter within its jurisdiction.
Notary Block
SUBSCRIBED AND SWORN TO before me, this <u>87</u> day of <u>August</u> 20 <u>17</u> By: <u>Michael R Smith</u> (Signature of Affiant)
By:
Title:
My Commission Expires My Comm. Expires Jul 14, 2020

## INSTRUCTIONS

- 1. This is an optional form that may be used to satisfy the requirements for the Bureau of Land Management (BLM) under the provisions of 43 U.S.C. §1744 and 30 U.S.C. §28-28d and the regulations thereunder (43 CFR part 3835). Since local and State laws may vary, you should contact your local and State agencies where the claims are located to ensure all applicable laws and requirements are satisfied.
- 2. The claimant(s) must fill in the date in paragraph 1 for the applicable assessment year and the county and state where the claims are located.
- 3. All claim names, BLM serial numbers, legal descriptions, and original county recording information must be listed for the claims pertaining to this assessment notice.
- 4. The claimant(s) must complete paragraph 2 listing all labor or improvements which was performed on or did benefit the subject mining claims. The value and date of the labor or improvements must also be listed. The total amount of labor or improvements can be listed, but the total expenditure must equal at least \$100 for each claim.
- 5. The names and current mailing addresses of the person(s) performing the labor shall be listed in paragraph 3.
- 6. The name and current mailing address of each owner (claimant) of the claims shall be listed in paragraph 4. The mailing address shall be the owner's address and not the address of an agent or anyone representing the claimant. Be sure to note if there has been a change of address.
- 7. Paragraph 5 shall be completed to show the date it was verified that all monuments required by law were properly erected, all notices were posted, and that corners were appropriately designated for all claims listed.
- 8. An exact legible reproduction or duplicate (other than microfilm or other electronic media) of this affidavit or another type of affidavit of assessment work that you file or will file in the county where each claim is located, must be filed with the BLM on or before December 30 of the calendar year in which the assessment year ends. For mill or tunnel sites, a separate notice of intent to hold must be filed with the BLM on or before December 30. Requirements for filing a notice of intent to hold can be found at 43 CFR 3835.33.
- 9. A processing fee of \$10 for each claim listed must be remitted to the BLM along with this or any other affidavit of assessment work.

PHOENIX, ARIZOII!

USAISOBU

6Z:11 7 6-904 1107

(Continued on page 4)

3

(Form 3830-4, page 3)

United States Department of the Interior Bureau of Land Management DIV OF LANDS, MINRLS & ENERGY ONE N CENTRAL AVE PHOENIX, AZ 85004 -4427 Phone: 602-417-9200

Receipt

No:

3928743

Transaction #: 4038292 Date of Transaction: 08/09/2017

**CUSTOMER:** 

THREE METAL MINING COMPANY 5348 E DECATUR ST MESA,AZ 85205-6504 US

LINE #	QTY	DESCRIPTION	REMARKS	UNIT PRICE	TOTAL
1 .	1.00		2018 WAIV & 2017 POL (9)	- n/a -	90.00
	TOTAL: \$90.00				

	PAYMENT INFORMATION				
NOTE: It	NOTE: Items will appear on credit card statement as "Bureau of Land Mgmt CO".				
1	AMOUNT:	90.00 POSTMARKED: N/A			
	TYPE:	CREDIT CARD	RECEIVED: 08/09/2017		
	NAME: THREE METAL MINING COMPANY 5348 E DECATUR ST MESA AZ 85205-6504 US				
	CARD NO:	XXXXXXXXXXXX1105	AUTH CODE: 072814		
	NAME ON CARD: MICHAEL R SMITH				
	EXPIRES:	07/2019			
	SIGNATURE:				

REMARKS	

This receipt was generated by the automated BLM Collections and Billing System and is a paper representation of a portion of the official electronic record contained therein.

Form 3830-2 (January 2017)	TED STATES DEPARTMENT OF THE INTERIOR BUREAU OF LAND MANAGEMENT MAINTENANCE FEE WAIVER CERTIFICATION	Amc 412320 Amc 416185 c 412566 Amc 420 271 Amc 414062 Amc 420 271 FORM APPROVED OMB NO. 1004-0114 Emission Lancer 21 2020	.0
	SEE INSTRUCTIONS ON PAGE 2	Expires: January 31, 2020	

1. This small miner waiver is filed for the assessment year beginning on September 1, 2017 and ending on September 1, 2018

The undersigned and all related parties owned ten or fewer mining claims, mill, or tunnel sites located and maintained on Federal lands in the United States 2 of America on September 1, 2017

3. The undersigned have performed the assessment work required by law for each mining claim listed prior to filing this waiver and understand that by filing this form, the undersigned must file an affidavit of assessment work with the Bureau of Land Management (BLM) by the December 30th following the filing of this waiver. 4. The undersigned understand that if the assessment work obligation has not yet come due under 30 U.S.C. 28 (for those claims in their first assessment year only).

a notice of intent to hold reciting this condition must be recorded by the December 30th following the filing of this waiver. 5.

The undersigned understand that mill and tunnel sites may also be listed on this waiver and be waived from payment of the maintenance fee, and that a notice of intent to hold for these sites is required to be filed with the BLM by the December 30th following the filing of this waiver.

6. The undersigned understand and acknowledge that pursuant to 43 U.S.C. 1212 and 18 U.S.C. 1001, the filing or recording of a false, fictitious, or fraudulent document with the BLM may result in a fine of up to \$250,000, a prison term not to exceed five years, or both.

7. The mining claims, mill or tunnel sites for which this waiver from payment of the maintenance fees is requested are:

CLAIM OR SITE NAME	BLM RECORDATION SERIAL NUMBE	
1. GOLDEN ARROWHEAD #1	V412320	
2. GOLDEN ARROWHEAD #2	412567	
3. GOLDEN ARROWHEAD #3	416187	
4. GOLDEN ARROWHEAD #4	421120	
5. THREE METAL MONSTER	412568	
6. THREE METAL MONSTER #2	414062	
7. THREE METAL MONSTER #3	414063	
8. THREE METAL MONSTER #4	414064	
9. TROY #1	420271	
10.		

owner(s) (claimants) of the above mining claims and sites are:

Merthree Metal MINING COMPANY

OWNER (Owner's Signature)

(Owner's Name - Please Print)

(Owner's Mailing Address)

MICHAEL R. SMITH

(Owner's Name - Please Print)

5348 E. DECATUR ST.

5348 E. DECATUR ST.

(Owner's Mailing Address)

DOUGLAS L. DALMOLIN

(Owner's Name - Please Print)

6234 W. YORKTOWN WAY

(Owner's Mailing Address)

MESA AZ 85205 (City) (State) (Zip Code)

(Owner's Signature)

(State) (Zip Code)

AZ

85205

85312

(Zip Code)

(Owner's Signature)

FLORENCE (City)

(City)

MESA

(State)

AZ

SHOEMX

BLM AZ STATE OFFICE

BECEIVED

(Own Assigned SEP (Owner's Name - Please Print) LS:11 A P- ∂UA FIOS P 0 6 2017 (Owner's Mailing Address) PB (City) (State) (Zip Code)

(Owner's Name - Please Print)	(Own	er's Signature)	
(Owner's Mailing Address)	(City)	(State)	(Zip Code)
(Owner's Name - Please Print)	(Own	er's Signature)	
(Owner's Mailing Address)	(City)	(State)	(Zip Code)
(Owner's Name - Please Print)	(Owner's Signature)		•
(Owner's Mailing Address)	(City)	(State)	(Zip Code)
(Owner's Name - Please Print)	(Own	er's Signature)	
(Owner's Mailing Address)	(City)	(State)	(Zip Code)

18 U.S.C. 1001 and 43 U.S.C. 1212 make it a crime for any person knowingly and willfully to make to any department or agency of the United States any false, fictitious or fraudulent statements or representations as to any matter within its jurisdiction.

#### INSTRUCTIONS

- 1. This certification is made under the provisions of 43 U.S.C. § 1744 and 30 U.S.C. §28-28k and the regulations thereunder (43 CFR Part 3830).
- 2. The claimant(s) must fill in the dates in paragraph 1 for the beginning and ending of the assessment year for which this waiver is sought.
- 3. The claimant(s) must fill in the date in paragraph 2 for the beginning of the assessment year for which this waiver is sought.
- 4. All claim and site names and BLM serial numbers must be listed for the mining claims, mill sites, and tunnel sites for which the waiver is sought.
- 5. All owners of the mining claims, mill sites, and tunnel sites and their addresses must be given.
- 6. This waiver form must be signed by all the claimants or their designated agent, in original form. If an agent is designated, a notarized designation of agent, signed by all of the claimants with proper address given, must be submitted with this waiver.
- 7. This form must be filed no later than September 1st for the upcoming assessment year in the BLM State Office where the mining claims or sites are recorded, or the waiver cannot be granted by the BLM. (Example: To obtain a waiver for the assessment year 2012, which begins on September 1, 2011, you must qualify for and file for a waiver no later than September 1, 2011, in the proper BLM State Office.)
- 8. For all mining claims which require assessment work, you must record an affidavit of labor on or before the December 30th immediately following the filing of this waiver. For all other mining claims or sites waived, you must record a notice of intent to hold on or before the December 30th immediately following the filing of this waiver.
- 9. Mill and tunnel sites may also be listed on this waiver and be waived from payment of the maintenance fee. A notice of intent to hold for these sites is required to be filed by the December 30th following the filing of this waiver.

VNNZIWE SEXAND FOR OFFICIAL USEXAND OHD IS II V 6- 9NV LIDZ JJJJJ JOJJJ VIS ZV W78 CJALJJJJJ VIS ZV W78 Torm 3830-2, (Form 3830-2, page 2)

(Continued on page 3)

## DEPARTMENT OF THE INTERIOR BUREAU OF LAND MANAGE NT MINING CLAIMS MC Customer Information - With Serial No. and Claim Name

ACTIVE CLAIMS

Run Time: 11:00 AM

Page 1 of 1 Admin State: AZ Geo State: AZDALMOLIN DOUGLAS L CUSTOMER ID: 2340641 87 JONES RANCH RD GLOBE, AZ 85501-1488 Serial No. Claim Name/Number Lead Serial No. Disposition \_ AMC420271 TROY #1 AMC420271 ACTIVE Number of ACTIVE cases: 1 SMITH MICHAEL R CUSTOMER ID: 2323786 5348 E DECATUR ST MESA, AZ 85205-6504 Serial No. Claim Name/Number Lead Serial No. Disposition AMC412320 GOLDEN ARROWHEAD 1 AMC412320 -. ACTIVE AMC412567 GOLDEN ARROWHEAD 2 AMC412566-ACTIVE AMC412568 THREE METAL MONSTER AMC412566 ACTIVE AMC414062 THREE METAL MONSTER2 AMC414062 -ACTIVE AMC414063 THREE METAL MONSTER3 AMC414062 ACTIVE AMC414064 THREE METAL MONSTER4 AMC414062 ACTIVE AMC416187 GOLDEN ARROWHEAD 3 AMC416185 -ACTIVE - AMC420271 TROY #1 AMC420271 -ACTIVE AMC421120 GOLDEN ARROWHEAD #4 AMC421120 -ACTIVE Number of ACTIVE cases: 9 THREE METAL MINING CO CUSTOMER ID: 2331032 5348 E DECATUR ST MESA, AZ 85205-6504

Serial No.	Claim Name/Number	Lead Serial No.	Disposition
AMC412320	GOLDEN ARROWHEAD 1	AMC412320	ACTIVE
AMC412567	GOLDEN ARROWHEAD 2	AMC412566	ACTIVE
AMC412568	THREE METAL MONSTER	AMC412566	ACTIVE
AMC416187	GOLDEN ARROWHEAD 3	AMC416185	ACTIVE

Number of ACTIVE cases: 4

## UNHLD STATES DEPARTMENT OF THE INTLINOR BUREAU OF LAND MANAGEMENT

## MC NATIONWIDE CLAIMANT LISTING September 21, 2017

		AZ	National
	Cust	CLAIMAN	Total
DALMOLIN DOUGLAS L 87 JONES RANCH RD GLOBE, AZ 85501-1488		1	. 1
SMITH MICHAEL R 5348 E DECATUR ST MESA, AZ 85205-6504		9	9
THREE METAL MINING CO 5348 E DECATUR ST MESA, AZ 85205-6504		4	4

Form 3830-2 (October 2013)	UN STATES DEPARTMENT OF THE INTERIOR BUREAU OF LAND MANAGEMENT MAINTENANCE FEE WAIVER CERTIFICATION	421/20 4/2320 420271 4/2566 FORM APPROVED OMB NO. 1004-0114 Expires: October 31, 2016
	SEE INSTRUCTIONS ON PAGE 2	4/6185 414062
Contraction of the second s	2010	0047

This small miner waiver is filed for the assessment year beginning on September 1, 2016 and ending on September 1, 2017 1.

The undersigned and all related parties owned ten or fewer mining claims, mill, or tunnel sites located and maintained on Federal lands in the United States 2. of America on September 1, 2016

The undersigned have performed the assessment work required by law for each mining claim listed prior to filing this waiver and understand that by filing this form, 3. the undersigned must file an affidavit of assessment work with the Bureau of Land Management (BLM) by the December 30th following the filing of this waiver.

The undersigned understand that if the assessment work obligation has not yet come due under 30 U.S.C. 28 (for those claims in their first assessment year only). 4 a notice of intent to hold reciting this condition must be recorded by the December 30th following the filing of this waiver.

The undersigned understand that mill and tunnel sites may also be listed on this waiver and be waived from payment of the maintenance fee, and that a notice of 5. intent to hold for these sites is required to be filed with the BLM by the December 30th following the filing of this waiver.

The undersigned understand and acknowledge that pursuant to 43 U.S.C. 1212 and 18 U.S.C. 1001, the filing or recording of a false, fictitious, or fraudulent 6. document with the BLM may result in a fine of up to \$250,000, a prison term not to exceed five years, or both.

7. The mining claims, mill or tunnel sites for which this waiver from payment of the maintenance fees is requested are:

CLAIM OR SITE NAME	BLM RECORDATION SERIAL NUMBER
1. GOLDEN ARROWHEAD #1	412320
2. GOLDEN ARROWHEAD #2	412567
3. GOLDEN ARROWHEAD #3	416187
4. GOLDEN ARROWHEAD #4	421120 7 8 7
5. THREE METAL MONSTER	412568
6. THREE METAL MONSTER #2	414062
7. THREE METAL MONSTER #3	414063
8. THREE METAL MONSTER #4	414064 🔂 🔀
9. TROY #1	420271 2 -
10.	

The owner(s) (claimants) of the above mining claims and sites are:

## THREE METAL MINING COMPANY

(Owner's Name - Please Print)

5348 E. DECATUR ST.

(Owner's Mailing Address)

## MICHAEL R. SMITH

(Owner's Name - Please Print)

5348 E. DECATUR ST.

(Owner's Mailing Address)

**DOUGLAS L. DALMOLIN** 

(Owner's Name - Please Print)

6234 W. YORKTOWN WAY

(Owner's Mailing Address)

(Owner's Signature)

85205 MESA AZ (Zip Code) (City) (State)

(Owner's Signature)

(City)

(City)

MESA

FLORENCE

(Owner's Signature)

AZ

(State)

AZ 85312 (Zip Code) (State)

85205

(Zip Code)

(Owner's Name - Please Print)	LANTEREN LANTEREN	(Owi	ner's Signature)	
(Owner's Mailing Address)	AUG 3 1 2010	(City)	(State)	(Zip Code)
1	BY: fm			NU

(Owner's Name - Please Print)	(Owner's Signature)		
(Owner's Mailing Address)	(City)	(State)	(Zip Code)
(Owner's Name - Please Print)	(Owner's Signature)		
(Owner's Mailing Address)	(City)	PHOENI	(Zip Code)
(Owner's Name - Please Print)	(Ow	ner's Signature)	ATE
(Owner's Mailing Address)	(City)	Alzona	(Zip Code)
(Owner's Name - Please Print)	(Owner's Signature)		
(Owner's Mailing Address)	(City)	(State)	(Zip Code)

18 U.S.C. 1001 and 43 U.S.C. 1212 make it a crime for any person knowingly and willfully to make to any department or agency of the United States any false, fictitious or fraudulent statements or representations as to any matter within its jurisdiction.

#### INSTRUCTIONS

- 1. This certification is made under the provisions of 43 U.S.C. § 1744 and 30 U.S.C. §28-28k and the regulations thereunder (43 CFR Part 3830).
- 2. The claimant(s) must fill in the dates in paragraph 1 for the beginning and ending of the assessment year for which this waiver is sought.
- 3. The claimant(s) must fill in the date in paragraph 2 for the beginning of the assessment year for which this waiver is sought.
- 4. All claim and site names and BLM serial numbers must be listed for the mining claims, mill sites, and tunnel sites for which the waiver is sought.
- 5. All owners of the mining claims, mill sites, and tunnel sites and their addresses must be given.
- 6. This waiver form must be signed by all the claimants or their designated agent, in original form. If an agent is designated, a notarized designation of agent, signed by all of the claimants with proper address given, must be submitted with this waiver.
- 7. This form must be filed no later than September 1st for the upcoming assessment year in the BLM State Office where the mining claims or sites are recorded, or the waiver cannot be granted by the BLM. (Example: To obtain a waiver for the assessment year 2012, which begins on September 1, 2011, you must qualify for and file for a waiver no later than September 1, 2011, in the proper BLM State Office.)
- 8. For all mining claims which require assessment work, you must record an affidavit of labor on or before the December 30th immediately following the filing of this waiver. For all other mining claims or sites waived, you must record a notice of intent to hold on or before the December 30th immediately following the filing of this waiver.
- 9. Mill and tunnel sites may also be listed on this waiver and be waived from payment of the maintenance fee. A notice of intent to hold for these sites is required to be filed by the December 30th following the filing of this waiver.

FOR OFFICIAL USE ONLY

Form 3830-4 (October 2013) DEPARTMENT THE INTER BUREAU OF LAND MANAGEM AFFIDAVIT OF ANNUAL ASSESS	IENT	FORM APPROVED 412320 OMB NO.: 1004-0114 Expires: October 31, 2016 420271 412566 416185 414062
		421120
WHEN RECORDED, MAIL DOCUMENT TO: NAME: THREE METAL MINING COMPANY		
ADDRESS: 5348 E. DECATUR ST.		
CITY, STATE, ZIP: MESA, AZ. 85203	FOR	COUNTY RECORDER'S USE

No. of Claims 9

x \$10/claim

Total due BLM \$ \$90.00

#### TO ALL WHOM IT MAY CONCERN:

1. The undersigned certifies that at least \$100 per claim was expended for development, labor and improvements, or equivalent value added, as the annual assessment work for the assessment year ending September 1, 2016 for the following contiguous unpatented mining claim(s), located in the County of PINAL , in the State of ARIZONA

BLM Serial No.	Name of Claim	Tp Exa	Rg mple: 13	Sec N 5E 14 M	Mer IDM	County Recordation Book and Page No.	Date
412230	GOLDEN ARROWHEAD #1	28	11E	33		FEE# 2013-010419	2-6-13
412567	GOLDEN ARROWHEAD #2	2S	11E	28&33		FEE#2013-010418	2-6-13
416187	GOLDEN ARROWHEAD #3	2S	11E	33		FEE#2012-058275	7-10-12
421120	GOLDEN ARROWHEAD #4	2S	11E	33		NOT AVAILABLE	2-7-13
412568	THREE METAL MONSTER	2S	11E	34		FEE#2011-100060	12-13-11
414062	THREE METAL MONSTER #2	2S	11E	34		FEE#2012-015862	2-28-12
414063	THREE METAL MONSTER #3	2S	11E	34		FEE#2012-014863	2-28-12
414064	THREE METAL MONSTER #4	25	11E	34&33		FEE#2012-015864	2-28-12
420271	TROY #1	2S	11E	33		FEE#2012-1075-	12-14-12
						H AUG	A NA
Continued on page 2)		AUG O	8 2016	1		AUG - 4 A 9 08 ENIX. ARIZONA	STATE OFFICE

markings sufficient to appropriately designate the corner of the claim to which it pertains and the name of the claim(s).

I hereby certify under penalty of perjury under the law	vs of the	State of	that the
foregoing statements are true and correct:			
(Signature of person responsible for above statement)	Date:	8/1/16	

Title 18 U.S.C. 1001 and 43 U.S.C. 1212 make it a crime for any person knowingly and willfully to make to any department or agency of the United States any false, fictitious or fraudulent statements or representations as to any matter within its jurisdiction.

Notary Block 20 16 SUBSCRIBED AND SWORN TO before me, this day of HUQUST Bv: (Signature of Affiant) Title: AUDREY M HAMMOND My Commission Expires: Notary Public - Arizona Maricopa County My Comm. Expires Oct 27, 201

#### INSTRUCTIONS

- This is an optional form that may be used to satisfy the requirements for the Bureau of Land Management (BLM) under the provisions of 43 U.S.C. §1744 and 30 U.S.C. §28-28d and the regulations thereunder (43 CFR part 3835). Since local and State laws may vary, you should contact your local and State agencies where the claims are located to ensure all applicable laws and requirements are satisfied.
- 2. The claimant(s) must fill in the date in paragraph 1 for the applicable assessment year and the county and state where the claims are located.
- 3. All claim names, BLM serial numbers, legal descriptions, and original county recording information must be listed for the claims pertaining to this assessment notice.
- 4. The claimant(s) must complete paragraph 2 listing all labor or improvements which was performed on or did benefit the subject mining claims. The value and date of the labor or improvements must also be listed. The total amount of labor or improvements can be listed, but the total expenditure must equal at least \$100 for each claim.
- 5. The names and current mailing addresses of the person(s) performing the labor shall be listed in paragraph 3.
- 6. The name and current mailing address of each owner (claimant) of the claims shall be listed in paragraph 4. The mailing address shall be the owner's address and not the address of an agent or anyone representing the claimant. Be sure to note if there has been a change of address.
- 7. Paragraph 5 shall be completed to show the date it was verified that all monuments required by law were properly erected, all notices were posted, and that corners were appropriately designated for all claims listed.
- 8. An exact legible reproduction or duplicate (other than microfilm or other electronic media) of this affidavit or another type of affidavit of assessment work that you file or will file in the county where each daim Electated, must be filed with the BLM on or before December 30 of the calendar year in which the assessment year ends. For mill or tunnel sites, a separate notice of intent to hold must be filed with the BLM on or before December 30. Requirements for filing a notice of intent to hold can be found at 43 CFR 3835.33.
- 9. A processing fee of \$10 for each claim listed must be remitted to the BLM along with this or any other affidavit of assessment work.

## NOTICES

**THE PRIVACY ACT** and 43 CFR 2.48(d) require that you be furnished with the following information in connection with the information requested by this form.

AUTHORITY: 30 U.S.C. §28-28d and 43 CFR part 3835 permit collection of the information requested by this form.

**PRINCIPAL PURPOSE:** The BLM will use the information you provide to document compliance with 43 U.S.C. 1744 and that assessment work has been completed in accordance with 30 U.S.C. § 28-28d and 43 CFR part 3835 in lieu of paying the maintenance fee for the mining claims listed on this form.

**ROUTINE USES:** The BLM will only disclose this information in accordance with the provisions at 43 CFR 2.56(b) and (c).

**EFFECT OF NOT PROVIDING INFORMATION:** Disclosure of the requested information is required by 30 U.S.C. § 28-28d and 43 CFR part 3835 for claimants qualified to perform assessment work in lieu of paying the maintenance fee. Failure to submit all the requested information or to complete this form will delay the BLM's processing of the form and may preclude the BLM's acceptance of the assessment work information, which may result in forfeiture of the mining claim(s) by the claimant.

#### THE PAPERWORK REDUCTION ACT requires us to inform you that:

Use of this form is optional. You must perform assessment if a waiver to pay the maintenance fee has been requested. This form is provided to help you attest that annual assessment work has been completed in lieu of paying the maintenance fee for your claim(s). Submission of the requested information is necessary to obtain or retain a benefit.

You do not have to respond to this or any other Federal agency-sponsored information collection unless it displays a valid OMB control number.

**BURDEN HOURS STATEMENT:** The estimated public reporting burden for this form is 30 minutes per response, including the time for reviewing instructions, gathering and maintaining data, and completing and reviewing the form. You may submit comments regarding the burden estimate or any other aspect of this form to: U.S. Department of the Interior, Bureau of Land Management (1004-0114), Bureau Information Collection Clearance Officer (WO-630), 1849 C Street, N.W., Room 2134LM, Washington, D.C. 20240.

PHOENIX, ARIZONA AUG Ł F  $\triangleright$ ڢ 80

(Form 3830-4, page 4)

# DEPARTMENT OF THE INTERIOR BUREAU OF LAND MANAGEME MINING CLAIMS MC Customer Information - With Serial No. and Claim Name

## **ACTIVE CLAIMS**

02:06 PM Run Time:

Page 1 of 1

Admin State:	AZ		
Geo State:	AZ		
SMITH MICHAEL 5348 E DECATU MESA, AZ 8520	JR ST		CUSTOMER ID: 2323786
Serial No.	Claim Name/Number	Lead Serial No.	Disposition
AMC412320	GOLDEN ARROWHEAD 1	AMC412320	ACTIVE
AMC412567	GOLDEN ARROWHEAD 2	AMC412566	ACTIVE
AMC412568	THREE METAL MONSTER	AMC412566	ACTIVE
AMC414062	THREE METAL MONSTER2	AMC414062	ACTIVE
AMC414063	THREE METAL MONSTER3	AMC414062	ACTIVE
AMC414064	THREE METAL MONSTER4	AMC414062	ACTIVE
AMC416187	GOLDEN ARROWHEAD 3	AMC416185	ACTIVE
AMC420271	TROY #1	AMC420271	ACTIVE
AMC421120	GOLDEN ARROWHEAD #4	AMC421120	ACTIVE

Number of ACTIVE cases: 9

NO WARRANTY IS MADE BY BLM FOR USE OF THE DATA FOR PURPOSES NOT INTENDED BY BLM.

υ' 1:		
Form 1370-18 (July 1984)	UNITED STATES DEPARTMENT OF THE INTERIOR BUREAU OF LAND MANAGEMENT	<b>Nº</b> 184563
Date	16 D <sup>00</sup> D <sup>00</sup>	Credit is subject to clearing of any checks" <b>This is not a permit</b> ,
On account of	MICHAEL SMITH AMCA12320	license, or lease.
Received from:	Muchael Muth	FSACM UM
		ACCOUNTING OFFICE

## UNITED STATES DEPARTMENT OF THE INTERIOR BUREAU OF LAND MANAGEMENT

# CREDIT CARD PAYMENT For Mining Claim Maintenance Fee

THIS IS A CHANGE OF A	DDRESS				
TELEPHONE SUBMISSION - ACCUI	RACY OF THE BELOW INFO	RMATION IS THE RESPONSIBILITY		***	
NAME Michael	RSnoth		UF THE ULA	WANT/C	WNER
ADDRESS		, ,			
CITY Mega		STATE AZ	ZIP		····
PHONE # 818 - 1	42 5448				
SEND RECEIPT TO Abov	ve address				
[]	er (include Name and M			•	
	and the maine and the	alling Address);			
·	· · · · · · · · · · · · · · · · · · ·				
. <b>P</b> rotection, burning	······	· · · · · · · · · · · · · · · · · · ·			
		· · · · · · · · · · · · · · · · · · ·			
AMC NUMBER					
AMC+12320	CLAIM/SITE	SECE MINT			
1110110200	- <u>////////////////////////////////////</u>	J <del>BCD</del> MUM	-5		
	·····		<u> </u>		
······································		· · ·			
•		DATE STAMP			GO
# of Claim/Sit	e		PHO	2016	M
x 1000 155.00 Each			HOENIX.	AUG	ARE
\$ 90 <sup>00</sup> Total Charged	d(INITIALS)		Х. A	5	
1			RIZ	⋗	NEO NEO
RECEIPT #			UN0	A 8 5	OFFICE
Kan thomas is					Ĕ
Trans # 37247 update Frans wh	42				
update Trans wh	encesup				·
	***** FOR OFFICIAL				
DATE	INITIALS	VERIFIED			

.

\_•

United States Department of the Interior					
<b>Bureau of Land Management</b>					
DIV OF LANDS, MINRLS & ENERGY					
ONE N CENTRAL AVE					
PHOENIX, AZ 85004 -4427					
Phone: 602-417-9200					

Receipt

No:

3621759

Transaction #: 3724742 Date of Transaction: 08/04/2016

**CUSTOMER:** 

MICHAEL SMITH 5348 E DECATUR ST MESA,AZ 85205-6504 US

LINE #	QTY	DESCRIPTION	REMARKS	UNIT PRICE	TOTAL
1	1.00	INTERPORT AND A DATE V / MALANDARY F 1 ATAA	2017 WAIVER/9 & 2016 AFFADAVIT/9	- n/a -	90.00
			TOTA	L:	\$90.00

	PAYMENT INFORMATION							
NOTE: It	tems will appear on o	credit card statement as "Bureau of Land	Mgmt CO".					
1	AMOUNT:	90.00	POSTMARKED:	N/A				
	TYPE:	CREDIT CARD	RECEIVED:	08/05/2016				
		SMITH, MICHAEL 5348 E DECATUR ST MESA AZ 85205-6504 US						
		XXXXXXXXXXXX1105	AUTH CODE:	070112				
	NAME ON CARD:	MICHAEL R SMITH						
	EXPIRES:	07/2019						
	SIGNATURE:		·····					

#### REMARKS

This receipt was generated by the automated BLM Collections and Billing System and is a paper representation of a portion of the official electronic record contained therein.

10. TROY The owner(s) (claimants) MICHAEL R. SMIT 5348 E. DECATUR	(Owner's Name - Please Print)	Mesa	with (Ow	ner's Signature) AZ	85205
The owner(s) (claimants)	Н	Must	meth	~	
	of the above mining claims and sites are				and an independent of the second s
10. TROY			420271	D N	0
			412566	<u>2</u>	9 <mark>0</mark> 1
9. BIG STRIKE	MONSTER #4		414064		
8. THREE METAL			414063	<u> </u>	STA
7. THREE METAL			414062	E NG	RE
6. THREE METAL			412568		3
5. THREE METAL	A set of the set of th		421120		529
4. GOLDEN ARRO			416187		
- Andrew and the second s				291.2	
			412320		. k
			BLM R	ECORDATION SE	RIAL NUMBER
<ol> <li>The undersigned und a notice of intent to 1</li> <li>The undersigned und intent to hold for the</li> <li>The undersigned und document with the B</li> <li>The mining claims, r</li> <li>GOLDEN ARRO</li> <li>GOLDEN ARRO</li> <li>GOLDEN ARRO</li> </ol>	derstand that if the assessment work obligation ha hold reciting this condition must be recorded by th derstand that mill and tunnel sites may also be list se sites is required to be filed with the BLM by th derstand and acknowledge that pursuant to 43 U.S BLM may result in a fine of up to \$250,000, a prise mill or tunnel sites for which this waiver from pay CLAIM OR SITE NAME DWHEAD #1 DWHEAD #2 DWHEAD #3	s not yet come due under be December 30th following ed on this waiver and be v the December 30th following C. 1212 and 18 U.S.C. 10	(BLM) by the Decer 30 U.S.C. 28 (for those ing the filing of this we valued from payment ag the filing of this we bolt, the filing of this we bolt, the filing or recor- years, or both. fees is requested are: BLM R 412320 412567 416187	mber 30th following t se claims in their first aiver. 4 of the maintenance fe aiver. rding of a false, fictiti	he filing of this waiver. assessment year only), $2^{10}  0, 9^{1}$ we, and that a notice of ous, or fraudulent
<ol> <li>The undersigned and of America on Septe</li> <li>The undersigned has</li> </ol>	ve performed the assessment work required by law	ums, mill, or tunnel sites		ed on Federal lands in	21/20 the United States 14062
	MAINTENANCE FEE WAIVER CE SEE INSTRUCTIONS ON I		Aller	OMB NO	1004-0114 stober 31, 2016
(October 2013)	DEPARTMENT OF THE INT BUREAU OF LAND MANAG	EMENT [296]	1.000	(applied to the second s	112320 112566
Form 3830-2	1 PET TOW TO A DURING THE ALL AND A DURING THE PET TOWN	1000		1	112560

DOUGLAS L. DALMOLIN Dil ATal (Owner's Name - Please Print) (Owner's Signature) 87 ELTON JONES RANCH RD. GLOBE C.C. rp 8 AZ 85501 (Owner's Mailing Address) (City) (State) (Zip Code) EV:

RECEIVED BLM AZ STATE OFFICE 2015 AUG 17 A 9:25 PHOENIX, ARIZONA \*

Form 3830-4	OMB NO.: 1004-0114
(October 2013)	Expires: October 31, 2016
BUREAU OF LAND MANAGEMENT	41 2320
AFFIDAVIT OF ANNUAL ASSESSMENT WC	41 2566
WHEN RECORDED, MAIL DOCUMENT TO:         NAME:       MICHAEL R. SMITH         ADDRESS:       5348 E. DECATUR ST.         CITY, STATE, ZIP:       MESA, AZ. 85205	416185 421120 414062 420271 50R COUNTY RECORDER'S USE

No. of Claims 10

x \$10/claim

Total due BLM \$ \$ 100.00

#### TO ALL WHOM IT MAY CONCERN:

1. The undersigned certifies that at least \$100 per claim was expended for development, labor and improvements, or equivalent value added, as the annual assessment work for the assessment year ending September 1, 2015 for the following contiguous unpatented mining claim(s), located in the County of PINAL in the State of ARIZONA

BLM Serial No.	Name of Claim	Tp Exa	Rg mple: 13N	Sec 5E 14 M	Mer IDM	County Recordation Book and Page No.	Date
412230-	GOLDEN ARROWHEAD # 1	<b>2S</b>	11E	33		FEE # 2013-010419	2-6-13
412567	GOLDEN ARROWHEAD # 2	2S	11E	28&33		FEE # 2013-010418	2-6-13
416187	GOLDEN ARROWHEAD #3	2S	11E	33		FEE # 2012-058275	7-10-12
421120	GOLDEN ARROWHEAD #4	2S	11E	33		NOT AVAILVABLE	2-7-13
412568	THREE METAL MONSTER#1	2S	11E	34		FEE # 2011-100060	12-13-11
414062	THREE METAL MONSTER#2	2S	11E	34		FEE # 2012-015862	2-28-12
414063	THREE METAL MONSTER#3	2S	11E	34		FEE # 2012-014863	2-28-12
414064	THREE METAL MONSTER#4	2S	11E	34&33		FEE # 2012-015864	2-28-12
412566	BIG STRIKE	. 25	11E	27		FEE # 2011-100058	12-13-11
420271	TROY # 1	2S <sup>V</sup>	NOTER	33	<del>0Hd -</del>	FEE # 2012-107546	12-14-12

SC :P A FI OUA 2105

RECEIVED

E 33683

Rivin

(Continued on page 2)

2. Type of labor and improvements (specify what was done and give the total value for that labor and improvement to show at least \$100 for each claim). If a geological, geochemical, or geophysical survey was performed, as per 30 U.S.C. 28-1, reference the title of the report of survey, give cost and date of the survey and report, and indicate it was filed with the County Recorder:

, Description of Work Performed	Value of Work Performed	Date Work Was Performed
MILLEMALS L ROAD WORK NAINTENANCE	\$ 300.00	2-16-15
MINE///ACL ROAD WORK / //	\$ 500.00	4-12-15
RENTBUILDOZER	\$ 500.00	6-6-15
ENISHER E- DUINGCLAIM MARICES	\$ 1,000.00	6-13-15
RUTO HAMMER Chip SAMPLES	\$ 2000.00	All YEAR

3. Name and mailing address of each person who performed the labor and improvements:

<b>Name (please print)</b> MICHAEL R. SMITHJ	Current Mailing Address (please print) 5348 E. DECATUR ST. MESA, AZ 85205			
DOUGLAS L. DALMOLIN	87 JONES RANCH RD. GLOBE, AZ 85501			
	· ·			
· · · · · · · · · · · · · · · · · · ·				

4. Name and mailing address of each person who holds and claims the subject mining claim(s) for the valuable minerals contained therein. Be sure to indicate if there is a change of address:

Name (please print) MICHAEL R. SMITH	Current Mailing Address (please print) 5348 E. DECATUR ST. MESA, AZ 85205
DOUGLAS L. DALMOLIN	87 JONES RANCH RD. GLOBE, AZ 85501
THREE METAL MINING CO.	5348 E. DECATUR ST. MESA, AZ. 85205
THOMAS K. BAKER	2724 W. WARNER RD. CHANDLER, AZ. 85524
· .	
	PHOENIX, ARIZONA

(Form 3830-4, page 2)

markings sufficient to appropriately designate the corner of the claim to which it pertains and the name of the claim(s).

I hereby certify under penalty of perjury under foregoing statements are true and correct: MALING (Signature of person responsible for above statements)	Date: 8-17-15
Title 18 U.S.C. 1001 and 43 U.S.C. 1212 make it a crime f agency of the United States any false, fictitious or fraudulen	for any person knowingly and willfully to make to any department or at statements or representations as to any matter within its jurisdiction.
No	otary Block
SUBSCRIBED AND SWORN TO before me, this	7th day of <u>august</u> 20 <u>15</u>
By:(Signature of Affiant)	CARRIE EISS
Title:	Notary Public - Arizona

#### INSTRUCTIONS

10/1/18

- This is an optional form that may be used to satisfy the requirements for the Bureau of Land Management (BLM) under the provisions of 43 U.S.C. §1744 and 30 U.S.C. §28-28d and the regulations thereunder (43 CFR part 3835). Since local and State laws may vary, you should contact your local and State agencies where the claims are located to ensure all applicable laws and requirements are satisfied.
- 2. The claimant(s) must fill in the date in paragraph 1 for the applicable assessment year and the county and state where the claims are located.
- 3. All claim names, BLM serial numbers, legal descriptions, and original county recording information must be listed for the claims pertaining to this assessment notice.
- 4. The claimant(s) must complete paragraph 2 listing all labor or improvements which was performed on or did benefit the subject mining claims. The value and date of the labor or improvements must also be listed. The total amount of labor or improvements can be listed, but the total expenditure must equal at least \$100 for each claim.
- 5. The names and current mailing addresses of the person(s) performing the labor shall be listed in paragraph 3.
- 6. The name and current mailing address of each owner (claimant) of the claims shall be listed in paragraph 4. The mailing address shall be the owner's address and not the address of an agent or anyone representing the claimant. Be sure to note if there has been a change of address.
- Paragraph 5 shall be completed to show the date it was verified that all monuments required by law were properly erected, all notices were posted, and that corners were appropriately designated for all claims listed.
- 8. An exact legible reproduction or duplicate (other than microfilm or other electronic media) of this affidavit or another type of affidavit of assessment work that you file or will file in the county where each claim is located, must be filed with the BLM on or before December 30 of the cale and year in which the assessment year ends. For mill or tunnel sites, a separate notice of intent to hold must be filed with the BLM on or before December 30. Requirements for filing a notice of intent to hold can be found at 43 GFR 3835137
- 9. A processing fee of \$10 for each claim listed must be remitted to the BLM along with this or any other affidavit of assessment work.

BECEIVED

My Comm. Expires Oct 1, 2018

(Continued on page 4)

My Commission Expires:

(Form 3830-4, page 3)

United States Department of the Interior Bureau of Land Management LANDS/RECREATION & PLANNING ONE N CENTRAL AVE PHOENIX, AZ 85004 -2203 Phone: 602-417-9200

Transaction #: 3466391 Date of Transaction: 08/17/2015

# CUSTOMER:

MICHAEL SMITH 5348 E DECATUR ST MESA,AZ 85205-6504 US

LINE #	QTY	DESCRIPTION	REMARKS	UNIT PRICE	TOTAL
1	1.00		POL 2015/10 WAV	- n/a -	100.00
			TOT	AL:	\$100.00

PAYMENT INFORMATION								
NOTE: It	NOTE: Items will appear on credit card statement as "Bureau of Land Mgmt CO".							
1	AMOUNT:		POSTMARKED: N/A					
	TYPE:	CREDIT CARD	RECEIVED: 08/17/2015					
		SMITH, MICHAEL 5348 E DECATUR ST MESA AZ 85205-6504 US						
	CARD NO:	XXXXXXXXXXXX0348	AUTH CODE: AOR327					
	NAME ON CARD:	MICHAEL SMITH						
	EXPIRES:	08/2016						
	SIGNATURE:							

#### REMARKS

This receipt was generated by the automated BLM Collections and Billing System and is a paper representation of a portion of the official electronic record contained therein.

http://ilmnirm0ap301/cgibin/cbsp/zorder

Receipt

No:

3368295

8/17/2015

Rin

11/12/14, Cor ected	77 Ame 420271 412320
MIRL -	412320
UNITED STATES	Z/ Amc 420211 412566
Form 3830-2 DEPARTMENT OF THE INTERIOR	
(October 2013) BUREAU OF LAND MANAGEMEN	FUKM APPROVED
MAINTENANCE FEE WAIVER CERTIFI	CATION AMC 42120 OMB NO. 1004-0114 Expires: October 31, 2016
SEE INSTRUCTIONS ON PAGE	2 47200 412000
<ol> <li>The undersigned index the an annualit of assessment work with the Bureau of</li> <li>The undersigned understand that if the assessment work obligation has not ye a notice of intent to hold reciting this condition must be recorded by the Dece</li> </ol>	ill, or tunnel sites located and maintained on Federal lands in the United States the mining claim listed prior to filing this waiver and understand that by filing this form, Land Management (BLM) by the December 30th following the filing of this waiver. te come due under 30 U.S.C. 28 (for those claims in their first assessment year only), mber 30th following the filing of this waiver. is waiver and be waived from payment of the maintenance fee, and that a notice of mber 30th following the filing of this waiver. 2 and 18 U.S.C. 1001, the filing or recording of a false, fictitious, or fraudulent not to exceed five years or both
CLAIM OR SITE NAME	BLM RECORDATION SERIAL NUMBER
1. GOLDEN ARROWHEAD #1 247 - +ik	1 1 com 410000 H10 200 A
2. GOLDEN ARROWHEAD #2	412567 Miles Miles Miles
3. GOLDEN ARROWHEAD #3	416187
4. GOLDEN ARROWHEAD #4	421120
5. THREE METAL MONSTER #1	412568
6. THREE METAL MONSTER #2	
7. THREE METAL MONSTER #3	414063
8. THREE METAL MONSTER #4	<u> </u>
9. BIG STRIKE	
10. TROY #1	
The owner(s) (claimants) of the above mining claims and sites are:	
MICHAEL R. SMITH	Moleullun D 3 FF
(Owner's Name - Please Print) 5348 E. DECATUR ST.	MESA, AZ. AZ 85205
(Owner's Mailing Address)	(Ciry) (State) (Zip Code)
THREE METAL MINING COMPANY	Minton DARTWERShi
(Owner's Name - Please Print) 5348 E. DECATUR ST.	MESA AZ 85205
(Owner's Mailing Address)	(City) (State) (Zip Code)
THOMAS K. BAKER	CU-OWNER PARTNERShip
(Owner's Name - Please Print) 2724 W. WARNER RD.	(Owner's Signature) CHANDLER AZ 85224
(Owner's Mailing Address)	(City) (State) (Zip Codc)
(Owner's Mailing Address) 10-16-2014 DOUGLAS L. DALMOLIN Address Updated per POL ATTACH	DL Dalmolz =
(Owner's Name - Please Print) 37 ELTON JONES RANCH RD. address Notes Data Flor	(Owner's Signature) GLOBE AZ 85501
(Owner's Mailing Address)	(City) (State) (Zip Code)
WVR CORRECTED. PB	SEP 15 2014

£.,

(Owner's Name - Please Print)	(Owner's Signature)
(Owner's Mailing Address)	(City) (State) (Zip Code)
	(Owner's Signature)
(Owner's Name - Please Print)	
(Owner's Mailing Address)	(City) (State) (Zip Code)
(Owner's Name - Please Print)	
(Owner's Mailing Address)	(City) (State) (ZiptCode)
(Owner's Name - Please Print)	(Owner's Signiture)
(Owner's Mailing Address)	(City) (State) (Zip Code)

18 U.S.C. 1001 and 43 U.S.C. 1212 make it a crime for any person knowingly and willfully to make to any department or agency of the false, fictitious or fraudulent statements or representations as to any matter within its jurisdiction.

#### INSTRUCTIONS

1. This certification is made under the provisions of 43 U.S.C. § 1744 and 30 U.S.C. §28-28k and the regulations thereunder (43 CFR Part 3830).

2. The claimant(s) must fill in the dates in paragraph 1 for the beginning and ending of the assessment year for which this waiver is sought.

3. The claimant(s) must fill in the date in paragraph 2 for the beginning of the assessment year for which this waiver is sought.

4. All claim and site names and BLM serial numbers must be listed for the mining claims, mill sites, and tunnel sites for which the waiver is sought.

- 5. All owners of the mining claims, mill sites, and tunnel sites and their addresses must be given. This waiver form must be signed by all the claimants or their designated agent, in original form. If an agent is designated, a notarized designation of 6. agent, signed by all of the claimants with proper address given, must be submitted with this waiver.
- 7. This form must be filed no later than September 1st for the upcoming assessment year in the BLM State Office where the mining claims or sites are recorded, or the waiver cannot be granted by the BLM. (Example: To obtain a waiver for the assessment year 2012, which begins on September 1, 2011, you must qualify for and file for a waiver no later than September 1, 2011, in the proper BLM State Office.)
- 8. For all mining claims which require assessment work, you must record an affidavit of labor on or before the December 30th immediately following the filing of this waiver. For all other mining claims or sites waived, you must record a notice of intent to hold on or before the December 30th immediately
- following the filing of this waiver. 9. Mill and tunnel sites may also be listed on this waiver and be waived from payment of the maintenance fee. A notice of intent to hold for these sites is required to be filed by the December 30th following the filing of this waiver.

FOR OFFICIAL HSEIDINLY SZYWI

PHOENIX AZ 852

12 NOV 2014 FM 9 L RECEIVED BLAN STATE OFFICE 2014 NOV 13 P2189244 OF LAND MANAGENENT PHOENIX. ANZONDORTH CENTRAL AVE. STE 800 Phy. AZ. 85004-4427

CORRETED GEDANATER Wenter Manual Manu

M. Smith 5348 E. DECATER ST. MESA, AZ, 85205

PHOENIX AZ 852 12 NOV 2014 PM 9 L BLM RECEIVED STATE OFFICE 2014 NOV 13 PZIGEAU OF LAND MANAGENENT PHOENIX. AMZONDORTH CENTRAL AVE. STE 800 Phy. AZ. 85004-4427 CORRETED GERANDER M.S.nith 5348 E. DECATAR ST. MESA, AZ, 85205

		•	•			4	123	320	
		15:	377	Amc	120271			566	
		D STATES			RA			185	
Form 3830-2 (October 2013)	BUREAU OF LA	OF THE INTERIO	IR NT		en				
MA	INTENANCE FEE V	VAIVER CERTIF	ICATION	Awar Un	lund		I APPR( JO. 100-		
		TIONS ON PAGE		111.0-16	1120			31, 2016	
					4	F.J.J.F.C	) 건	1213	
<ol> <li>This small miner waiver is fill</li> <li>The undersigned and all relate of America on September 1, 2</li> <li>The undersigned have perform the undersigned must file an a</li> <li>The undersigned understand to a notice of intent to hold recit</li> <li>The undersigned understand to intent to hold for these sites is</li> <li>The undersigned understand a document with the BLM may</li> <li>The mining claims, mill or tur</li> </ol>	ed parties owned ten or fe 2014	wer mining claims, s required by law for e- ork with the Bureau of k obligation has not y e recorded by the Dec nay also be listed on t the BLM by the Dect suant to 43 U.S.C. 12 250 000 a prison term	mill, or tunne ach mining cl f Land Manay yet come due : cember 30th f this waiver ar ember 30th fc .12 and 18 0.000	I sites located a laim listed prio gement (BLM) under 30 U.S.( ollowing the fi ollowing the fi bllowing the fil S.C. 1001, the	and maintained or to filing this w by the Decemb 2. 28 (for those ling of this wair rom payment of ing of this waiv filing or recordi	on Federal land vaiver and under per 30th followir claims in their f ver. f the maintenanc	rstand thang the fili irst assess c fee, and	nt by filing thi ng of this wai sment year or I that a notice	uver. nly),
	CLAIM OR SITE								
1. GOLDEN ARROWHEA			<u></u>			CORDATION	SERIAI	NUMBER	<u>t</u>
2. GOLDEN ARROWHEA		247-+1	He of s			12320		Iliarre	ect !
3. GOLDEN ARROWHEA					12567			·····	
4. GOLDEN ARROWHEA		-	1 <u>.</u>		16187				
5. THREE METAL MONS			$\leq$		21120			· ·····	
6. THREE METAL MONS		f <u>x</u>	<u>11</u> 		12568		<u> </u>	1 2	
7. THREE METAL MONS		0	K		14062	······			یک ح <u>ج</u>
8. THREE METAL MONS		01			14063				
9. BIG STRIKE	1ER #4	01-	<u>1</u>		14064	·····	<u> </u>	< 2	
10. TROY #1	<u> </u>	·\	1. 		2566		<u>–</u> –– Р	, , ,	
		<u> </u>	<u> </u>	42	20271 A		<u> </u>	<u>i</u>	
The owner(s) (claimants) of the ab	oove mining claims and si	tes are:		/	<u> </u>		NP	ξ. ω	FIC
MICHAEL R. SMITH			-	<i>f=f=</i>				ہے	- m
			-1/	den	Qu	~~~~~~~~~~~~~~~~~~~~~~~~~~~~~~~~~~~~~~~			
5348 E. DECATUR ST.	's Name - Please Print)		1/50	. –	(Owne	er's Signature)			
· · · · · · · · · · · · · · · · · · ·	er's Mailing Address)		MESA		(2)	A	Z (	85205	
(Owne	er s Maning Address)			(City)	//n	(St	atc)	(Zip Code)	J
THREE METAL MINING C	OMPANY		The		$V \parallel_{\sim}$	A Design of the second s			
(Owner'	's Name - Please Print)		-4-	Lonne	Cowne (Owne	r's Signature)	· · · ·	<u> </u>	
5348 E. DECATUR ST.			MESA		(0	AZ	ΖE	5205	
(Owne	er's Mailing Address)			(City)	)	(Sti		(Zip Code)	
THOMAS K. BAKER			T	m	the second	Rad			
	's Name - Please Print)				(Owner	r's Signature)	0		
2724 W. WARNER RD.			CHAN	DLER		Â	Z 8	35224	
	T's Mailing Address) 10 - 16 - 201	14 per por ATTACH	teg.	(City)		(Sta	itc)	(Zip Codc)	
DOUGLAS L. DALMOLIN		per DB	dT.	トレ	talm	olm			
(Owner'	s Name - Please Print)	<b>\</b> - \			(Owner	r's Signature)	<b>*</b>		
		1		-			, .	CEO4	
B7 ELTON JONES RANCH	TRID. ucit ress pol-	2 Dala Flori	GLOBE		Provent Prover Provent	AZ		5501	

.

(Owner's Name - Please Print)	(Ow	ner's Signature)	
(Owner's Mailing Address)	(City)	(State)	(Zip Code)
(Owner's Name - Please Print)	(Own	ner's Signature)	
(Owner's Mailing Address)	(City)	(State)	(Zip Code)
(Owner's Name - Please Print)	(Own	ner's Signature)	
(Owner's Mailing Address)	(City)	(State)	(Zip Code)
(Owner's Name - Please Print)		ner's Signature)	
(Owner's Mailing Address)	(City)	(State)	(Zip Code)

18 U.S.C. 1001 and 43 U.S.C. 1212 make it a crime for any person knowingly and willfully to make to any department or agency of the United States any false, fictitious or fraudulent statements or representations as to any matter within its jurisdiction.

#### **INSTRUCTIONS**

- 1. This certification is made under the provisions of 43 U.S.C. § 1744 and 30 U.S.C. §28-28k and the regulations thereunder (43 CFR Part 3830).
- 2. The claimant(s) must fill in the dates in paragraph 1 for the beginning and ending of the assessment year for which this waiver is sought.
- 3. The claimant(s) must fill in the date in paragraph 2 for the beginning of the assessment year for which this waiver is sought.
- 4. All claim and site names and BLM serial numbers must be listed for the mining claims, mill sites, and tunnel sites for which the waiver is sought.
- 5. All owners of the mining claims, mill sites, and tunnel sites and their addresses must be given.
- 6. This waiver form must be signed by all the claimants or their designated agent, in original form. If an agent is designated, a notarized designation of agent, signed by all of the claimants with proper address given, must be submitted with this waiver.
- 7. This form must be filed no later than September 1st for the upcoming assessment year in the BLM State Office where the mining claims or sites are recorded, or the waiver cannot be granted by the BLM. (Example: To obtain a waiver for the assessment year 2012, which begins on September 1, 2011, you must qualify for and file for a waiver no later than September 1, 2011, in the proper BLM State Office.)

8. For all mining claims which require assessment work, you must record an affidavit of labor on or before the December 30th immediately following the filing of this waiver. For all other mining claims or sites waived, you must record a notice of intent to hold on or before the December 30th immediately following the filing of this waiver.

9. Mill and tunnel sites may also be listed on this waiver and be waived from payment of the maintenance fee. A notice of intent to hold for these sites is required to be filed by the December 30th following the filing of this waiver.

FOR OFFICIAL HSEIDENLY RECEIVED OFFICE

Form 3830-4 (October 2013)

#### UNITED STATES DEPARTMENT OF THE INTERIOR BUREAU OF LAND MANAGEMENT

AFFIDAVIT OF ANNUAL ASSESSMENT WORK

412566 FORM APPROVED 414062 OMB NO.: 1004-0114 Expires: October 31, 2016416185 420271

412320

421120

WHEN RECORDED, MAIL DOCUMENT TO:

NAME: MICHAEL R. SMITH

ADDRESS: 5348 E. DECATUR ST.

CITY, STATE, ZIP: MESA, AZ. 85205

#### FOR COUNTY RECORDER'S USE

No. of Claims 10

x \$10/claim

# Total due BLM \$ 100.00 ENG Rec. 311 7586

#### TO ALL WHOM IT MAY CONCERN:

1. The undersigned certifies that at least \$100 per claim was expended for development, labor and improvements, or equivalent value added, as the annual assessment work for the assessment year ending September 1, 2014 for the following contiguous unpatented mining claim(s), located in the County of PINAL \_\_\_\_\_\_, in the State of ARIZONA

BLM Serial No.	Name of Claim	Tp Exa	Rg mple: 13	Sec N 5E 14 N	Mer IDM	County Recordation Book and Page No.	Dáte
412230	GOLDEN ARROWHEAD #1	2S	11E	33		FEE #2013-010419	the state of the s
412567	GOLDEN ARROWHEAD #2	2S	11E	28&33		FEE #2013-010418	02/062013
416187	GOLDEN ARROWHEAD #3	2S	11E	33		FEE #2012-058275	07/10/2012
421120	GOLDEN ARROWHEAD #4	2S	11E	33		NOT AVAILABLE	02/07/2013
412567	THREE METAL MONSTER	2S	11E	34		FEE #2011-100060	
414062	THREE METAL MONSTER #2	2S	11E	34	·	FEE #2012-015862	
414063	THREE METAL MONSTER #3	2S	11E	34		FEE #2012-015863	02/28/12
414064	THREE METAL MONSTER #4	2S	11E	34&33		FEE #2012-015864	
412566	BIG STRIKE	2S	11E	27		FEE #2011-100058	
420271	TROY #1	2S	11E	33			

PNTER

PHOENIX, ARIZONA

SH :1 - 62 904 107

RECEIVED RECEIVED

(Continued on page 2)

2. Type of labor and improvements (specify what was done and give the total value for that labor and improvement to show at least \$100 for each claim). If a geological, geochemical, or geophysical survey was performed, as per 30 U.S.C. 28-1, reference the title of the report of survey, give cost and date of the survey and report, and indicate it was filed with the County Recorder:

Description of Work Performed	Value of Work Performed	Date Work Was Performed
ROAD WORK	\$800.00	02/28/14
DRILLING HARD ROCK FACE	\$800.00	03/31/14
EXPLOSIVE CREW	\$1,400.00	06/03/14
DIGGING OUT FACE-BACKHOE WORK-EQUIPMENT RENTAL	\$462.72	06/04/14
	TOTAL= \$3,462.72	

3. Name and mailing address of each person who performed the labor and improvements:

Name (please print) DOUGLAS L. DALMOLIN	Current Mailing Address (please print) 787 JONES RANCH ROAD GLOBE, AZ.85501
MICHAEL R. SMITH	5348 E. DECATUR ST. MESA, AZ, 85205
ADDRESS UPDATED * ENTERED OCT 16 2014 B	

4. Name and mailing address of each person who holds and claims the subject mining claim(s) for the valuable minerals contained therein. Be sure to indicate if there is a change of address:

Name (please print) MICHAEL R. SMITH	Current Mailing Address (please print) 5348 E. DECATUR ST. MESA, AZ. 85205		
DOUGLAS L. DALMONLIN	87 JONES RANCH RD. GLOBE, AZ. 85501		
THREE METAL MINING CO.	5348 E. DECATUR ST. MESA, AZ. 85205 -	- 2	
THOMAS K. BAKER	2724 W. WARNER RD. CHANDLER, AZ 85224	1 N107	MA
		_ ខ	N7
	A	- 29	STA
		ס	TE O
	~~~~~~~~~~~~~~~~~~~~~~~~~~~~~~~~~~~~~~~		LL LL
		<u>-</u> ۴	ICE

5. The undersigned testifies that on the date of \_\_\_\_\_\_, 20\_\_\_, all monuments required by law were erected upon the subject claim(s), and all notices required by law were posted on the subject claim(s) or copies thereof were in place, and at said date, each corner monument bore or contained

(Continued on page 3)

markings sufficient to appropriately designate the corner of the claim to which it pertains and the name of the claim(s).

I hereby certify under penalty of perjury under the laws of the State of ARIZONA that the foregoing statements are true and correct: Mathematical Date: 8/29/04 (Signature of person responsible for above statement)
Title 18 U.S.C. 1001 and 43 U.S.C. 1212 make it a crime for any person knowingly and willfully to make to any department or agency of the United States any false, fictitious or fraudulent statements or representations as to any matter within its jurisdiction.
Notary Block SUBSCRIBED AND SWORN TO before me, this <u>a</u> day of <u>august</u> 20_14 By: <u>Signature of Affiant</u>
Title: NOPUM My Commission Expires: 01.31.2016 DEBRA A. BLOUGH NOTARY PUBLIC - ARIZONA MARICOPA COUNTY My Commission Expires January 31, 2016
INSTRUCTIONS

- This is an optional form that may be used to satisfy the requirements for the Bureau of Land Management (BLM) under the provisions of 43 U.S.C. §1744 and 30 U.S.C. §28-28d and the regulations thereunder (43 CFR part 3835). Since local and State laws may vary, you should contact your local and State agencies where the claims are located to ensure all applicable laws and requirements are satisfied.
- 2. The claimant(s) must fill in the date in paragraph 1 for the applicable assessment year and the county and state where the claims are located.
- 3. All claim names, BLM serial numbers, legal descriptions, and original county recording information must be listed for the claims pertaining to this assessment notice.
- 4. The claimant(s) must complete paragraph 2 listing all labor or improvements which was performed on or did benefit the subject mining claims. The value and date of the labor or improvements must also be listed. The total amount of labor or improvements can be listed, but the total expenditure must equal at least \$100 for each claim.
- 5. The names and current mailing addresses of the person(s) performing the labor shall be listed in paragraph 3.
- 6. The name and current mailing address of each owner (claimant) of the claims shall be listed in paragraph 5. mailing address shall be the owner's address and not the address of an agent or anyone representing the claimant. Be sure to note if there has been a change of address.
- 7. Paragraph 5 shall be completed to show the date it was verified that all monuments required by law were properly erected, all notices were posted, and that corners were appropriately designated for all claims listed.
- 8. An exact legible reproduction or duplicate (other than microfilm or other electronic media) of this affidavit or another type of affidavit of assessment work that you file or will file in the county where each claim is located, must be filed with the BLM on or before December 30 of the calendar year in which the assessment year ends. For mill or tunnel sites, a separate notice of intent to hold must be filed with the BLM on or before December 30. Requirements for filing a notice of intent to hold can be found at 43 CFR 3835.33.
- 9. A processing fee of \$10 for each claim listed must be remitted to the BLM along with this or any other affidavit of assessment work.

Still C PS 3UA 1101 A A A S STATE OFFICE RECEIVED

(Form 3830-4, page 3)

T D

SEP 0 2 2014

Page 1 of 1

United States Department of the Interior Bureau of Land Management	r Br: Rymin	Receipt
LANDS/RECREATION & PLANNING ONE N CENTRAL AVE PHOENIX, AZ 85004 -2203 Phone: 602-417-9200	No:	3117586
ransaction #: 3209375 ate of Transaction: 08/29/2014		
· CUSTOM	IER:	

MICHAEL SMITH 5348 E DECATUR ST MESA,AZ 85205-6504 US

LINE #	QTY	DESCRIPTION	REMARKS	UNIT PRICE	TOTAL
1	1.00		2015 WAIV & 2014 POL (10)	- n/a -	100.00
		· · · · · · · · · · · · · · · · · · ·	TOTA	AL:	\$100.00

	· · · · · · · · · · · · · · · · · · ·	PAYMENT INFORMATION	٧	
1	AMOUNT:	100.00	POSTMARKED:	N/A
	TYPE:	CASH	RECEIVED:	08/29/2014
	5	SMITH, MICHAEL 5348 E DECATUR ST		
		MESA AZ 85205-6504 US		

REMARKS

This receipt was generated by the automated BLM Collections and Billing System and is a paper representation of a portion of the official electronic record contained therein.

# **Customer Name Update Screen**

System ID:MC	
Name: DALMOLIN DOUGLAS L	Lookup
Proprietor #: 2340641	Renumber To:
Category: P - PRIVATE	
Address: 87 JONES RANCH RD	
	RES'S UPDATED
City: GLOBE ENT	ERED OCT 16 2014
State: AZ	PB
Zip: 855011488	
☐ UNDELIVERABLE	
Email:	
	nde DataFlux
Save Save/Cver	nce Jana-lux
Delete	number

Customer details successfully saved for Customer Id 2340641

Run Date/Time	: 10/16/	2014 09:10 AN	MINING ( IVE) Serial R			•	Page 1 o
01 05-10-1872 Case Type 3 Claim Name: Commodity :	2;017STA 84101: L TROY #1	T0091;30USC26,28,34 ODE CLAIM	NTERED OCT		Total Acres 20.660	Serial Nu AMC42 Lead File AMC42	0271 Number
Case Dispos Required Mai		FIVE Fee: \$155.00	TOED OCT	forvess			
Jame & Addre		E	NTEKL Let			Int Rel	
DALMOLIN DOU SMITH MICHAN	IGLAS L	87 JONES RANCH RE 5348 E DECATUR SI		GLOBE, AZ 8550 MESA, AZ 85205		CLAIMANT CLAIMANT	
ier Twp Rng	Sec	Quadrant	District/Fie	ld Office		County	
14 0020S 01 14 0020S 01			SON FO SON FO		PINAL PINAL		
Act Date	Code	Action	Action Remar	rks		Receipt Numb	er
12/13/2012	403	LOCATION DATE					
12/13/2012	395	RECORDATION NOTICE RECD	1	,		2707734	
08/29/2014	483	SMALL MINER CERT FILED	2015				
08/29/2014	480	EVID OF ASSMT FILED	2014			3117586	
08/30/2013	483	SMALL MINER CERT FILED	2014				
12/13/2012	484	LOCATION YEAR / MAINTENA	NCE 2013;\$140			2707734	
	480	EVID OF ASSMT FILED	2013			2870059	
08/30/2013	669	LAND STATUS CHECKED					

Line Nr Remarks

#### NO WARRANTY IS MADE BY BLM FOR USE OF THE DATA FOR PURPOSES NOT INTENDED BY BLM

٩,

Run Date/Time	: 10/16	BUR	ARTMENT OF EAU OF LAND MINING C LIVE) Serial R	) MANAGEMI LAIMS			Page 9 of 10
01 05-10-1872 Case Type 38 Claim Name: Commodity : Case Disposit Required Main	84101: L TROY # tion: AC	ſIVE	Predian	AND PUL AND PUL ANIS PE MESA, AZ 85205	Total Acres 20.660	AMC Lead F	Number 120271 ile Number 120271
Name & Addres	8		chairy	2015 00		Int Rel	
SMITH MICHAEL		5348 E DECATUR S 2014 N HUNT CIR A	APT 201 -	MESA, AZ 85205 MESA, AZ 85203	-6504 -2062	CLAIMANT CLAIMANT	
Mer Twp Rng	Sec	Quadrant	District/Fiel	d Office		County	
14 00205 011 14 00205 011			SON FO SON FO		PIN PIN		
Act Date	Code	Action	Action Remark	cs		Receipt Nu	nber
12/13/2012	403	LOCATION DATE	•				
12/13/2012	395	RECORDATION NOTICE RECD	1			2707734	
08/29/2014	483	SMALL MINER CERT FILED	2015				
08/29/2014	480	EVID OF ASSMT FILED	2014			3117586	•
08/30/2013	483	SMALL MINER CERT FILED	2014	•			
12/13/2012	484	LOCATION YEAR / MAINTENA	NCE 2013;\$140			2707734	
08/30/2013	480	EVID OF ASSMT FILED	2013			2870059	
06/11/2013	669	LAND STATUS CHECKED					
12/13/2012	501	ACCT ADV IN LEAD FILE	AMC420271;		· •		

Line Nr Remarks

NO WARRANTY IS MADE BY BLM FOR USE OF THE DATA FOR PURPOSES NOT INTENDED BY BLM

Run Date/Time:	10/16/	ШREA	TMENT OF U OF LAND MINING C (E) Serial Re	MANAGE LAIMS	EMEN'		Page 1 of 10
Case Type 384	1101: L	T0091;30USC26,28,34 ODE CLAIM NARROWHEAD 1			Total Acres 20.660	Serial N AMC41	
Commodity :	. *					AMC4	
Case Dispositi	on: AC	<b>FIVE</b>					
<b>Required Maint</b>	tenance	Fee: \$155.00					
Name & Address						Int Rel	
THREE METAL M SMITH MICHAEL BAKER THOMAS	R	CO 5348 E DECATUR ST 5348 E DECATUR ST 2724 W WARNER RD		MESA, AZ 8 MESA, AZ 8 CHANDLER,		CLAIMANT CLAIMANT CLAIMANT	
Mer Twp Rng	Sec	Quadrant	District/Field	1 Office		County	
14 0020S 0110	E 033	NW TUCSON	FO		PINAL		
				•			• • • • • • • •
Act Date	403	Action LOCATION DATE	Action Remark	8		Receipt Numb	)er
09/02/2011	395		-			2468415	
11/23/2011		RECORDATION NOTICE RECD	1			2400413	
08/29/2014	483	SMALL MINER CERT FILED	2015				
08/29/2014	480	EVID OF ASSMT FILED	2014			3117586	
08/30/2013	483	SMALL MINER CERT FILED	2014				
08/30/2013	682	MAINTENANCE FEE/\$140	2013;\$140			2870538	
08/30/2013	480	EVID OF ASSMT FILED	2013			2870059	
08/29/2012	480	EVID OF ASSMT FILED	2012			2643922	
11/23/2011	484	LOCATION YEAR / MAINTENANCE	2012	al de la companya. Na serie de la companya de la company		2468415	
08/29/2014	247	FUTURE ACTION SUSPENSE	2015 WVR COR	RECTION			
07/28/2013	393	DECISION/NOTICE ISSUED	WAIVER CX -	(10+)			
02/07/2013	635	AMENDED LOCATION FILED	LLD CORRECTI	ON		2736147	
08/29/2012	486	UNACCEPTABLE WAIVER	2013				
06/05/2012	669	LAND STATUS CHECKED					
11/23/2011	501	ACCT ADV IN LEAD FILE	AMC412320;				

Line Nr Remarks

Run Date/Time: 10/16/2014 07:19 AN (L	IVE) Serial Register Pag	je		Page 2 of 1
01 05-10-1872;017STAT0091;30USC26,28,34 Case Type 384101: LODE CLAIM Claim Name: BIG STRIKE Commodity : Case Disposition: ACTIVE		Total Acres 20.660	AMC Lead	l Number C412566 File Number C412566
Required Maintenance Fee: \$155.00				
Name & Address			Int Rel	agente de la construction de la
THREE METAL MINING CO5348 E DECATUR STSMITH MICHAEL R5348 E DECATUR STBAKER THOMAS K2724 W WARNER RD	MESA, AZ 852 Mesa, Az 852 Chandler, Az	205-6504	CLAIMANT CLAIMANT CLAIMANT	
Mer Twp         Rng         Sec         Quadrant           14         0020S         0110E         027         SW         TUCS	District/Field Office		County	
14 0020S 0110E 027 SW TUCS	ON FO	PINAL		
Act Date Code Action	Action Remarks			
10/01/2011 403 LOCATION DATE			Receipt N	·
12/13/2011 395 RECORDATION NOTICE RECD	1		2481305	
08/29/2014 483 SMALL MINER CERT FILED	2015		2401303	
08/29/2014 480 EVID OF ASSMT FILED	2014			
08/30/2013 483 SMALL MINER CERT FILED	2014	a series de la companya de la compa Notas de la companya d	3117586	
08/30/2013 682 MAINTENANCE FEE/\$140	· .			
	2013;\$140		2870538	
	2013		2870059	
	2012		2643922	
12/13/2011 484 LOCATION YEAR / MAINTENANG	CE 2012		2481305	
08/29/2014 247 FUTURE ACTION SUSPENSE				
70/20/2014	2015 WVR CORRECTION			
393DECISION/NOTICE ISSUED08/29/2012486UNACCEPTABLE WAIVER	WAIVER CX - (10+)			
JOIZAIZUIZ 400 DINACCEPIADLE WAIVER	2013			No. 1 Sec. March
05/30/2012 669 LAND STATUS CHECKED				5

Line Nr Remarks

Run Date/Time	: 10/16	2014 07:20 AN	(LIVE) Serial F	Register Page			Page 3 of
Case Type 31	84101: L GOLDE	T0091;30USC26,28,34 ODE CLAIM N ARROWHEAD 2			Total Acres 20.660	AMC Lead F	Number 412567 ile Number 412566
Case Disposi	tion: AC	TIVE					an an star i star
Required Mai	ntenanc	e Fee: \$155.00					
Name & Addres	38					Int Rel	
THREE METAL SMITH MICHAE BAKER THOMAS	LR	CO 5348 E DECATU 5348 E DECATU 2724 W WARNER	JR ST	MESA, AZ 85205 MESA, AZ 85205 CHANDLER, AZ 8	5-6504	CLAIMANT CLAIMANT CLAIMANT	
Mer Twp Rng		Quadrant	District/Fie	ald Office		County	a Arristan arristan
14 0020S 011 14 0020S 011		SW NW	TUCSON FO TUCSON FO		PINAL PINAL		
Act Date	Code	Action	Action Rema	rks		Receipt Nu	mber
10/01/2011	403	LOCATION DATE		in the second	Files Periods		
12/13/2011	395	RECORDATION NOTICE R	ECD 1			2481305	
08/29/2014	483	SMALL MINER CERT FIL	ED 2015				
08/29/2014	480	EVID OF ASSMT FILED	2014		de la constructiva de la sec Casa	3117586	
08/30/2013	483	SMALL MINER CERT FIL	ED 2014				
07/24/2013	682	MAINTENANCE FEE/\$140	2013;\$140			2870538	
	480	EVID OF ASSMT FILED	2013			2870059	
08/30/2013	1. S.	EVID OF ASSMT FILED	2012			2643922	
	480					2481305	
08/29/2012	480 484	LOCATION YEAR / MAIN	TENANCE 2012				
08/29/2012 12/13/2011				ORRECTION			
08/29/2012 12/13/2011 08/29/2014	484	LOCATION YEAR / MAIN	SE 2015 WVR CO			2736147	
08/30/2013 08/29/2012 12/13/2011 08/29/2014 02/07/2013 05/30/2012	484 247	LOCATION YEAR / MAIN	SE 2015 WVR CO			2736147	

Line Nr Remarks

#### NO WARRANTY IS MADE BY BLM FOR USE OF THE DATA FOR PURPOSES NOT INTENDED BY BLM

Run Date/Time: 10/1	6/2014 07:20 AN (LI	VE) Serial Register Pa	age	Page 4 of 1
01 05-10-1872;017ST Case Type 384101: Claim Name: THRE Commodity : Case Disposition: A	E METAL MONSTER		Total Acres 20.660	Serial Number AMC412568 Lead File Number AMC412566
<b>Required Maintenan</b>	ce Fee: \$155.00	na an an Araba an Araba an Araba. An Araba an Araba an Araba an Araba an Arab		
Name & Address				Int Rel
THREE METAL MINING SMITH MICHAEL R BAKER THOMAS K	CO 5348 E DECATUR ST 5348 E DECATUR ST 2724 W WARNER RD	MESA, AZ 8 MESA, AZ 8 CHANDLER,		CLAIMANT CLAIMANT CLAIMANT
Mer Twp Rng Sec	Quadrant	District/Field Office		County
14 0020S 0110E 034	NW, SW TUCSO	N FO	PINAL	
Act Data				
Act Date Cod 10/01/2011 403	LOCATION DATE	Action Remarks		Receipt Number
12/13/2011 395	RECORDATION NOTICE RECD	1		
		en Ellen de la delatera de		2481305
08/29/2014 483	SMALL MINER CERT FILED	2015		
<b>08/29/2014</b> 480	EVID OF ASSMT FILED	2014		3117586
08/30/2013 483	SMALL MINER CERT FILED	2014		
07/24/2013 682	MAINTENANCE FEE/\$140	2013;\$140		2870538
<b>08/30/2013</b> 480	EVID OF ASSMT FILED	2013		2870059
<b>08/29/2012</b> 480	EVID OF ASSMT FILED	2012		2643922
12/13/2011 484	LOCATION YEAR / MAINTENANCH	2012	n an an Anna a Anna an Anna an	2481305
08/29/2014 247	FUTURE ACTION SUSPENSE	2015 WVR CORRECTION	A second s	
07/24/2013 393	DECISION/NOTICE ISSUED	WAIVER CX (10+)		
08/29/2012 486 05/30/2012 669	UNACCEPTABLE WAIVER	2013		
05/30/2012         669           12/13/2011         501	LAND STATUS CHECKED ACCT ADV IN LEAD FILE	3340410FCC 3550450FC0		
		AMC412566-AMC412568;		
	· .			

Line Nr Remarks

NO WARRANTY IS MADE BY BLM FOR USE OF THE DATA FOR PURPOSES NOT INTENDED BY BLM

Run Date/Time:	<u>10/16/</u>	2014 07:20 AN (LIN	/E) Serial Reg	ister Page	)		Page 5 of 10
01 05-10-1872;017STAT0091;30USC26,28,34 Case Type 384101: LODE CLAIM Claim Name: THREE METAL MONSTER2 Commodity :		ODE CLAIM METAL MONSTER2		Total Acres 20.660		AMC4 Lead Fi	Number 14062 le Number 14062
Case Dispositio Required Mainte				1		an she an	
Name & Address	manue	ree. \$199.00					
SMITH MICHAEL H		5348 E DECATUR ST				Int Rel	· · · · · · · · · · · · · · · · · · ·
BAKER THOMAS K		2724 W WARNER RD		SA, AZ 8520. ANDLER, AZ		CLAIMANT CLAIMANT	
Mer Twp Rng S		Quadrant	District/Field O	ffice		County	•
14 00205 0110E	034	NE, NW, SW TUCSON	FO		PINAL		· · · ·
Act Date	Code	Action	Behien Demostra	•			
· · · ·	403	LOCATION DATE	Action Remarks		·	Receipt Num	ber
02/24/2012	395	RECORDATION NOTICE RECD	1			2521442	•
08/29/2014	483	SMALL MINER CERT FILED	2015			2321442	
	480	EVID OF ASSMT FILED	2014			3117586	
08/30/2013	483	SMALL MINER CERT FILED	2014			211/280	
08/30/2013	682	MAINTENANCE FEE/\$140	2013;\$140			2870538	
08/30/2013	480	EVID OF ASSMT FILED	2013			2870059	
08/29/2012	480	EVID OF ASSMT FILED	2012			2643922	
02/24/2012	484	LOCATION YEAR / MAINTENANCE	2012			2521442	
08/29/2014	247	FUTURE ACTION SUSPENSE	2015 WVR CORRECT	FION			
07/24/2013	393	DECISION/NOTICE ISSUED	WAIVER CX - (10-	+)			
08/29/2012	486	UNACCEPTABLE WAIVER	2013				
06/19/2012	669	LAND STATUS CHECKED					
02/24/2012	501	ACCT ADV IN LEAD FILE	AMC414062-AMC414	1064;		•	

Line Nr Remarks

Run Date/Time:	10/16/	2014 07:20 AN	MINING (LIVE) Serial F				Page 6 of 1
Case Type 384	4101: L THREE I	IETAL MONSTER3			otal Acres 20.660	AMC Lead F	Number 414063 Tile Number 414062
Required Main						n in the second	
Name & Address	3					Int Rel	Same Same
SMITH MICHAEL BAKER THOMAS		5348 E DECAT 2724 W WARNE		MESA, AZ 85205- CHANDLER, AZ 85		CLAIMANT CLAIMANT	
Mer Twp Rng		Quadrant	District/Fie	ald Office	PINAL	County	an an an Angeler an Angeler An an
14 0020s 0110	)E-034	SW	TUCSON FO		PINAL		
Act Date	Code	Action	Action Rema	rks		Receipt Nu	unber
	0000						
01/01/2012	403	LOCATION DATE		• :	· · · · ·		
01/01/2012	403 395	LOCATION DATE RECORDATION NOTICE 1	RECD 1		· · · · · · · · · · · · · · · · · · ·	2521442	
02/24/2012	395	RECORDATION NOTICE 1				2521442	
02/24/2012 08/29/2014	395 483	RECORDATION NOTICE I SMALL MINER CERT FII				2521442 3117586	
02/24/2012 08/29/2014 08/29/2014	395 483 480	RECORDATION NOTICE I SMALL MINER CERT FII EVID OF ASSMT FILED	LED 2015 2014				
02/24/2012 08/29/2014 08/29/2014 08/30/2013	395 483 480 483	RECORDATION NOTICE I SMALL MINER CERT FII EVID OF ASSMT FILED SMALL MINER CERT FII	LED 2015 2014 LED 2014				
02/24/2012 08/29/2014 08/29/2014 08/30/2013 08/30/2013	395 483 480	RECORDATION NOTICE I SMALL MINER CERT FII EVID OF ASSMT FILED	LED 2015 2014 LED 2014			3117586	
02/24/2012 08/29/2014 08/29/2014 08/30/2013 08/30/2013 08/30/2013	395 483 480 483 682	RECORDATION NOTICE I SMALL MINER CERT FIL EVID OF ASSMT FILED SMALL MINER CERT FIL MAINTENANCE FEE/\$140	LED 2015 2014 LED 2014 D 2013;\$140			3117586 2870538	
02/24/2012 08/29/2014 08/29/2014 08/30/2013 08/30/2013	395 483 480 483 682 480	RECORDATION NOTICE I SMALL MINER CERT FII EVID OF ASSMT FILED SMALL MINER CERT FII MAINTENANCE FEE/\$140 EVID OF ASSMT FILED	LED 2015 2014 LED 2014 0 2013;\$140 2013 2012			3117586 2870538 2870059	
02/24/2012 08/29/2014 08/29/2014 08/30/2013 08/30/2013 08/30/2013 08/29/2012 02/24/2012	395 483 480 483 682 480 480	RECORDATION NOTICE I SMALL MINER CERT FII EVID OF ASSMT FILED SMALL MINER CERT FII MAINTENANCE FEE/\$140 EVID OF ASSMT FILED EVID OF ASSMT FILED	LED 2015 2014 LED 2014 0 2013;\$140 2013 2012 NTENANCE 2012	- (10+)		3117586 2870538 2870059 2643922	
02/24/2012 08/29/2014 08/29/2014 08/30/2013 08/30/2013 08/30/2013 08/29/2012 02/24/2012	395 483 480 483 682 480 480 480 484	RECORDATION NOTICE I SMALL MINER CERT FII EVID OF ASSMT FILED SMALL MINER CERT FII MAINTENANCE FEE/\$140 EVID OF ASSMT FILED EVID OF ASSMT FILED LOCATION YEAR / MAIN	LED 2015 2014 LED 2014 0 2013;\$140 2013 2012 NTENANCE 2012	- (10+)		3117586 2870538 2870059 2643922	
02/24/2012 08/29/2014 08/29/2014 08/30/2013 08/30/2013 08/30/2013 08/29/2012 02/24/2012	395 483 480 483 682 480 480 480 484	RECORDATION NOTICE I SMALL MINER CERT FII EVID OF ASSMT FILED SMALL MINER CERT FII MAINTENANCE FEE/\$140 EVID OF ASSMT FILED EVID OF ASSMT FILED LOCATION YEAR / MAIN	LED 2015 2014 LED 2014 0 2013;\$140 2013 2012 NTENANCE 2012 UED WAIVER CX	- (10+)		3117586 2870538 2870059 2643922	

Line Nr Remarks

NO WARRANTY IS MADE BY BLM FOR USE OF THE DATA FOR PURPOSES NOT INTENDED BY BLM

# DEPARTMENT OF THE INTERIO **MINING CLAIMS**

Run Date/Time: 10/16/2014 07:20 AN

# (LIVE) Serial Register Page

## 01 05-10-1872;017STAT0091;30USC26,28,34 Case Type 384101: LODE CLAIM Claim Name: THREE METAL MONSTER4 **Commodity** :

**Case Disposition: ACTIVE** 

### Required Maintenance Fee: \$155.00

#### Name & Address

Name & Ad	ldress					Int Rel
SMITH MIC BAKER THO		5348 E DECATUR S 2724 W WARNER RD		SA, AZ 85205-65 ANDLER, AZ 8522		CLAIMANT CLAIMANT
der Twp		Quadrant	District/Field Of	fice		County
14 0020s 14 0020s	0110E 033 0110E 034		SON FO SON FO	· · ·	PINAL PINAL	
Act Date	Code	Action	Action Remarks			Receipt Number
1/01/2012	403	LOCATION DATE				
2/24/2012	395	RECORDATION NOTICE RECD	1			2521442
8/29/2014	483	SMALL MINER CERT FILED	2015			
8/29/2014	480	EVID OF ASSMT FILED	2014			3117586
8/30/2013	483	SMALL MINER CERT FILED	2014			
8/30/2013	682	MAINTENANCE FEE/\$140	2013;\$140			2870538
8/30/2013	480	EVID OF ASSMT FILED	2013			2870059
8/29/2012	480	EVID OF ASSMT FILED	2012			2643922
2/24/2012	484	LOCATION YEAR / MAINTENAN	NCE 2012	· .	•	2521442
7/24/2013	393	DECISION/NOTICE ISSUED	WAIVER CX - (10+	<b>)</b>		
8/29/2012	486	UNACCEPTABLE WAIVER	2013	•		
6/19/2012	669	LAND STATUS CHECKED				
2/24/2012	501	ACCT ADV IN LEAD FILE	AMC414062-AMC414	064;		

Line Nr Remarks

Page 7 of 1( **Serial Number** 

20.660

**Total Acres** 

#### AMC414064 Lead File Number AMC414062

NO WARRANTY IS MADE BY BLM FOR USE OF THE DATA FOR PURPOSES NOT INTENDED BY BLM

			MINING CLAIMS				
Run Date/Time:	10/16/2	2014 07:20 AN (LIVE	<u>E) Serial Register F</u>	Page 8 of 10			
01 05-10-1872;017STAT0091;30USC26,28,34 Case Type 384101: LODE CLAIM Claim Name: GOLDEN ARROWHEAD 3 Commodity : Case Disposition: ACTIVE				Total Acres 20.660	Serial Number AMC416187 Lead File Number AMC416185		
<b>Required Mainte</b>	enance	Fee: \$155.00			a shekara ka		
			•		Int Rel		
Name & Address THREE METAL MIL SMITH MICHAEL 1 BAKER THOMAS K	R	O 5348 E DECATUR ST 5348 E DECATUR ST 2724 W WARNER RD	MESA, AZ	85205-6504 85205-6504 , Az 85224-1649	CLAIMANT CLAIMANT CLAIMANT		
Mer Twp Rng S	Bec	Quadrant I	)istrict/Field Office	·	County		
14 0020S 0110E	033	NW TUCSON	FO	PINAL			
Act Date	Code	Action	Action Remarks		Receipt Nu	mber	
04/04/2012	403	LOCATION DATE			1 1	1	
06/04/2012	395	RECORDATION NOTICE RECD	1		2582953		
08/29/2014	483	SMALL MINER CERT FILED	2015		•		
08/29/2014	480	EVID OF ASSMT FILED	2014		3117586		
08/30/2013	483	SMALL MINER CERT FILED	2014				
08/30/2013	682	MAINTENANCE FEE/\$140	2013;\$140	•	2870538		
08/30/2013	480	EVID OF ASSMT FILED	2013		2870059		
08/29/2012	480	EVID OF ASSMT FILED	2012		2643922		
06/04/2012	484	LOCATION YEAR / MAINTENANCE	2012		2582953		
08/29/2014	247	FUTURE ACTION SUSPENSE	2015 WVR CORRECTION		•		
07/24/2013	393	DECISION/NOTICE ISSUED	WAIVER CX - (10+)	• • • • • •	r.		
08/29/2012	486	UNACCEPTABLE WAIVER	2013				
07/10/2012	669	LAND STATUS CHECKED					
06/04/2012	501	ACCT ADV IN LEAD FILE	AMC416185-AMC416187;				

\_\_DEPARTMENT OF THE INTERION

Line Nr Remarks

	•		-PEPAF UREA	RTMENT OI U OF LANI MINING	F THE INTERIO D MANAGEME CLAIMS				
Run Date/Time	<b>∋: 10/1</b> 6	/2014 07:20 AN	LIV		Register Page				Page 10 of 10
Case Type 3	84101: 1 GOLDE	N ARROWHEAD #4	,34			Total Acres 20.660		Serial N AMC42 Lead Fil AMC42	lumber 21120 e Number
<b>Required Mai</b>	ntenanc	e Fee: \$155.00		•				•	
Name & Addres	38		•			1 - 1	In	t Rel	
SMITH MICHAE	LR	· 5348 E DI	CATUR ST		MESA, AZ 85205	-6504	CI	LAIMANT	
Mer Twp Rng	Sec	Quadrant		District/Fiel	ld Office		Count	cv	
14 0020S 011	OE 033	NW	TUCSON			PIN	VAL	<u>.</u>	
Act Date	Code	Action		Action Remar	ks		Re	ceipt Numb	ber
12/01/2012	403	LOCATION DATE							
02/07/2013	395	RECORDATION NOTIO	CE RECD	1			27	36147	
08/29/2014	483	SMALL MINER CERT	FILED	2015					
08/29/2014	480	EVID OF ASSMT FIL	ED	2014			31	17586	
08/30/2013	483	SMALL MINER CERT	FILED	2014					
02/07/2013	484	LOCATION YEAR / M	AINTENANCE	2013;\$140 ·			27	36147	and the second
08/30/2013	480	EVID OF ASSMT FII	ED	2013			28	70059	
06/14/2013	669	LAND STATUS CHECK	ΈD						
02/07/2013	501	ACCT ADV IN LEAD	FILE	AMC421120;					

Line Nr Remarks

\$1994 ( HA - Sy Roya

AMC412320, AMC412566, AMC41:

# UEPARTMENT OF THE INTERIOR BUREAU OF LAND MANAGEMENT MINING CLAIMS (LIVE) Serial Register Page

RunDate/Time: 10/16/14 07:19 AM

**Total Rows Returned: 10** 

Limit Criteria:

Serial Number: AMC412320, AMC412566, AMC412567, AMC412568, AMC414062, AMC414063, AMC414064, AMC416187, AMC420271, AMC420120

#### NO WARRANTY IS MADE BY BLM FOR USE OF THE DATA FOR PURPOSES NOT INTENDED BY BLM

Page 1 of 1

Q

Form 3830-2 (November 2010)

### UNITED STATES DEPARTMENT OF THE INTERIOR BUREAU OF LAND MANAGEMENT

### MAINTENANCE FEE WAIVER CERTIFICATION

0

412566 416185 421120 414062 420271 FORM APPROVED OMB NO. 1004-0114 Expires: August 31, 2013

AMC 412320

### **SEE INSTRUCTIONS ON PAGE 2**

- 1. This small miner waiver is filed for the assessment year beginning on September 1, 2013 and ending on September 1, 2014
- 2. The undersigned and all related parties owned ten or fewer mining claims, mill, or tunnel sites located and maintained on Federal lands in the United States of America on September 1, 2013.
- 3. The undersigned have performed the assessment work required by law for each mining claim listed prior to filing this waiver and understand that by filing this form, the undersigned must file an affidavit of assessment work with the Bureau of Land Management (BLM) by the December 30th following the filing of this waiver.
- 4. The undersigned understand that if the assessment work obligation has not yet come due under 30 U.S.C. 28 (for those claims in their first assessment year only), a notice of intent to hold reciting this condition must be recorded by the December 30th following the filing of this waiver.
- 5. The undersigned understand that mill and tunnel sites may also be listed on this waiver and be waived from payment of the maintenance fee, and that a notice of intent to hold for these sites is required to be filed with the BLM by the December 30th following the filing of this waiver.
- 6. The undersigned understand and acknowledge that pursuant to 43 U.S.C. 1212 and 18 U.S.C. 1001, the filing or recording of a false, fictitious, or fraudulent document with the BLM may result in a fine of up to \$250,000, a prison term not to exceed five years, or both.
- 7. The mining claims, mill or tunnel sites for which this waiver from payment of the maintenance fees is requested are:

CLAIM OR SITE NAME	BLM RECORDATION SERIAL NUMB
1. GOLDEN ARROWHEAD #1	√ 412320
2. GOLDEN ARROWHEAD #2	412567
3. GOLDEN ARROWHEAD # 3	416187
4. GOLDEN ARROWHEAD # 4	421120
5. THREE METAL MONSTER # 1	412568 × w
6. THREE METAL MONSTER # 2	414062
7. THREE METAL MONSTER # 3	414063
8. THREE METAL MONSTER # 4	414064
9. BIG STRIKE	412566
10. TROY # /	420271

The owner(s) (claimants) of the above mining claims and sites are:

### MICHAEL R. SMITH

(Owner's Name - Please Print)

5348 E. DECATUR ST.

(Owner's Mailing Address)

### THREE METAL MINING COMPANY

(Owner's Name - Please Print)

5348 E. DECATUR ST.

(Owner's Mailing Address)

THOMAS K. BAKER

(Owner's Name - Please Print)

2724 W. WARNER RD.,

(Owner's Mailing Address)

### DOUGLAS L. DALMOLIN

(Owner's Name - Please Print) 87 ELTON JONES RANCH RD.

(Owner's Mailing Address)

(Owner's Signature)

MESA

85205

85205

(Zip Code)

(Zip Code)

(City)

Owner's Signature)

MESA

CHANDLER

GLOBE

2013

(City)

(City)

ID.

(Owner's Signature)

AZ

AZ

(State)

AZ

(State)

(Statc) (Zip Codc)

(City)

85501

(Zip Code)

85224


(State)

(Owner's Signature) AZ

Check here is this is a change of address.				
Telephone:				
		•		
AFFIDAVIT OF PERFORMANCE OF ANNUAL I	WORK		·····	
1. State of Arizona, County of <u>PINA</u> 2. I (Name) <u>Michael R.</u> Smith	ss:	BLM Date		2013 AUG
	CATUR ST.	Stamp	IIX. AI	δ
			0ZIN	
state A2 zip 852,05 being duly swom d		a citizen of the U	nited States	-,- -O - More the
state <u>42</u> zip <u>85305</u> being duly sworn, d ighteen years of age, and that all of the facts set I.S.C. 1001 pertaining to the filing of false, fictitiou orrect according to the best of my knowledge inf	epose and say that I am a forth in this affidavit, subje is, or fraudulent statemen	a citizen of the U act to the provision ts with the Unite	nited States ons and pen d States, are	, more the
State <u>42</u> zip <u>85305</u> being duly sworn, d lighteen years of age, and that all of the facts set I.S.C. 1001 pertaining to the filing of false, fictitiou orrect according to the best of my knowledge inf	epose and say that I am a forth in this affidavit, subje is, or fraudulent statemen	a citizen of the U act to the provisions ts with the Unite	nited States ons and pen d States, are	, more the
State <u>42</u> Zip <u>85305</u> being duly swom, d ighteen years of age, and that all of the facts set I.S.C. 1001 pertaining to the filing of false, fictition orrect according to the best of my knowledge, info . Owner's name and address (If not shown in Item . That I am personally acquainted with the mining kpense of the owner(s) of said claim(s). Said cont	epose and say that I am a forth in this affidavit, subje us, or fraudulent statemen ormation and belief. ns 1-3 above). claim(s). The work and in tiguous group of claims, lis	nprovements we	ons and pen d States, ard re made by ument, are s	, more that alties of 1 e true and
tate <u>42</u> Zip <u>85305</u> being duly swom, d ighteen years of age, and that all of the facts set U.S.C. 1001 pertaining to the filing of false, fictition prrect according to the best of my knowledge, info . Owner's name and address (If not shown in Item That I am personally acquainted with the mining opense of the owner(s) of said claim(s). Said cont	epose and say that I am a forth in this affidavit, subje us, or fraudulent statemen ormation and belief. ns 1-3 above). claim(s). The work and in tiguous group of claims, lis	nprovements we	ons and pen d States, are	, more that alties of 1 e true and
State $\frac{42}{2}$ Zip $\frac{85305}{85305}$ being duly swom, d ighteen years of age, and that all of the facts set I.S.C. 1001 pertaining to the filing of false, fictition orrect according to the best of my knowledge, infe- . Owner's name and address (If not shown in Item . Owner's name and address (If not shown in Item . Owner's name and address (If not shown in Item . That I am personally acquainted with the mining kpense of the owner(s) of said claim(s). Said cont <b>ERAL</b> Mountain (optional) Mining District; Line AMC NUMBER CLAIM/SITE NAME 1 412230 Account EAC	epose and say that I am a forth in this affidavit, subje us, or fraudulent statemen ormation and belief. ns 1-3 above). claim(s). The work and in tiguous group of claims, lis <u>PiNAL</u> COUNTY RECORDER	nprovements we	ons and pen d States, ard re made by ument, are s y, Arizona.	, more that alties of 1 e true and and at the ituated in
State $\frac{42}{2}$ Zip $\frac{85305}{2}$ being duly swom, dighteen years of age, and that all of the facts set U.S.C. 1001 pertaining to the filing of false, fictition orrect according to the best of my knowledge, inference of a and address (If not shown in Item . Owner's name and address (If not shown in Item . Owner's name and address (If not shown in Item . That I am personally acquainted with the mining spense of the owner(s) of said claim(s). Said content to the owner(s) of the owner(	epose and say that I am a forth in this affidavit, subje us, or fraudulent statemen ormation and belief. ns 1-3 above). claim(s). The work and in tiguous group of claims, lis <u>PiNA</u> COUNTY RECORDER DATA (If available) <u>RECENST</u> 2011 - IOLOG	nprovements we	pre made by ument, are s y, Arizona.	, more that alties of 1 e true and and at the ituated in SEC
State $A2$ Zip $85305$ being duly swom, d ighteen years of age, and that all of the facts set is. S.C. 1001 pertaining to the filing of false, fictition orrect according to the best of my knowledge, infe- . Owner's name and address (If not shown in Item . Owner's name and address (If not shown in Item . Owner's name and address (If not shown in Item . That I am personally acquainted with the mining kpense of the owner(s) of said claim(s). Said cont ERAL Mountain (optional) Mining District; Line AMC NUMBER CLAIM/SITE NAME 1 4/12230 Account to the factor of	epose and say that I am a forth in this affidavit, subje us, or fraudulent statemen ormation and belief. ns 1-3 above). claim(s). The work and in tiguous group of claims, lis <u>PiNA</u> COUNTY RECORDER DATA (If available) <u>RECENST</u> 2011 - IOLOG	nprovements we sted on this docu Count to TWP	re made by ument, are s y, Arizona.	, more that alties of 1 e true and and at the ituated in SEC
State $A2$ Zip $85305$ being duly swom, d highteen years of age, and that all of the facts set I.S.C. 1001 pertaining to the filing of false, fictition orrect according to the best of my knowledge, infe- . Owner's name and address (If not shown in Item . Owner's name and address (If not shown in Item . Owner's name and address (If not shown in Item . That I am personally acquainted with the mining xpense of the owner(s) of said claim(s). Said cont VERAL Mountai (optional) Mining District;Line NUMBER CLAIM/SITE NAME1 412230 ARRowhead 412 412567 ARRowhead 412 412567 ARRowhead 423 416187 ARRowhead 434 421120 ARRowhead 44ARRowhead 44	epose and say that I am a forth in this affidavit, subje us, or fraudulent statemen ormation and belief. ns 1-3 above). claim(s). The work and in tiguous group of claims, lis <u>PiNA</u> COUNTY RECORDER DATA (If available) <u>RECENST</u> 2011 - IOLOG	nprovements we sted on this docu Count to TWP	re made by ument, are s y, Arizona.	, more that alties of 1 e true and and at the ituated in SEC
State $\frac{42}{12}$ Zip $\frac{85305}{1000}$ being duly swom, d highteen years of age, and that all of the facts set U.S.C. 1001 pertaining to the filing of false, fictition orrect according to the best of my knowledge, info . Owner's name and address (If not shown in Item . Owner's name and address (If not shown in Item . Owner's name and address (If not shown in Item . That I am personally acquainted with the mining xpense of the owner(s) of said claim(s). Said cont . E.C.A.L. Mountain (optional) Mining District; . Line NUMBER CLAIM/SITE NAME No. NUMBER CLAIM/SITE NAME 1 412230 Account and the 2 412567 Account and the 3 416187 Account and the Colden the . Colden the colden the . Colden the colden the colden the . Colden the colde	epose and say that I am a forth in this affidavit, subje us, or fraudulent statemen ormation and belief. ns 1-3 above). claim(s). The work and in tiguous group of claims, lis <u>PiNA</u> COUNTY RECORDER DATA (If available) <u>RECENST</u> 2011 - IOLOG	nprovements we sted on this docu Count Count Count Count Count Count Count Count Count Count Count Count Count Count Count Count Count Count Count Count Count Count Count Count Count Count Count Count Count Count Count Count Count Count Count Count Count Count Count Count Count Count Count Count Count Count Count Count Count Count Count Count Count Count Count Count Count Count Count Count Count Count Count Count Count Count Count Count Count Count Count Count Count Count Count Count Count Count Count Count Count Count Count Count Count Count Count Count Count Count Count Count Count Count Count Count Count Count Count Count Count Count Count Count Count Count Count Count Count Count Count Count Count Count Count Count Count Count Count Count Count Count Count Count Count Count Count Count Count Count Count Count Count Count Count Count Count Count Count Count Count Count Count Count Count Count Count Count Count Count Count Count Count Count Count Count Count Count Count Count Count Count Count Count Count Count Count Count Count Count Count Count Count Count Count Count Count Count Count Count Count Count Count Count Count Count Count Count Count Count Count Count Count Count Count Count Count Count Count Count Count Count Count Count Count Count Count Count Count Count Count Count Count Count Count Count Count Count Count Count Count Count Count Cou	re made by ument, are s y, Arizona.	, more that alties of 1 e true and and at the ituated in SEC 33 33/28 33

.

۰.



Form: MCF108 Revised Jan. 2006 Page 1 of 2

## AFFIDAVIT OF PERFORMANCE OF ANNUAL WORK - page 2

BLM OENIX, ARIZO AUG Date Stamp -D -0 E 414063 7 012 8 201 ONSTA 566 9 (4 7 10 6. That between the dates starting at 12 o'clock noon on September 1, 20  $\underline{12}$  and ending at 12 o'clock noon on September 1, 20  $\underline{13}$  at least \$  $\underline{13}$ , 6  $\underline{28}$ , 3 dollars worth of work and improvements were done and performed upon said claim(s) or upon one or more of a contiguous group of claims for the benefit of all, wholly or partly outside of a contiguous group of claims for the benefit of all, not including the location work. 7. That the following persons were employed to perform the work and improvements described herein: RESOURCE IRAC Smith 8. That the work and improvements performed were: NS N 9. Dated: gnature: SUBSCRIBED AND SWORN TO before me, a Notary Public, this 3 day of 20 13 By: OFFICIAL SEAL JONATHAN BEDOE Notary Public NOTARY PUBLIC - ARIZONA MARICOPA COUNTY My Comm. Expir s Aug. 29, 2014 My Commission Expires No. of Claims: 10 x \$10 = 1077**Bureau of Land Management** Check No .: VISO M Init. **Arizona State Office** www.az.blm.gov Receipt No.: 28 For BLM Use Only Form: MCF108 Revised Jan. 2006 Page 2 of 2 NTERE This form is available from the Arizona Department of Mines & Mineral Resources and may be reproduced. 56P 13, 2013

## United States Department of the Interior Bureau of Land Management LANDS/RECREATION & PLANNING ONE N CENTRAL AVE PHOENIX, AZ 85004 -2203 Phone: 602-417-9200

Receipt

No:

2870059

Transaction #: 2956031 Date of Transaction: 08/30/2013

### CUSTOMER:

MICHAEL SMITH 5348 E DECATUR ST MESA,AZ 85205-6504 US

LINE #	QTY	DESCRIPTION	REMARKS	UNIT PRICE	TOTAL
1	1.00	LOCATABLE MINERALS / MINING CLAIMS- NOT NEW-UNADJUD,ONE AUTH NO. ONLY / MINING CLAIM MONEY RECEIVED CASES: AMC412320/\$100.00	POL 2013 (10) WAV	- n/a -	100.00
	TOTAL: \$100.00				

	PAYMENT INFORMATION					
NOTE: I	NOTE: Items will appear on credit card statement as "Bureau of Land Mgmt CO".					
1	AMOUNT:	100.00	POSTMARKED:	N/A		
	TYPE:	CREDIT CARD	RECEIVED:	08/30/2013		
		SMITH, MICHAEL 5348 E DECATUR ST MESA AZ 85205-6504 US				
	CARD NO:	XXXXXXXXXXX4699	AUTH CODE:	035912		
	NAME ON CARD:	MICHAEL R SMITH				
	EXPIRES:	11/2015				
	SIGNATURE:					


## REMARKS

This receipt was generated by the automated BLM Collections and Billing System and is a paper representation of a portion of the official electronic record contained therein.

Form 3830-2	
(September 2010)	

### ED STATES DEPART OF THE INTERIOR BUREAU OF LAND MANAGEMENT

MAINTENANCE FEE WAIVER CERTIFICATION



412320 12566 FORM APPROVED OMB NO. 1004-0114 Expires: August 31, 2013 414062

SEE INSTRUCTIONS ON PAGE 2

1. This small miner waiver is filed for the assessment year beginning on September 1, 2012 and ending on September 1,

2. The undersigned and all related parties owned ten or fewer mining claims, mill, or tunnel sites located and maintained on Federal lands in the United States of America on September 1, 2012

3. The undersigned have performed the assessment work required by law for each mining claim listed prior to filing this waiver and understand that by filing this form, an affidavit of assessment work must be recorded by the December 30th following the filing of this waiver. 4. The undersigned understand that if the assessment work obligation has not yet come due under 30 U.S.C. 28 (for those claims in their first

assessment year only), a notice of intent to hold reciting this condition must be recorded by the December 30th following the filing of this waiver.

5. The undersigned understand that mill and tunnel sites may also be listed upon this waiver and be waived from payment of the maintenance fee, and that a notice of intent to hold for these sites is required to be recorded by the December 30th immediately following the filing of this waiver.

6. The undersigned understand and acknowledge that pursuant to 43 U.S.C. 1212 and 18 U.S.C. 1001, the filing or recording of a false, fictitious, or fraudulent document with the Bureau of Land Management may result in a fine of up to \$250,000, a prison term not to exceed five years, or both.

7. The mining claims, mill or tunnel sites for which this waiver from payment of the maintenance fees is requested are: CLAIM OR SITE NAME BLM RECORDATION SERIAL NUMBER 1. ARROwhsad 1981 -1

2. A III A THE THE I	14MC 417 320
GOLDEN ARROwhsad 7	112 320
3. Golden Azen deci 2	
3. Golden ARRowherd 3	416 187
5. B' C-ALLC	412566
- DIG SIRIEZ 2	1.2.00
6. Big STRIKS 3	416180
7. THREE METAL MONSTER	416185
8-1 AND ALMONSIER	412 568
8. THREEMETAL MUNSTER 2	
9. THREE METAL MONSTER 3	414062
10 ThRAS MATAL MERCIES H	414063
,	1 414064
The owner(s) (claimants) of the above mining claims and sites are:	1
Michael R. Snith -	1101
(Owner's Name - Plance Bring)	CAAS A ICAAS

(Owner's Signature) (Street or P.O. Box) 17 (City) (State) (Zip Code VY2 ų (Owner's Name Please Print (Owner's Signature) (Street or P.O. Box) (Cirv (State) Zip Code er's Name - Please Print) Wner's Signan UNI CIR (Street or P.O. Box) (City) (State) (Zip Code) (Continued on page 2) two 13544 Notice 0 83 60 accepted 11.26-12

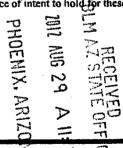
AMC 416185-187, AMC 412566-568 AMC 412320.

(Owner's Name - Please Print)		(Owner's Signature)	· · · · · · · · · · · · · · · · · · ·
			(71) (7) (1)
(Street or P.O. Box)	(City)	(State)	(Zip Code)
(Owner's Name - Please Print)	<u></u>	(Owner's Signature)	
	· · · · ·		
(Street or P.O. Box)	(Ciry)	(State)	(Zip Code)
			~~~
(Owner's Name - Please Print)		(Owner's Signature)	RECE
(Street or P.O. Box)	(City)		(Zipeode)
		<u>v</u>	
(Owner's Name - Please Print)		(Owner's Signature)	CE
(Street or P.O. Box)	(City)	(State)	(Zip Code)

Title 18 U.S.C. Section 1001 and Title 43 U.S.C. Section 1212 makes it a crime for any person knowingly and willfully to make to any department or agency of the United States any false, fictitious or fraudulent statements or representations as to any matter within its jurisdiction.

### INSTRUCTIONS

- 1. This certification is made under the provisions of §1744 of Title 43 and § 28-28k of Title 30 of the United States Code; and the regulations thereunder (43 CFR Part 3830).
- 2. The claimant(s) must fill in the dates in paragraph 1 for the beginning and ending of the assessment year for which this waiver is sought.
- 3. The claimant(s) must fill in the date in paragraph 2 for the beginning of the assessment year for which this waiver is sought.
- 4. All claim and site names and Bureau of Land Management (BLM) serial numbers must be listed for the mining claims, mill sites, and tunnel sites for which the waiver is sought.
- 5. All owners of the mining claims, mill sites, and tunnel sites and their addresses must be given.
- 6. This waiver form must be signed by all the claimants or their designated agent, in original form. If an agent is designated, a notarized designation of agent, signed by all of the claimants with proper address given, must be submitted with this waiver.
- 7. This form must be filed no later than September 1st for the upcoming assessment year in the BLM State Office where the mining claims or sites are recorded, or the waiver cannot be granted by the BLM. (Example: To obtain a waiver for the assessment year 2012, which begins on September 1, 2011, you must qualify for and file for a waiver no later than September 1, 2011, in the proper BLM State Office.)
- 8. For all mining claims which require assessment work, you must record an affidavit of labor on or before the December 30th immediately following the filing of this waiver. For all other mining claims or sites waived, you must record a notice of intent to hold on or before the December 30th immediately following the filing of this waiver.
- 9. Mill and tunnel sites may also be listed upon this waiver and be waived from payment of the maintenance fee. A notice of intent to hold for these sites is required to be filed by the December 30th following the filing of this waiver.



FOR OFFICIAL USE ONLY

(Continued on page 3)

(Form 3830-2, page 2)

• • •			Ame H12 320
Form 3830-2	DEPART - JAN HE INTERIOR		₹ 4/12,566
(September 2010)	BUREAU OF LAND MANAGEMENT		FORM APPROVED (597)
	MAINTENANCE FEE WAIVER CERTIFICATION	30	OMB NO. 1004-0114 Expires: August 31, 2013
L	SEE INSTRUCTIONS ON PAGE 2		
1. This small miner v	vaiver is filed for the assessment year beginning on September 1, 20	12and	Ending on September 1 7 012
United States of Ar	nerica on Sentember $1 - 7 - 7$	sites loc	ated and maintained on Federal lands in the
<ol> <li>The undersigned has</li> </ol>	We performed the assessment work required by low the sector	aim liste	1 prior to filing this waiver and understand that by
<ol><li>The undersigned un</li></ol>	derstand that if the assessment work obligation has near the	onowing	the filing of this waiver.
5. The undersigned un	derstand that mill and runnel cites more also he lives here at it	y the De	cember 30th following the filing of this waiver.
that a notice of inter	nt to hold for these sites is required to be manufal load.	and be w	aived from payment of the maintenance fee, and
fraudulent document	it with the Bureau of Land Mongament ment and 12 U.S.	.C. 1001	, the filing or recording of a false, fictitious, or
7. The mining claims,	mill or tunnel sites for which this waiver from payment of the mainten CLAIM OR SITE NAME	ance ice	s is requested are:
1. Golde	120		BLM RECORDATION SERIAL NUMBER
$\frac{1}{2} \int_{-\infty}^{\infty} \frac{1}{2} \int_{$	And Land 1	A	MC 412 320 -
3. Golden	ARROwhand 3		1 - 412 567-
4. R 12 5-	TO:KE	ļ	416 187
5. R/C C	$\tau_{1} \in I \setminus \mathcal{I}$	 	412566 -
6. Bic CT	$p_{1}$		V416186
7. These M	STAL MONSTER		- 416185
8. Thass N	ITAL MUNSTER 2		412 568
9. Th RSS /	METAL MONSTER 3		414062 ok
10- page	METAL MONSTER 4		414063 04
			U14064 0k
A 1	) of the above mining claims and sites are: $486$		
MICHAE	wner's Name - Please Print) $-\frac{7}{4}$	Au	Holm
2014 ()	HIANT CAR		(Owner's Signature)
1	(Street or P.O. Box)		
MESA	42 85703		
(City)	(State) (Zip Code)		
- homas	ner's Name - Please Print)	ma	$\neq BaD$
2-7241	$1 \approx 5 \pm (1)$	/	(Owner's Signature)
	(Street or P.O. Box)		
Chandles	- A- 8=224		
(City)	(State) (Zip Code)		PHOEN
Three M	Etal Mining - Not listed	••••••••••	Owner's Signantier
(Owr	er's Name - Please Print)		(Owner's Signature)
	(Street or P.O. Box)		, AF
(City) (Continued on page 2)	(State) (Zip Code)		EIVED TATE OFFICE 29 A II: 31
Communed on page 2)		TFP	
	ENTERED INTO COMPU		12012
		7/17	in the second se


.

		<u> </u>	
(Owner's Name - Please Print)	(Owne	er's Signature)	
(Street or P.O. Box)	(City)	(State)	(Zip Code)
(Owner's Name - Please Print)		r's Signature)	
(Street or P.O. Box)	(Ciry)	(State)	(Zip Code)
(Owner's Name - Please Print)	Owner	r's Signature)	
(Street or P.O. Box)	(City)	(State)	(Zip Code)
(Owner's Name - Please Print)	(Owner	's Signature)	
(Street or P.O. Box)	(City)	(State)	(Zip Code)

agency of the United States any false, fictitious or fraudulent statements or representations as to any matter within its jurisdiction. any person knowingly and willfully to make to any department or

### INSTRUCTIONS

- This certification is made under the provisions of §1744 of Title 43 and § 28-28k of Title 30 of the United States Code; and the regulations thereunder (43 1. 2
- The claimant(s) must fill in the dates in paragraph 1 for the beginning and ending of the assessment year for which this waiver is sought. 3,
- The claimant(s) must fill in the date in paragraph 2 for the beginning of the assessment year for which this waiver is sought. 4.
- All claim and site names and Bureau of Land Management (BLM) serial numbers must be listed for the mining claims, mill sites, and tunnel sites for which the waiver is sought. All owners of the mining claims, mill sites, and tunnel sites and their addresses must be given. 5.
- 6.
- This waiver form must be signed by all the claimants or their designated agent, in original form. If an agent is designated, a notarized designation of agent, signed by all of the claimants with proper address given, must be submitted with this waiver. 7.
- This form must be filed no later than September 1st for the upcoming assessment year in the BLM State Office where the mining claims or sites are recorded, or the waiver cannot be granted by the BLM. (Example: To obtain a waiver for the assessment year 2012, which begins on September 1, 2011, you must qualify for and file for a waiver no later than September 1, 2011, in the proper BLM State Office.) 8.
- For all mining claims which require assessment work, you must record an affidavit of labor on or before the December 30th immediately following the filing of this waiver. For all other mining claims or sites waived, you must record a notice of intent to hold on or before the December 30th immediately 9.
- Mill and tunnel sites may also be listed upon this waiver and be waived from payment of the maintenance fee. A notice of intent to hold for these sites is required to be filed by the December 30th following the filing of this waiver.



(Continued on page 3)

(Form 3830-2, page 2)

When Recorded Return Do 5 CU, Check here is this is a change of address. Telephone: 818 641 -5448 E-mail address: +1 MEtalmining Co @ GMAIL. Com ree AFFIDAVIT OF PERFORMANCE OF ANNUAL WORK PHOENIX. ARIZONA 2012 1. State of Arizona, County of SS: BLM AUG G 2. I (Name) // I Date Stamp 3. Reside at (Address) IRCK 5 City AARIGOD. County State  $4 \ge 2$  ip 85223 being duly sworn, depose and say that I am a citizen of the United States, more than eighteen years of age, and that all of the facts set forth in this affidavit, subject to the provisions and penalties of 18 U.S.C. 1001 pertaining to the filing of false, fictitious, or fraudulent statements with the United States, are true and correct according to the best of my knowledge, information and belief: 4. Owner's name and address (If not shown in Items 1-3 above). 1 IOMAS K. BAKE 4 24 5. That I am personally acquainted with the mining claim(s). The work and improvements were made by and at the expense of the owner(s) of said claim(s). Said contiguous group of claims, listed on this document, are situated in the AINS 21 MOUNTAIN (optional) Mining District; County, Arizona. AMC Line COUNTY RECORDER CLAIM/SITE NAME NUMBER No. TWP DATA (If available) RNG SEC COLDEN EELA Numbile 12320 2 1 11 RROL ?? DUT GOLDEN 96 2 20  $\partial H =$ 106436 2 28 ドミル NUMBERS 3 -25 0 i 3 3 Ú 1-4 2011 25 Þ O 1 5 T:7 201 Ź ) 2 6 3 2012 2 S  $\mathcal{O}$ ł

Form: MCF108 Revised Jan. 2006 Page 1 of 2

## AFFIDAVIT OF PERFORMANCE ANNUAL WORK - page 2

hREE

11

1157

REE

hREE

ThRiz

ī

7

56

06+

7

8

9

10

METAL

ME

TAL

ETAL

3

4

METAL

	,			
BLM Date Stamp				۶ ۰
		PHOENIX	2012 AUG 2	REC
NUM BERS 1000 CO	25	IBE	34	Ì
015862	25	1 del	-3-4	þ
015863	23	IPE	34	

6. That between the dates starting at 12 o'clock noon on September 1, 20  $\underline{//}$  and ending at 12 o'clock noon on September 1, 20  $\underline{/.2}$  at least \$  $\underline{/.9}$ ,  $\underline{.068, \underline{.96}}$  dollars worth of work and improvements were done and performed upon said claim(s) or upon one or more of a contiguous group of claims for the benefit of all, wholly or partly outside of a contiguous group of claims for the benefit of all, not including the location work.

015864

FEE

12

201

2012

7. That the following persons were employed to perform	the work and improvements described herein: $(0, \beta) \neq \Sigma R$
RESOURCE CONTRACTION	
8. That the work and improvements performed were:	34. Iding Access Roads
And Road Improve	MENTS THAT WAS TOTHE
benifit of All CLA	mpholdings listed.
9. Dated: 8/28/12Signature: Matching	ffind
SUBSCRIBED AND SWORN TO before me, a Notary F	Public, this 28th day of <u>August</u> 2012
By: Michaet B Smith	Tera J. Smith NOTARY PUBLIC - ARIZONA MARICOPA COUNTY
Notary Public	My Commission Expires November 27, 2013
My Commission Expires NOVEMber 27	,2013
	No. of Claims: //) x \$10 = ////
Bureau of Land Management	Check No.: <u>CC</u> Init. <u>SC</u>
Arizona State Office www.az.blm.gov	Receipt No.: <u>764393</u> 2
	For BLM Use Only
	Form: MCF108
	Revised Jan. 2006
	Page 2 of 2





## United States Department of the Interior Bureau of Land Management LANDS/RECREATION & PLANNING ONE N CENTRAL AVE PHOENIX, AZ 85004 -2203

Phone: 602-417-9200

No:

2643922

Receipt

Transaction #: 2724664 Date of Transaction: 08/29/2012

CUSTOMER:

MICHAEL SMITH 2014 N HUNT CIR APT 201 MESA,AZ 85203-2062 US

LINE #	QTY	DESCRIPTION	REMARKS	UNIT PRICE	TOTAL
1	1.00	LOCATABLE MINERALS / MINING CLAIMS-NOT NEW-UNADJUD,ONE AUTH NO. ONLY / MINING CLAIM MONEY RECEIVED CASES: AMC412320/\$100.00	WAIVER & POL (10)	- n/a -	100.00
	TOTAL: \$100.00				

		PAYMENT INFORMATION		
NOTE: Ite	ems will appear on cre	dit card statement as "Bureau of Land Mgm	t CO".	
1	AMOUNT:	100.00	POSTMARKED:	N/A
	TYPE:	CREDIT CARD	RECEIVED:	08/29/2012
		SMITH, MICHAEL 2014 N HUNT CIR APT 201 MESA AZ 85203-2062 US		
	CARD NO:	XXXXXXXXXXX3200	AUTH CODE:	053014
	NAME ON CARD:	MICHAEL R SMITH THREE METAL M	INING CO	
	EXPIRES:	05/2015		
l	SIGNATURE:			

REMARKS

This receipt was generated by the automated BLM Collections and Billing System and is a paper representation of a portion of the official electronic record contained therein.

# NOTICE!!

# These documents have been scanned!

Do not place un-scanned documents beneath this notice!

Do not remove this notice from this file!

GPO Jacket No. 560-102 Print Order 61549 Rise Business Services, LLC Job=AZ15 9/24/2019

Box Number= AZ15282

# 

Claim Begin-End: AMC416185-AMC416187

5 Miscellaneous



AZ15282-1 AMC416185-AMC457014

# **Change Of Address**

#### **MINING DEPT** ATTENTION;

Old Address: Three Metal Mining Company 2724 W. Warner Rd. Chandler, Az. 85224

New Address: Three Metal Mining Company 2014 N. Hunt Cir. # 201 85203 Mesa, Az.

CLAIN OWNER: Motal Sta MichAal R. Smith 9/13/12

PhONE 818) 642-5448

ENTERED INTO COMPUTER 10/9/12 AT

Amc 412320

BLM AZ STATE OFFICE

412 566 414062

416185

# NOTICE!!

# These documents have been scanned!

Do not place un-scanned documents beneath this notice!

Do not remove this notice from this file!

GPO Jacket No. 560-102 Print Order 61549 Rise Business Services, LLC Job=AZ15 9/24/2019

Box Number= AZ15282

# 

Claim Begin-End: AMC416185-AMC416187

**6 Location Notices-Amendments and Supporting Documents** 



AZ15282-1 AMC416185-AMC457014

# MINING CLAIM STATUS REPORT

DATA ENTERED JUN 11 2012 (B	MTP Checked by Ac plan GEO Checked by Ac the
LEAD SERIAL NUMBER AMC 416185	thru AMC 416187 5
# OF CLAIMS & TYPE	CHARGES
# <u>3</u> LODE	Location Fee @ $$34 = $ $202$
# PLACER	Processing Fee @ $$15 = \frac{45}{112}$
	1aintenance Fee @ \$140 = \$ 420
# MILL SITE	Overage (+) \$
# TUNNEL SITE	Shortage (-) \$
	Other Fees \$
ADE THERE ENOUGH LOO ATORRA	TOTAL \$ 567.
ARE THERE ENOUGH LOCATORS?           Yes ( )         No ( )	
DOCUMENTS RECEIVED VIA -	TIMELY FILED?
Over-the-Counter ( $ atural$ ) Mail ( )	Yes ( X) No ( )
LEGAL DESCRIPTION - T 25 R 11E	SEC 27,28,33
T R	SEC
	SEC
T R	SEC
BLM (X) FOREST SERVICE ( )	SUBJ TO PL 359: Yes ( ) No ( )
WILDERNESS AREA: No ( ) Yes ( )	
<b>SPLIT ESTATE -</b> N/A ( ) SX ( ) PX ( ) SRHA Proper Notice Filed if Located on SHRA La	
RECONVEYED MINERALS ON BLM LANDS REQUIRE OF Open to Entry on:	
	D() PVT MINERALS() WITHDRAWN LANDS()
	00
	J.
Claimant acknowledges that portions of the followi	ng claims(s) site(s) may be void or voidable.
Printed Name of Claimant	Signature of Claimant
************************************* FINAL AD. DATE/10/20	

DATE 7/10/2011 INITIALS

LOCATION NOTICE FOR LODE MINING CLAIM PHOENIX. A JUN - 4 P I: NOTICE IS HEREBY GIVEN that the Big STRIKE 3 BLM TATE OFFICE Date lode mining claim has been located Stamp by THREE METALNING COMPANY F address is 2724 W. WARNER Rd Chandler, AZ. 85224 The general course of this claim is EAST TO WEST and it is situated in PINAL County, Arizona. This claim is 1500 feet in length and 600 feet in width. This claim runs D MC from the location monument on which this location notice is posted approximately  $_{750}$  feet in a EAST direction to the EAST end line and  $\overline{VEST}$  feet in a  $\overline{VEST}$  direction to the M/EST end line. This claim is marked by six monuments, one at each corner and one at the center of each end line of the claim. CO The location monument on which this notice is posted is situated within Section \_28. Township \_2 S S., Range 11 E., Gila Salt River Base and Meridian, Arizona and this claim encompasses portions of the following quarter section (s), section (s), Township (s) and Range (s) S. W. QUARTER SECTION 27 T2S. R. ILE. AND S.E. QUARTER SECTION 28 TS25. RILE. Gila Salt River Base and Meridian, Arizona. The locality of this claim with reference to some natural object or permanent monument and additional information (if any) concerning its locality are as follows: The 1500-S. Side live of This Claim Ajoins THE 1500 N. SIDELINE OF BIGSTRIKE 2. THE N.E. CORNER of this CLAIN Approx: 2100 INA N. N. E direction OF S.W. CURMER SECTION 27 15 DATED AND POSTED on the ground this 15 th day of Aaril . 20 12. LOCATOR (s) MichAel R Smith ThoMASK. BAKER 2 New Three METAL Mining Company Form MCF100 IUN 1 1 2012 **Revised July 2005** 

	MINING CLAIM MAP	Lode () Placer ()
	<b>◄</b> 1 mile − 1	
		an an Arthur ann an Arthur an A
na an an tha an tha Tha an tha an		
+ SECTION	SECTION	<ul> <li>A state of the sta</li></ul>
28 1000	NW 27 NE	na Maria ang kanalang kanalan sa
n de la companya de l	an a	
	BigSTRIKE 3	
BigSTRIKE 2	x sw se	
an a		$\gamma_1 \phi_1 = (1 + 1) - \phi_1 \phi_2 \phi_1 + \phi_2 \phi_1 \phi_1 \phi_1 \phi_1 \phi_1 \phi_1 \phi_1 \phi_1 \phi_1 \phi_1$
$\frac{\partial f_{\rm eff}}{\partial t} = \frac{\partial f_{\rm eff}}{\partial t} + \frac{\partial f_{\rm eff}}{\partial t} $		na series de la constante de la La constante de la constante de
÷ .	Scale : 1" = 2000 feet	in the second
1. The above map depicts the $\underline{I}$		m, which is located in Section (s)
$27 + 28$ , Township _2		a and Salt River Base and Meridian,
Più Al Cou	inty, Arizona. In monuments used are as follows: $\_S_{T}$	EELE POST AND
White PVC F	Dipis 2x2 DiAM	
3. The bearings and distances in	n degrees and feet between claim corners a	are as depicted on the map.

Form MCF100a Revised July 2005

.

This form is available from the Arizona Department of Mines & Mineral Resources and may be reproduced.

ι,

LOCATION NOTICE FOR LODE MINING CLAIM	
NOTICE IS HEREBY GIVEN that the BISTRIKE 2	BLM PT
lode mining claim has been located	BLM JUN 4. AZ STATI Date Stamp HOENIX,
by THREE MEIAL MINING COMPANNOSE current mailing	
address is 2724 W. WARNER Rd.	DFFIC
Chandlen, AZ. 85224	
The general course of this claim is, EAST TO WEST	and it is situated in <u>PINAL</u>
County, Arizona. This claim is 1500 feet in length and 6	<u>00</u> feet in width. This claim runs
from the location monument on which this location notice is posted app	proximately <u>400</u> feet in a
North direction to the North end line and 1,100 feet in a	a $So'a TL$ direction to the
SeaTL end line. This claim is marked by six monuments, one at end line of the claim.	each comer and one at the center of each
The location monument on which this notice is posted is situated within	· · · · · · · · · · · · · · · · · · ·
, Range <u>[]</u> <u>E</u> , Gila Salt River Base and Meridian, Arta	
of the following quarter section (s), section (s), Township (s) and Range $T \leq 2 \leq 12$ (b) $f \leq 4$ (c) $f \leq 5$ (c) $f \geq 5$ (c	
TS 2 S R II E AND S.E. QUARTER SECTION 2	X IS 25 RUE
Gila Salt River Base and Meridian, Arizona.	
The locality of this claim with reference to some natural object or perma	
(if any) concerning its locality are as follows: South East Con	
NORTH WIEST CORNER of Big STRIKE CLAIME	
WORTH TO N.E. CURNER THENCE 1500 WES	
DATED AND POSTED on the ground this $15 \text{ H}$ day of $4\rho R$	
LOCATOR (s) MichAELR. Smith Thomas K.	BAKER
THREE METAL MINING COMPANY	LALM WICH IN
	Revised July 2005

	MINING CLAIM MAP	Lode 🖄 Placer ()
	◀ 1 mile	
an a		
ана	and the second	
y and share the second s		
SECTION	SECTION	
2001000		
28	NW 2 T	
n en	n an an an an an Arthread (Arthread an an Arthread an an Arthread an Arthread an Art Arthread an Arthread an Art	
	1319 STRIKES	
1 <u>3.gSTR.KE2</u>	SW SE SE	
	<u>BigSTRIKE</u>	n An an Eilige an Angelant an an an 1997 an Angelant an Angelant An
•		an a
	; Scale : 1" = 2000 feet	
The above map depicts the	<u>Big Stailing</u> mining	claim, which is located in Section (s)
1 <u>+ 2 8</u> , Township <u>2</u>		, Gila and Salt River Base and Meridian,
The type of corner and locati	ion monuments used are as follows: <u>()</u>	STEELE STAKE(P
ND GLATE	PUC PIPE 2X	2 DIAMETER
The bearings and distances	in degrees and feet between claim corne	
		Form MCF100a Revised July 2005

.

.

- 11 -

LOCATION NOTICE FOR LODE MINING CLAIM				2012	
NOTICE IS HEREBY GIVEN that the ColdEN	BLM		РH	IZ JUN	.H. R
ARROWHEAD 3 lode mining claim has been located THREE MIETAL by MINING COMPANY whose current mailing	Date Stamp		HOENIX,		ECEIVE VZ STATE
address is 2724 W. WARNER Rd.			AZ		D OFFICE
Chandler, Az. 85224				50	CE
The general course of this claim is Alaceth To South	and it is s	ituated in	n_/	). . ~	AL
County, Arizona. This claim is $1500$ feet in length and $6$			•		aim runs
from the location monument on which this location notice is posted app					
504H direction to the <u>504H</u> end line and <u>1200</u> feet in a					
$M_{2CT}$ end line. This claim is marked by six monuments, one at end line of the claim. The location monument on which this notice is posted is situated within $S_{2C}$ , Range $M_{2C}$ , Gila Salt River Base and Meridian, Ariz	Section	<u>33</u> his claim	_, Towr n encor	nship npasse	<u>2</u> s portions
of the following quarter section (s), section (s), Township (s) and Range				īs i	in The
N.W. QUARTER SECTION 33 TS 25.	$\underline{R}$	11	Ε.		<del></del>
Gila Salt River Base and Meridian, Arizona.					
The locality of this claim with reference to some natural object or perma					nformation
(if any) concerning its locality are as follows: The N.W. Co.					<u>um</u>
the SAME AS THE N.W. CORN	ER /	NON	un	122	<u>Cot</u>
SECTION 33 TS25 R NE.			. <u> </u>		
DATED AND POSTED on the ground this <u>4th</u> day of <u>Apr</u>	<u> </u>	2012			
LOCATOR (S) Michael R. Smith Thomas K. 13. Three Matal Mining Comp	skir				
THREE METAL MINING COMP	ANY		R		MCF100 July 2005

ل.....

		MINING CLA		Lode	e 🕅 Placer (
5	<b>4</b>	1 mile	}		
		an an thair An an thair An an thair	en e		
			. • •		
	*	NW	NE		
- <sup>1</sup> mik	ant a start a	• 	ана стания. 1949 — Франція — Фалар		n an
	1 - A A A A A A A A A A A A A A A A A A	SW	SE		·'χ
					ана стана Стана стана Стана стана стан
			<u></u>		
		Scale : 1" = 2000	feet	Å	
1. The above map depicts	the Gold	NARROW hEDD	3 mining clai	im, which is located	in Section (s)
<u> </u>	_2	, Range	L <u>E</u> ,G	ila and Salt River Ba	ise and Meridia
PINAL	County, /	Arizona.	<u>.</u>		
2. The type of corner and	County, /	Arizona. numents used are as	follows: ST	ELE POST	- AND

Form MCF100a Revised July 2005

### DEPARTMENT OF INTERIOR BUREAU OF LAND MANAGEMENT

17

Input Parameters for Geographic Report with Land

System Id = CR Admin State = AZ Geo State = AZ

Casetype Begins With

## Case Disp Txt = AUTHORIZED, CANCELLED, EXPIRED, PENDING, REJECTED, RELINQUISHED, WITHDRAWN

Mer Twp Rng =

Section =

Mtrs = 14 0020S 0110E 027, 14 0020S 0110E 028, 14 0020S 0110E 033, 14 0020S 0110E 999

Commodity =

Commodity Txt =

Pending Org =

Pend Org Decode =

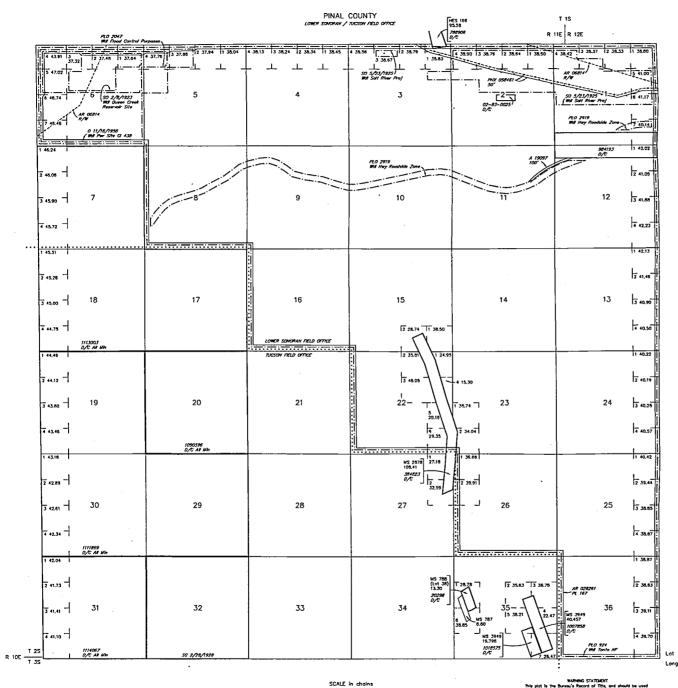
Total Rows Returned: 0

NO WARRANTY IS MADE BY BLM FOR USE OF THE DATA FOR PURPOSES NOT INTENDED BY BLM

JUN 11 2012

THAT I WAY

### TOWNSHIP 2 SOUTH RANGE 11 EAST OF THE GILA AND SALT RIVER MERIDIAN, ARIZONA



STATUS OF PUBLIC DOMAIN LAND AND MINERAL TITLES

÷`

FOR O	RDERS AFFECTING DISPOSAL OR USE OF
UNIDEN	TIFTED LANDS WITHDRAWN FOR CLASSIFICATION
	LS. WATER AND/OR OTHER PUBLIC PURPOSES
REFER	TO INDEX OF MISCELLANEOUS DOCUMENTS.
VDS 5	96 NE 17 SE
	7 32
PHX 0	53144 R/W RR & Station 200"
	1: 51/251/2N1/2, N1/251/2
	2: N1/2
	3: NE1/4NE1/4
	5. NW1/4NW1/4NW1/4
Sec	6: NE1/4, SE1/4NW1/4, SW1/4
	- <b>/ I</b>
	· · · · · · · · · · · · · · · · · · ·
	·····

3372'10"N 111'09'57"W

 CURRENT TO
 NW
 GSR Mer

 5-9-2011
 ACAO
 T
 2.S

 R
 11 E
 R
 11 E

10 20 30

• • •

### DEPARTMENT OF INTERIOR BUREAU OF LAND MANAGEMENT

### Input Parameters for Geographic Report with Land

System Id = CR

Admin State = AZ

Geo State =

**Casetype Begins With** 

# Case Disp Txt = AUTHORIZED, CANCELLED, EXPIRED, PENDING, REJECTED, RELINQUISHED, VOID, WITHDRAWN

Mer Twp Rng = 14 0020S 0110E

Section = 027, 999

Mtrs =

Commodity =

Commodity Txt =

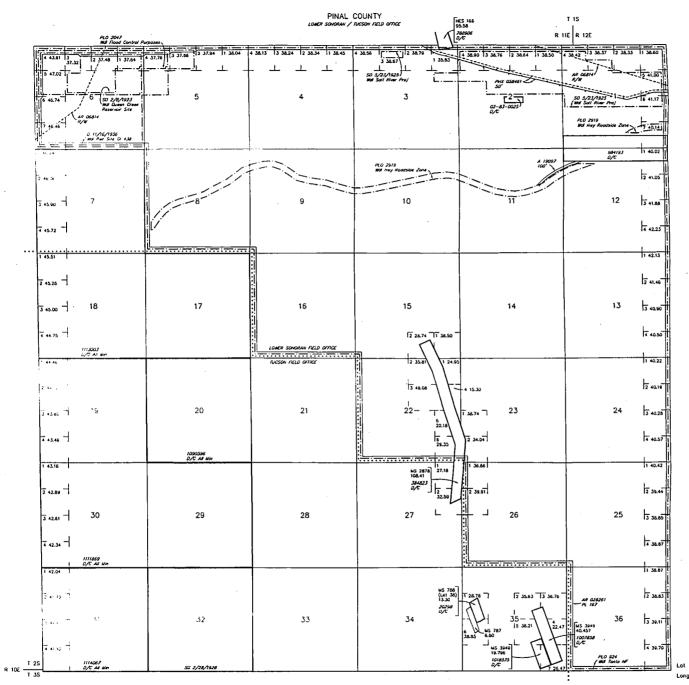
Pending Org =

Pend Org Decode =

Total Rows Returned: 0

NO WARRANTY IS MADE BY BLM FOR USE OF THE DATA FOR PURPOSES NOT INTENDED BY BLM

### TOWNSHIP 2 SOUTH RANGE 11 EAST OF THE GILA AND SALT RIVER MERIDIAN, ARIZONA



STATUS OF PUBLIC DOMAIN LAND AND MINERAL TITLES

INDEX	то	SE	GREGA	TED TRACTS
RESURVEY			ORIGIN	UL SURVEY
TRACT NO	1	T R SEC SUBDIVISIO		
	_			
	_		1	
	_			
_			•	

	ERS AFFECTING DISPOSAL OR USE OF TIED LANDS WITHDRAWN FOR CLASSIFICATION,
	WATER AND/OR OTHER PUBLIC PURPOSES,
	WATER AND/OR DIRER FUELD FORFICES
TEFER 10	THEER OF MISCELENIEDOS DOCOMENTS
WDS 596	NF
597	
	<u>~</u>
PHX 05 T	144 R/W RR & Station 200'
	: 51/251/2N1/2, N1/251/2
	: N1/2
	NE1/4NE1/4
	NWT/ANWT/ANWT/4
Sec 6	: NE1/4, SE1/4NW1/4, SW1/4
· · · · ·	
	· · · · · · · · · · · · · · · · · · ·
	·

33'12'10"N 111'09'57"W

 CURRENT TO
 NW
 GSR Mer

 5-9-2011
 ACAD
 T
 2 S

 R
 11 E
 R
 11 E

SCALE in chains 10 20 30 10 5 0

This plot is the Bureau's Record of Talk, and should be used only as a graphic display of the township survey date. Recards hereon do not reflect tible changes which may have been effected by latered movements of have or other bodies of water. Refer to the codottrid surveys for official survey information.