NOTICE!!

These documents have been scanned!

Do not place un-scanned documents beneath this notice!

Do not remove this notice from this file!

GPO Jacket No. 560-102
Print Order 61540
Rise Business Services, LLC
Job=AZ15 5/9/2019



Box Number= AZ15029



Claim Begin-End: AMC430525-AMC430525

1 Initial Receipt



REMARKS DATE CLOSED AMC# 430520

United States Department of the Interior Bureau of Land Management

Receipt

LANDS/RECREATION & PLANNING ONE N CENTRAL AVE PHOENIX, AZ 85004 -2203 Phone: 602-417-9200

No:

3239964

Transaction #: 3334520

Date of Transaction: 03/02/2015

CUSTOMER:

JEFFERY RUSSLER 1000 EL RENO AVE

CHICKASHA,OK 73018-1754 US



RAM

LINE #	QTY	DESCRIPTION	REMARKS	UNIT PRICE	TOTAL
1	1.00	LOCATABLE MINERALS / MINING CLAIMS- NEW,UNADJUD, ONE OR MORE AUTH NOS / NEW MINING CLAIMS LOCATION FEE CASES: AMC430525/\$37.00		- n/a -	37.00
2	1.00	LOCATABLE MINERALS / MINING CLAIMS- NEW,UNADJUD, ONE OR MORE AUTH NOS / NEW MINING CLAIM PROCESSING FEE CASES: AMC430525/\$20.00		- n/a -	20.00
3	1.00	LOCATABLE MINERALS / MINING CLAIMS- NEW,UNADJUD, ONE OR MORE AUTH NOS / NEW MINING CLAIMS MAINTENANCE FEE CASES: AMC430525/\$155.00		- n/a -	155.00
			TOTA	AL:	\$212.00

	PAYMENT INFORMATION							
1	AMOUNT:	212.00	POSTMARKED:	02/24/2015				
	TYPE:	CHECK	RECEIVED:	02/27/2015				
	CHECK NO:	3999						
	NAME:	RUSSLER, JEFFERY						
		1000 EL RENO AVE CHICKASHA OK 73018-1754 US						

REMARKS	

This receipt was generated by the automated BLM Collections and Billing System and is a paper representation of a portion of the official electronic record contained therein.

NOTICE!!

These documents have been scanned!

Do not place un-scanned documents beneath this notice!

Do not remove this notice from this file!

GPO Jacket No. 560-102 Print Order 61540 Rise Business Services, LLC Job=AZ15 5/9/2019



Box Number= AZ15029



Claim Begin-End: AMC430525-AMC430525

2 Correspondence



NO DOCUMENTS FOUND

NO DOCUMENTS FOUND NO DOCUMENTS FOUND

NOTICE!!

These documents have been scanned!

Do not place un-scanned documents beneath this notice!

Do not remove this notice from this file!

GPO Jacket No. 560-102 Print Order 61540 Rise Business Services, LLC Job=AZ15 5/9/2019



Box Number= AZ15029



Claim Begin-End: AMC430525-AMC430525

3 Transfers



NO DOCUMENTS FOUND

NO DOCUMENTS FOUND NO DOCUMENTS FOUND

NOTICE!!

These documents have been scanned! Do not place un-scanned documents beneath this notice! Do not remove this notice from this file!

> GPO Jacket No. 560-102 Print Order 61540 Rise Business Services, LLC Job=AZ15 5/9/2019



Box Number = AZ15029



Claim Begin-End: AMC430525-AMC430525

4 Annual Filings



Form 3830-2 (January 2017)

1. Mary Catherine

UNITED STATES DEPARTMENT OF THE INTERIOR BUREAU OF LAND MANAGEMENT

MAINTENANCE FEE WAIVER CERTIFICATION

AMC430525

430525

FORM APPROVED OMB NO. 1004-0114 Expires: January 31, 2020

BLM RECORDATION SERIAL NUMBER

SEE INSTRUCTIONS ON PAGE 2

- This small miner waiver is filed for the assessment year beginning on September 1, 2019 and ending on September 1, 2020
- The undersigned and all related parties owned ten or fewer mining claims, mill, or tunnel sites located and maintained on Federal lands in the United States of America on September 1, 2019
- The undersigned have performed the assessment work required by law for each mining claim listed prior to filing this waiver and understand that by filing this form, the undersigned must file an affidavit of assessment work with the Bureau of Land Management (BLM) by the December 30th following the filing of this waiver.
- The undersigned understand that if the assessment work obligation has not yet come due under 30 U.S.C. 28 (for those claims in their first assessment year only), a notice of intent to hold reciting this condition must be recorded by the December 30th following the filing of this waiver.
- The undersigned understand that mill and tunnel sites may also be listed on this waiver and be waived from payment of the maintenance fee, and that a notice of intent to hold for these sites is required to be filed with the BLM by the December 30th following the filing of this waiver.
- The undersigned understand and acknowledge that pursuant to 43 U.S.C. 1212 and 18 U.S.C. 1001, the filing or recording of a false, fictitious, or fraudulent document with the BLM may result in a fine of up to \$250,000, a prison term not to exceed five years, or both
- The mining claims, mill or tunnel sites for which this waiver from payment of the maintenance fees is requested are:

CLAIM OR SITE NAME

2.		
3.		
4.		PHOENIX.
5.		
6.		VED THE OFFEIG ARIZONA
7.		20
8.		
9.		w 14
10.		
The owner(s) (claimants) of the above mining claims and sites are:		
•	1 /1	1 1 1
Jeffery B. Russler	(fg/1-31)	Jan C
(Owner's Name - Please Print)	, ,	er's Signature)
1000 El Reno Ave	Chickasha	Ok 73018
(Owner's Mailing Address)	(City)	(State) (Zip Code
(Owner's Mailing Address) AC 48 ENTERED SE	73 FP 0 9 2019	(State) (Zip Code
(Owner's Mailing Address) AC 48 ENTERED 55	73 FP 0 9 2019	
(Owner's Mailing Address) ENTERED SE (Owner's Name - Please Print)	(City)	er's Signature)
(Owner's Mailing Address) ENTERED CE (Owner's Name - Please Print) (Owner's Mailing Address)	(City)	er's Signature) (State) (Zip Code
(Owner's Mailing Address) ENTERED SE (Owner's Name - Please Print) (Owner's Mailing Address) (Owner's Name - Please Print)	(City) (Own (City)	er's Signature) (State) (Zip Code

(Owner's Name - Please Print)	(Owner's Signature)			
(Owner's Mailing Address)	(City)	(State)	(Zip Code)	
(Owner's Name - Please Print)	(Own	ner's Signature)		
(Owner's Mailing Address)	(City)	(State)	(Zip Code)	
(Owner's Name - Please Print)	(Owr	ner's Signature)		
(Owner's Name - Please Print) (Owner's Mailing Address)		ner's Signature)	(Zip Code)	
<u> </u>	(City)		(Zip Code)	

INSTRUCTIONS

18 U.S.C. 1001 and 43 U.S.C. 1212 make it a crime for any person knowingly and willfully to make to any department or agency of the United States any

- 1. This certification is made under the provisions of 43 U.S.C. § 1744 and 30 U.S.C. §28-28k and the regulations thereunder (43 CFR Part 3830).
- 2. The claimant(s) must fill in the dates in paragraph 1 for the beginning and ending of the assessment year for which this waiver is sought.
- 3. The claimant(s) must fill in the date in paragraph 2 for the beginning of the assessment year for which this waiver is sought.
- 4. All claim and site names and BLM serial numbers must be listed for the mining claims, mill sites, and tunnel sites for which the waiver is sought.
- 5. All owners of the mining claims, mill sites, and tunnel sites and their addresses must be given.

false, fictitious or fraudulent statements or representations as to any matter within its jurisdiction.

- 6. This waiver form must be signed by all the claimants or their designated agent, in original form. If an agent is designated, a notarized designation of agent, signed by all of the claimants with proper address given, must be submitted with this waiver.
- 7. This form must be filed no later than September 1st for the upcoming assessment year in the BLM State Office where the mining claims or sites are recorded, or the waiver cannot be granted by the BLM. (Example: To obtain a waiver for the assessment year 2012, which begins on September 1, 2011, you must qualify for and file for a waiver no later than September 1, 2011, in the proper BLM State Office.)
- 8. For all mining claims which require assessment work, you must record an affidavit of labor on or before the December 30th immediately following the filing of this waiver. For all other mining claims or sites waived, you must record a notice of intent to hold on or before the December 30th immediately following the filing of this waiver.
- 9. Mill and tunnel sites may also be listed on this waiver and be waived from payment of the maintenance fee. A notice of intent to hold for these sites is required to be filed by the December 30th following the filing of this waiver.

FOR OFFICIAL USE ONLY

Form 3830-4 (January 2017)

UNITED STATES DEPARTMENT OF THE INTERIOR BUREAU OF LAND MANAGEMENT

430525

FORM APPROVED OMB NO.: 1004-0114 Expires: January 31, 2020

AFFIDAVIT OF ANNUAL ASSESSMENT WORK

WHEN RECORDED, MAIL DOCUMENT TO:	
NAME: Jeffery B. Russler	
ADDRESS: 1000 El Reno Ave	
CITY, STATE, ZIP: Chickasha,Oklahoma 73018	
	FOR COUNTY RECORDER'S USE
	No. of Claims 1
	x \$10/claim
TO ALL WHOM IT MAY CONCERN:	Total due BLM \$ 10.00
1. The undersigned certifies that at least \$100 per classimprovements, or equivalent value added, as the annual September 1, 2019 for the following contiguous unput yavapai, in the State of Arizona	assessment work for the assessment

BLM Serial No.	Name of Claim	Tp Exar	Rg nple: 131	Sec N 5E 14 1	Mer MDM	County Recordation Book and Page No.	Co. Recording
AMC430525	Mary Catherine	9.5N	2E	21	GSR	2014-0057158	12/18/14
						7	T.
						0 3	7>
						AUG I	REC
						AR	Z P
						ARIZOHA	30 0
						A 5	
							(1)


#4338195



2. Type of labor and improvements (specify what was done and give the total value for that labor and improvement to show at least \$100 for each claim). If a geological, geochemical, or geophysical survey was performed, as per 30 U.S.C. 28-1, reference the title of the report of survey, give cost and date of the survey and report, and indicate it was filed with the County Recorder:

Description of Work Performed	Value of Work Performed	Date Work Was Performed
Road Repair and Sampling	\$100.00	12/01 to 12/10 2017

Name (please print) Jeffery B. Russler	Current Mailing Address (please print) 1000 El Reno Ave Chickasha, Oklahoma 73018
Name and mailing address of ea	ch person who holds and claims the subject mining claim(s) for the valua sure to indicate if there is a change of address:
Name (please print) Jeffery B. Russler	Current Mailing Address (please print) 1000 El Reno Ave Chickasha, Oklahoma 73018
	t on the date of December 10 , 20 17, all monum



claim(s).
I hereby certify under penalty of perjury under the laws of the State of Arizona that the foregoing statements are true and correct:
Signature of person responsible for above statement) Date: 7/16/18
Title 18 U.S.C. 1001 and 43 U.S.C. 1212 make it a crime for any person knowingly and willfully to make to any department or agency of the United States any false, fictitious or fraudulent statements or representations as to any matter within its jurisdiction.
SUBSCRIBED AND SWORN TO before me, this
INSTRUCTIONS
 This is an optional form that may be used to satisfy the requirements for the Bureau of Land Management (BLM) under the provisions of 43 U.S.C. §1744 and 30 U.S.C. §28-28d and the regulations thereunder (43 CFR part 3835). Since local and State laws may vary, you should contact your local and State agencies where the claims are located to ensure all applicable laws and requirements are satisfied. The claimant(s) must fill in the date in paragraph 1 for the applicable assessment year and the county and state where the claims are located. All claim names, BLM serial numbers, legal descriptions, and original county recording information must be listed for the claims pertaining to this assessment notice. The claimant(s) must complete paragraph 2 listing all labor or improvements which was performed on or did benefit the subject mining alrips. The claims all labor or improvements which was performed on or did
amount of labor or improvements can be listed, but the total expenditure must equal at least \$100 for each claim. The names and current mailing addresses of the person(s) performing the labor shall be listed in paragraph 3. The name and current mailing address of each owner (claimant) of the claims shall be listed in paragraph 4. The mailing address shall be the owner's address and not the address of an agent or anyone restressers by the claimant.
Be sure to note if there has been a change of address. 7. Paragraph 5 shall be completed to show the date it was verified that all monuments required by aw were properly erected, all notices were posted, and that corners were appropriately designated for all claims listed. 8. An exact legible reproduction or duplicate (other than microfilm or other electronic media) of this affidavit or
must be filed with the BLM on or before December 30 of the calendar year in which the assessment year ends. For mill or tunnel sites, a separate notice of intent to hold must be filed with the BLM on or before December 30. Requirements for filing a notice of intent to hold can be found at 43 CFR 3835 33
9. A processing fee of \$10 for each claim listed must be remitted to the BLM along with this or any other affidavit

markings sufficient to appropriately designate the corner of the claim to which it pertains and the name of the

of assessment work.

NOTICES

THE PRIVACY ACT and 43 CFR 2.223(d) require that you be furnished with the following information in connection with the information requested by this form.

AUTHORITY: 30 U.S.C. §28-28d and 43 CFR part 3835 permit collection of the information requested by this form.

PRINCIPAL PURPOSE: The BLM will use the information you provide to document compliance with 43 U.S.C. 1744 and that assessment work has been completed in accordance with 30 U.S.C. § 28-28d and 43 CFR part 3835 in lieu of paying the maintenance fee for the mining claims listed on this form.

ROUTINE USES: The BLM will only disclose this information in accordance with the provisions at 43 CFR 2.231(b) and (c).

EFFECT OF NOT PROVIDING INFORMATION: Disclosure of the requested information is required by 30 U.S.C. § 28-28d and 43 CFR part 3835 for claimants qualified to perform assessment work in lieu of paying the maintenance fee. Failure to submit all the requested information or to complete this form will delay the BLM's processing of the form and may preclude the BLM's acceptance of the assessment work information, which may result in forfeiture of the mining claim(s) by the claimant.

THE PAPERWORK REDUCTION ACT requires us to inform you that:

magagaga a cost i

Use of this form is optional. You must perform assessment if a waiver to pay the maintenance fee has been requested. This form is provided to help you attest that annual assessment work has been completed in lieu of paying the maintenance fee for your claim(s). Submission of the requested information is necessary to obtain or retain a benefit.

You do not have to respond to this or any other Federal agency-sponsored information collection unless it displays a valid OMB control number.

BURDEN HOURS STATEMENT: The estimated public reporting burden for this form is 30 minutes per response, including the time for reviewing instructions, gathering and maintaining data, and completing and reviewing the form. You may submit comments regarding the burden estimate or any other aspect of this form to: U.S. Department of the Interior, Bureau of Land Management (1004-0114), Bureau Information Collection Clearance Officer (WO-630), 1849 C Street, N.W., Room 2134LM, Washington, D.C. 20240.

When Recorded Mail To: See page 2

2018-0037391 ADL 07/20/2018 11.29:27 AM Page: Leslie M. Hoffman OFFICIAL RECORDS OF YAVAPAI COUNTY JEFFERY RUSSLER

羅川 別でいてはているない はないかん だいかんにんりょん どうないん デルルウイ風ル

AFFIDAUTT OF ANNUAL ASSESSMENT Work

PHOENIX, ARIZONA

Jeffery Russler 1000 EL REND Chichisha OK 73018

OKLAHOMA CITY OK 730 13 AUG 2018 PM 5 L



BLM

AZ STATE OFFICE

ONE N CENTRAL AVE SUITE 800

Phy AZ 85004-4427

ZIII AUG 16 P 2:50 PHOENIX. ARIZONA

05004-442700

United States Department of the Interior Bureau of Land Management

Receipt

DIV OF LANDS, MINRLS & ENERGY ONE N CENTRAL AVE PHOENIX, AZ 85004 -4427 Phone: 602-417-9200

CHICKASHA,OK 73018-1754 US

No:

4238195

Transaction #: 4353585
Date of Transaction: 08/17/2018

CUSTOMER:

JEFFERY RUSSLER
1000 EL RENO AVE

LINE #	QTY	DESCRIPTION	REMARKS	UNIT PRICE	TOTAL
1	1.00	LOCATABLE MINERALS / MINING CLAIMS- NOT NEW-UNADJUD,ONE AUTH NO. ONLY / MINING CLAIM MONEY RECEIVED CASES: AMC430525/\$10.00	POL 2018/1	- n/a -	10.00
			TOTA	AL:	\$10.00

	PAYMENT INFORMATION						
1	AMOUNT:	10.00	POSTMARKED:	N/A			
	TYPE:	CHECK	RECEIVED:	08/16/2018			
	CHECK NO:	4115					
	NAME:	RUSSLER, JEFFERY					
		1000 EL RENO AVE					
		CHICKASHA OK 73018-1754 US					

REMARKS	

This receipt was generated by the automated BLM Collections and Billing System and is a paper representation of a portion of the official electronic record contained therein.

Form 3830-2 (January 2017)

UNITED STATES DEPARTMENT OF THE INTERIOR BUREAU OF LAND MANAGEMENT

MAINTENANCE FEE WAIVER CERTIFICATION

FORM APPROVED OMB NO. 1004-0114 Expires: January 31, 2020

SEE INSTRUCTIONS ON PAGE 2

- This small miner waiver is filed for the assessment year beginning on September 1, 2018 and ending on September 1, 2019
- The undersigned and all related parties owned ten or fewer mining claims, mill, or tunnel sites located and maintained on Federal lands in the United States of America on September 1, 2018
- The undersigned have performed the assessment work required by law for each mining claim listed prior to filing this waiver and understand that by filing this form, the undersigned must file an affidavit of assessment work with the Bureau of Land Management (BLM) by the December 30th following the filing of this waiver.
- 4. The undersigned understand that if the assessment work obligation has not yet come due under 30 U.S.C. 28 (for those claims in their first assessment year only), a notice of intent to hold reciting this condition must be recorded by the December 30th following the filing of this waiver.
- The undersigned understand that mill and tunnel sites may also be listed on this waiver and be waived from payment of the maintenance fee, and that a notice of intent to hold for these sites is required to be filed with the BLM by the December 30th following the filing of this waiver.
- The undersigned understand and acknowledge that pursuant to 43 U.S.C. 1212 and 18 U.S.C. 1001, the filing or recording of a false, fictitious, or fraudulent document with the BLM may result in a fine of up to \$250,000, a prison term not to exceed five years, or both.
- The mining claims, mill or tunnel sites for which this waiver from payment of the maintenance fees is requested are:

CLAIM OR SITE NAME	,/	BLM RECORI	DATION SERIA	L NUMBER
· Mary Catherine		AMC430525		
2.				
3.				
l.				
i.		-0	8 B	
		3	3 3	
		2	E NR	
).		×	20	
).		ARIZ	= = <	
0.		17(0 9	
The owner(s) (claimants) of the above mining claims and sites are:		ANA	6-9 mil	
the owner(s) (craimants) of the above mining craims and sites are.	,	7	3	
Jeffery B. Russler	111-	Mohn (Owner's S		
(Owner's Name - Please Print)	71/19	(Owner's S	ignature)	
1000 El Reno Ave	Chickasha		Ok	73018
(Owner's Mailing Address)	(0	City)	(State)	(Zip Code)
(Owner's Name - Please Print)		(Owner's S	ignature)	
(,	
(Owner's Mailing Address)	(0	City)	(State)	(Zip Code)
(Owner's Name - Please Print)		(Owner's S	ignature)	
(Owner's Mailing Address)		City)	(State)	(Zin Coda)
(Owner's Mailing Address)))	City)	(State)	(Zip Code)
(Owner's Name - Please Print)		(Owner's S	ignature)	
	U8	NITER	EN	
(Owner's Mailing Address)	(City)	(State)	(Zip Code)
Continued on page 2)		SEP 05 2	118	

(Owner's Name - Please Print)	(Owner's Signature)			
(Owner's Mailing Address)	(City)	(State)	(Zip Code)	
(Owner's Name - Please Print)	(Own	er's Signature)		
(Owner's Mailing Address)	(City)	(State)	(Zip Code)	
(Owner's Name - Please Print)	(Own	er's Signature)		
(Owner's Mailing Address)	(City)	(State)	(Zip Code)	
(Owner's Name - Please Print)	(Own	er's Signature)		
(Owner's Mailing Address)	(City)	(State)	(Zip Code)	

INSTRUCTIONS

- 1. This certification is made under the provisions of 43 U.S.C. § 1744 and 30 U.S.C. §28-28k and the regulations thereunder (43 CFR Part 3830).
- 2. The claimant(s) must fill in the dates in paragraph 1 for the beginning and ending of the assessment year for which this waiver is sought.
- 3. The claimant(s) must fill in the date in paragraph 2 for the beginning of the assessment year for which this waiver is sought.
- 4. All claim and site names and BLM serial numbers must be listed for the mining claims, mill sites, and tunnel sites for which the waiver is sought.
- 5. All owners of the mining claims, mill sites, and tunnel sites and their addresses must be given.

false, fictitious or fraudulent statements or representations as to any matter within its jurisdiction.

- 6. This waiver form must be signed by all the claimants or their designated agent, in original form. If an agent is designated, a notarized designation of agent, signed by all of the claimants with proper address given, must be submitted with this waiver.
- 7. This form must be filed no later than September 1st for the upcoming assessment year in the BLM State Office where the mining claims or sites are recorded, or the waiver cannot be granted by the BLM. (Example: To obtain a waiver for the assessment year 2012, which begins on September 1, 2011, you must qualify for and file for a waiver no later than September 1, 2011, in the proper BLM State Office.)
- 8. For all mining claims which require assessment work, you must record an affidavit of labor on or before the December 30th immediately following the filing of this waiver. For all other mining claims or sites waived, you must record a notice of intent to hold on or before the December 30th immediately following the filing of this waiver.
- 9. Mill and tunnel sites may also be listed on this waiver and be waived from payment of the maintenance fee. A notice of intent to hold for these sites is required to be filed by the December 30th following the filing of this waiver.

Prester 1000 EL Levo Chichasha Ok 73018

BLM AZ STATE OFFICE

2018 JUL 20 P 1: 37

PHOENIX, ARIZONA



BLM One North Central Ave Suite 800 Phy AZ 85004-4427



Form 3830-2 (January 2017)

UNITED STATES DEPARTMENT OF THE INTERIOR BUREAU OF LAND MANAGEMENT

MAINTENANCE FEE WAIVER CERTIFICATION

FORM APPROVED OMB NO. 1004-0114 Expires: January 31, 2020

SEE INSTRUCTIONS ON PAGE 2

- 1. This small miner waiver is filed for the assessment year beginning on September 1, 2017 and ending on September 1, 2018
- The undersigned and all related parties owned ten or fewer mining claims, mill, or tunnel sites located and maintained on Federal lands in the United States of America on September 1, 2017
- 3. The undersigned have performed the assessment work required by law for each mining claim listed prior to filing this waiver and understand that by filing this form, the undersigned must file an affidavit of assessment work with the Bureau of Land Management (BLM) by the December 30th following the filing of this waiver.
- 4. The undersigned understand that if the assessment work obligation has not yet come due under 30 U.S.C. 28 (for those claims in their first assessment year only), a notice of intent to hold reciting this condition must be recorded by the December 30th following the filing of this waiver.
- 5. The undersigned understand that mill and tunnel sites may also be listed on this waiver and be waived from payment of the maintenance fee, and that a notice of intent to hold for these sites is required to be filed with the BLM by the December 30th following the filing of this waiver.
- 6. The undersigned understand and acknowledge that pursuant to 43 U.S.C. 1212 and 18 U.S.C. 1001, the filing or recording of a false, fictitious, or fraudulent document with the BLM may result in a fine of up to \$250,000, a prison term not to exceed five years, or both.
- 7. The mining claims, mill or tunnel sites for which this waiver from payment of the maintenance fees is requested are:

CLAIM OR SITE NAME	/ BLM REC	ORDATION SERIA	L NUMBER		
Mary Catherine	• AMC430525	AMC430525			
2.					
3.	24.0	74.			
4.	32.75		30		
5.	1		r .		
6.					
7.		\$ 20	E C		
8.	1.0	> W	ren -		
9.	受験	N A	CO CO		
10.		£ + 7			
The owner(s) (claimants) of the above mining claims and sites are: Jeffery B. Russler		And S			
(Owner's Name - Please Print)	(Owner	er's Signature)			
1000 El Reno Ave	Chickasha	Ok	73018		
(Owner's Mailing Address)	(City)	(State)	(Zip Code)		
(Owner's Mailing Address) (Owner's Name - Please Print)	(City)				
	(City)	(State)			
(Owner's Name - Please Print)	(City) (Owne	(State)	(Zip Code)		
(Owner's Name - Please Print) (Owner's Mailing Address)	(City) (Owne	er's Signature) (State)	(Zip Code)		
(Owner's Name - Please Print) (Owner's Mailing Address) (Owner's Name - Please Print)	(City) (Owned) (City) (Owned)	r's Signature) (State)	(Zip Code)		


(Owner's Name - Please Print)	(Owner's Signature)			
(Owner's Mailing Address)	(City)	(State)	(Zip Code	
(Owner's Name - Please Print)	(Owr	ner's Signature)		
(Owner's Mailing Address)	(City)	(State)	(Zip Code)	
(Owner's Name - Please Print)	(Owi	ner's Signature)		
(Owner's Mailing Address)	(City)	(State)	(Zip Code	
(Owner's Name - Please Print)	(Owi	ner's Signature)		
(Owner's Mailing Address)	(City)	(State)	(Zip Code	

INSTRUCTIONS

- 1. This certification is made under the provisions of 43 U.S.C. § 1744 and 30 U.S.C. §28-28k and the regulations thereunder (43 CFR Part 3830).
- 2. The claimant(s) must fill in the dates in paragraph 1 for the beginning and ending of the assessment year for which this waiver is sought.
- 3. The claimant(s) must fill in the date in paragraph 2 for the beginning of the assessment year for which this waiver is sought.
- 4. All claim and site names and BLM serial numbers must be listed for the mining claims, mill sites, and tunnel sites for which the waiver is sought.
- 5. All owners of the mining claims, mill sites, and tunnel sites and their addresses must be given.

false, fictitious or fraudulent statements or representations as to any matter within its jurisdiction.

- 6. This waiver form must be signed by all the claimants or their designated agent, in original form. If an agent is designated, a notarized designation of agent, signed by all of the claimants with proper address given, must be submitted with this waiver.
- 7. This form must be filed no later than September 1st for the upcoming assessment year in the BLM State Office where the mining claims or sites are recorded, or the waiver cannot be granted by the BLM. (Example: To obtain a waiver for the assessment year 2012, which begins on September 1, 2011, you must qualify for and file for a waiver no later than September 1, 2011, in the proper BLM State Office.)
- 8. For all mining claims which require assessment work, you must record an affidavit of labor on or before the December 30th immediately following the filing of this waiver. For all other mining claims or sites waived, you must record a notice of intent to hold on or before the December 30th immediately following the filing of this waiver.
- Mill and tunnel sites may also be listed on this waiver and be waived from payment of the maintenance fee. A notice of intent to hold for these sites is required to be filed by the December 30th following the filing of this waiver.



Form 3830-4 (January 2017)

UNITED STATES DEPARTMENT OF THE INTERIOR BUREAU OF LAND MANAGEMENT

430525

FORM APPROVED OMB NO.: 1004-0114 Expires: January 31, 2020

AFFIDAVIT OF ANNUAL ASSESSMENT WORK

WHEN RECORD	DED, MAIL DOCUMENT	TO:					
NAME: Jeffery	B. Russler						
ADDRESS: 1000	0 El Reno Ave		_				
CITY, STATE, ZIP: Chickasha,Oklahoma 73018							
					FOR CO	UNTY RECORDER'S	SUSE
						No. of Claims 1	
						x \$10/claim	
	IT MAY CONCERN:					Total due BLM \$ 10	.00
september 1,	or equivalent value ad 2018 for the following, in the States	ng contig e of Oklaho	uous un ma	patente	d mining	claim(s), located in t	the County of
BLM Serial No.	Name of Claim	Tp Exa	Rg mple: 131	Sec N 5E 14	Mer MDM	County Recordation Book and Page No.	Co. Recording Date
AMC430525	Mary Catherine	9.5N	2E	21	GSR	2014-0057158	12/18/14
- 10 m	· · ·						
						2 3	7
3							
	r有 位置 二十	#	390	59	327	3 7	REGEIVE
Continued on page 2) '	10		AT	9/6/	117	ZONA	7 7 7

2. Type of labor and improvements (specify what was done and give the total value for that labor and improvement to show at least \$100 for each claim). If a geological, geochemical, or geophysical survey was performed, as per 30 U.S.C. 28-1, reference the title of the report of survey, give cost and date of the survey and report, and indicate it was filed with the County Recorder:

Description of Work Performed	Value of Work Performed	Date Work Was Performed
Road Repair and Sampling	\$100.00	12/15 to 12/24 2016
		www.co.co.co.co

Current Mailing Address (please print) 1000 El Reno Ave Chickasha, Oklahoma 73018
person who holds and claims the subject mining claim(s) for the valuabe to indicate if there is a change of address:
Current Mailing Address (please print) 1000 El Reno Ave Chickasha, Oklahoma 73018
on the date of December 24

markings sufficient to appropriately designate the corner of the claim to whe claim(s).	hich it pertains and the name of the
I hereby certify under penalty of perjury under the laws of the State of foregoing statements are true and correct: Date:	Oklahoma that the
Title 18 U.S.C. 1001 and 43 U.S.C. 1212 make it a crime for any person knowingly and agency of the United States any false, fictitious or fraudulent statements or representations	willfully to make to any department or as to any matter within its jurisdiction.
Notary Block	
SUBSCRIBED AND SWORN TO before me, this 15+ day of August	20 17
By: 300 Rollin	
By: Signature of Affiant)	
Title: Commercial Loan Assistant	
My Commission Expires: 6-28-19	ZACHARY ROBBINS Notary Public State of Oklahoma Commission # 15008167
	My Commission Expires Aug 28, 2019
INSTRUCTIONS	
 This is an optional form that may be used to satisfy the requirements for the under the provisions of 43 U.S.C. §1744 and 30 U.S.C. §28-28d and the regi 3835). Since local and State laws may vary, you should contact your local a are located to ensure all applicable laws and requirements are satisfied. The claimant(s) must fill in the date in paragraph 1 for the applicable assessment where the claims are located. All claim names, BLM serial numbers, legal descriptions, and original count listed for the claims pertaining to this assessment notice. The claimant(s) must complete paragraph 2 listing all labor or improvements benefit the subject mining claims. The value and date of the labor or improvements can be listed, but the total expenditure must. The names and current mailing addresses of the person(s) performing the laboration of labor or improvements can be listed, but the total expenditure must. The name and current mailing addresses of each owner (claimant) of the claims mailing address shall be the owner's address and not the address of an agent. Be sure to note if there has been a change of address. Paragraph 5 shall be completed to show the date it was verified that all monu erected, all notices were posted, and that corners were appropriately designate. An exact legible reproduction or duplicate (other than microfilm or other election another type of affidavit of assessment work that you file or will file in the comust be filed with the BLM on or before December 30 of the calendar year in For mill or tunnel sites, a separate notice of intent to hold must be filed with the Requirements for filing a notice of intent to hold can be found at 43 CFR 383 9. A processing fee of \$10 for each claim listed must be remitted to the BLM and of assessment work. 	ulations thereunder (43 CFR part and State agencies where the claims ment year and the county and state by recording information must be swhich was performed on or did ements must also be listed. The total at equal at least \$100 for each claim. For shall be listed in paragraph 3. It is shall be listed in paragraph 4. The or anyone representing the claimant. Interpretation of this affidavit or punty where each claim is rocated, in which the agreesment year ends. The BLM on the before December 30.

When Recorded Mail To: See page 2

2017-0040094 ADL
08/07/2017 12:1.24 PM Page: 1 of A
Leslie M. Hoffman
OFFICIAL RECORDS OF YAVAPAI COUNTY \$15.00
JEFFERY RUSSLER

AFFIDAUTT OF ANNUAL ASSESSMENT WORK

BLM AZ STATE OFFICE

Russler
1000 EL Revo
Chickasha Ok 73018

WORLE OF 1166

THE WIX. ARIZON

T

OKLAHOMA CITY OK 730

21 AUG 2017 PM-4 L



BLM

ONE North Central AVE STE 800

Phoenix Az 85004-4427

85004-442700

United States Department of the Interior Bureau of Land Management

Receipt

DIV OF LANDS, MINRLS & ENERGY ONE N CENTRAL AVE PHOENIX, AZ 85004 -4427 Phone: 602-417-9200

No:

3959227

Transaction #: 4069040
Date of Transaction: 08/25/2017

CUSTOMER:

JEFFERY RUSSLER
1000 EL RENO AVE
CHICKASHA,OK 73018-1754 US

LINE #	QTY	DESCRIPTION	REMARKS	UNIT PRICE	TOTAL
1	1.00	LOCATABLE MINERALS / MINING CLAIMS- NOT NEW-UNADJUD,ONE AUTH NO. ONLY / MINING CLAIM MONEY RECEIVED CASES: AMC430525/\$10.00	POL 2017/1	- n/a -	10.00
			TOTA	AL:	\$10.00

PAYMENT INFORMATION						
1	AMOUNT:	10.00	POSTMARKED:	08/21/2017		
	TYPE:	CHECK	RECEIVED:	08/24/2017		
	CHECK NO:	4094				
	NAME:	RUSSLER, JEFFERY				
		1000 EL RENO AVE				
	* in	CHICKASHA OK 73018-1754 US				

REMARKS	

This receipt was generated by the automated BLM Collections and Billing System and is a paper representation of a portion of the official electronic record contained therein.

When Recorded, MAIL TO:

See page 2

2016-0038571 ADL 08/08/2016 10:4 AM Page: 1 of 4 Leslie M. Hoffman, OFFICIAL RECORDS OF YAVAPAI COUNTY \$15.00 JEFFERY RUSSLER Page: 1 of 4

430525

AFFIDAVIT OF ANNUAL ASSESS MENT WORK

PHOENIX, ARIZONA

Form 3830-4 (October 2013)

(Continued on page 2)

UNITED STATES DEPARTMENT OF THE INTERIOR BUREAU OF LAND MANAGEMENT

FORM APPROVED OMB NO.: 1004-0114 Expires: October 31, 2016

AFFIDAVIT OF ANNUAL ASSESSMENT WORK

NAME: Jeffery B	Russler						
DDRESS: 1000 EL Reno Ave							
CITY, STATE, ZIP	Chickasha,Oklahoma,73	3018	_		FOR CO	UNTY RECORDER'S	USE
			I			No. of Claims 1	
						x \$10/claim	
						Total due BLM \$ 10.	00
September 1,	for the follow	ing configu	e annua	aim wall assess	ment w	ork for the assessmen claim(s), located in t	t 1:
Yavapai Yavapai	for the follow, in the Sta	te of Arizon	e annua lous unp	l assess patented	ment wo	claim(s), located in t	t year endi he County
Yavapai LM Serial No.	for the follow, in the Sta	te of Arizon	e annua ious unp ia	l assess patented	ment wo	claim(s), located in t	t 1:
Yavapai ELM Serial No. AMC430525	name of Claim	ring contiguate of Arizon Tp Exam	Rg	Sec 15E 14 M	Mer	County Recordation Book and Page No.	t year endi the County
Yavapai SLM Serial No.	name of Claim	ring contiguate of Arizon Tp Exam	Rg	Sec 15E 14 M	Mer	County Recordation Book and Page No.	t year endi the County
Yavapai BLM Serial No. AMC430525	name of Claim	ring contiguate of Arizon Tp Exam	Rg	Sec 15E 14 M	Mer	County Recordation Book and Page No. 2014-0057158	Date 12/18/14
Yavapai BLM Serial No. AMC430525	name of Claim	ring contiguate of Arizon Tp Exam	Rg	Sec 15E 14 M	Mer	County Recordation Book and Page No. 2014-0057158	Date 12/18/14
Yavapai BLM Serial No. AMC430525	Name of Claim Mary Catherine	ring contiguate of Arizon Tp Exam	Rg	Sec 15E 14 M	Mer	County Recordation Book and Page No. 2014-0057158	Date 12/18/14
Yavapai BLM Serial No. AMC430525	name of Claim	ring contiguate of Arizon Tp Exam	Rg	Sec 15E 14 M	Mer	County Recordation Book and Page No. 2014-0057158	Date 12/18/14
September 1, Yavapai BLM Serial No. AMC430525	Name of Claim Mary Catherine	ring contiguate of Arizon Tp Exam	Rg	Sec 15E 14 M	Mer	County Recordation Book and Page No. 2014-0057158	Date 12/18/14

RECEIPT # 3640289

2. Type of labor and improvements (specify what was done and give the total value for that labor and improvement to show at least \$100 for each claim). If a geological, geochemical, or geophysical survey was performed, as per 30 U.S.C. 28-1, reference the title of the report of survey, give cost and date of the survey and report, and indicate it was filed with the County Recorder:

Description of Work Performed	Value of Work Performed	Date Work Was Performed
Road Repair on Washouts Sampling	\$100.00	3/11 to 3/25 2016
		a company

3.	Name and mailing address of each person who performed the labor and improvements:
----	---

Name (please print) Jeffery B Russler	Current Mailing Address (please print) 1000 El Reno Ave Chickasha, Oklahoma, 73018

4. Name and mailing address of each person who holds and claims the subject mining claim(s) for the valuable minerals contained therein. Be sure to indicate if there is a change of address:

Name (please print) Jeffery B Russler				
		70	3	<u> </u>
			=	-
		<u> </u>	_ಹ_	78
500 T		<u> </u>	<u>2</u>	<u> 38</u>
		<u> 22</u>		7
C 4		707		<u> </u>
		Α	39	CE

5. The undersigned testifies that on the date of March 25, all monuments required by law were erected upon the subject claim(s), and all notices required by law were posted on the subject claim(s) or copies thereof were in place, and at said date, each corner monument bore or contained

markings sufficient to appropriately designate the corner of the claim to which it pertains and the name of the claim(s). I hereby certify under penalty of perjury under the laws of the State of Oklahoma that the foregoing statements are true and correct: ___ Date: 8/4/16 of person responsible for above statement) Title 18 U.S.C. 1001 and 43 U.S.C. 1212 make it a crime for any person knowingly and willfully to make to any department or agency of the United States any false, fictitious or fraudulent statements or representations as to any matter within its jurisdiction. Notary Block PAMELA S. COOPER **Notary Public** State of Oklahoma Commission # 00002595 My Commission Expires Feb 14, 2020 INSTRUCTIONS 1. This is an optional form that may be used to satisfy the requirements for the Bureau of Land Management (BLM) under the provisions of 43 U.S.C. §1744 and 30 U.S.C. §28-28d and the regulations thereunder (43 CFR part 3835). Since local and State laws may vary, you should contact your local and State agencies where the claims are located to ensure all applicable laws and requirements are satisfied. 2. The claimant(s) must fill in the date in paragraph 1 for the applicable assessment year and the county and state where the claims are located. 3. All claim names, BLM serial numbers, legal descriptions, and original county recording information must be listed for the claims pertaining to this assessment notice. 4. The claimant(s) must complete paragraph 2 listing all labor or improvements which was performed on or did benefit the subject mining claims. The value and date of the labor or improvements must also be listed. The total amount of labor or improvements can be listed, but the total expenditure must equal at least \$100 for each claim. 5. The names and current mailing addresses of the person(s) performing the labor shall be listed in paragraph 3. 6. The name and current mailing address of each owner (claimant) of the claims shall be listed in paragraph 4. The mailing address shall be the owner's address and not the address of an agent or anyone representing the claimant. Be sure to note if there has been a change of address. 7. Paragraph 5 shall be completed to show the date it was verified that all monuments required by law were properly erected, all notices were posted, and that corners were appropriately designated for all claims listed. 8. An exact-legible reproduction or duplicate (other than microfilm or other electronic media) of this affidavit or another type of affidavit of assessment work that you file or will file in the county where each claim is located, must be filed with the BLM on or before December 30 of the calendar year in which the assessment year ends. For mill or tunnel sites, a separate notice of intent to hold must be filed with the BLM on or before December 30. Requirements for filing a notice of intent to hold can be found at 43 CFR 3835.33. A processing fee of \$10 for each claim listed must be remitted to the BLM along with this or any other affidavit of assessment work.

PHOENIX, ARIZONA

(Form 3830-4, page 3)

NOTICES

THE PRIVACY ACT and 43 CFR 2.48(d) require that you be furnished with the following information in connection with the information requested by this form.

AUTHORITY: 30 U.S.C. §28-28d and 43 CFR part 3835 permit collection of the information requested by

PRINCIPAL PURPOSE: The BLM will use the information you provide to document compliance with 43 U.S.C. 1744 and that assessment work has been completed in accordance with 30 U.S.C. § 28-28d and 43 CFR part 3835 in lieu of paying the maintenance fee for the mining claims listed on this form.

ROUTINE USES: The RLM will only disclose this information in accordance with the provisions at 43 CFR 2.56(b) and (c).

EFFECT OF NOT PROVIDING INFORMATION: Disclosure of the requested information is required by 30 U.S.C. § 28-28d and 43 CFR part 3835 for claimants qualified to perform assessment work in lieu of paying the maintenance fee. Failure to submit all the requested information or to complete this form will delay the BLM's processing of the form and may preclude the BLM's acceptance of the assessment work information, which may result in forfeiture of the mining claim(s) by the claimant.

THE PAPERWORK REDUCTION ACT requires us to inform you that:

Use of this form is optional. You must perform assessment if a waiver to pay the maintenance fee has been requested. This form is provided to help you attest that annual assessment work has been completed in lieu of paying the maintenance fee for your claim(s). Submission of the requested information is necessary to obtain or retain a benefit.

You do not have to respond to this or any other Federal agency-sponsored information collection unless it displays a valid OMB control number.

BURDEN HOURS STATEMENT: The estimated public reporting burden for this form is 30 minutes per response, including the time for reviewing instructions, gathering and maintaining data, and completing and reviewing the form. You may submit comments regarding the burden estimate or any other aspect of this form to: U.S. Department of the Interior, Bureau of Land Management (1004-0114), Bureau Information Collection Clearance Officer (WO-630), 1849 C Street, N.W., Room 2134LM, Washington, D.C. 20240.

BLM AZ STATE OFFICE

Jeffery Russler 1000 EL Revo Ave Chickasha Oh 73018

With .

ALM AZ STATE OFFICE

ZOIL AUG 24 P 1: 39
PHOENIX. ARIZONA

OKLAHOMA CITY OK 730 A



BLM Arizona State Office I North Central Ave Suite 800 Phy Az 85004

85004-442700

United States Department of the Interior Bureau of Land Management

Receipt

DIV OF LANDS, MINRLS & ENERGY ONE N CENTRAL AVE PHOENIX, AZ 85004 -4427 Phone: 602-417-9200

No:

3640289

Transaction #: 3744224

Date of Transaction: 08/25/2016

CUSTOMER:

JEFFERY RUSSLER

1000 EL RENO AVE

CHICKASHA,OK 73018-1754 US

LINE #	QTY	DESCRIPTION	REMARKS	UNIT PRICE	TOTAL
1	1.00	LOCATABLE MINERALS / MINING CLAIMS-NOT NEW-UNADJUD,ONE AUTH NO. ONLY / MINING CLAIM MONEY RECEIVED CASES: AMC430525/\$10.00	WAIVER 2017 - 1 / POL 2016 - 1	- n/a -	10.00
			TOTA	AL:	\$10.00

		PAYMENT INFORMATION		
1	AMOUNT:	10.00	POSTMARKED:	08/20/2016
	TYPE:	CHECK	RECEIVED:	08/24/2016
	CHECK NO:	4071		
	NAME:	RUSSLER, JEFFERY		
		1000 EL RENO AVE		
		CHICKASHA OK 73018-1754 US		

REMARKS	

This receipt was generated by the automated BLM Collections and Billing System and is a paper representation of a portion of the official electronic record contained therein.



Form 3830-2 (October 2013)

1. Mary Catherine

UNITED STATES DEPARTMENT OF THE INTERIOR BUREAU OF LAND MANAGEMENT



MAINTENANCE FEE WAIVER CERTIFICATION

SEE INSTRUCTIONS ON PAGE 2



AMC430525

FORM APPROVED OMB NO. 1004-0114 Expires: October 31, 2016

BLM RECORDATION SERIAL NUMBER

430525

- This small miner waiver is filed for the assessment year beginning on September 1, 2016 and ending on September 1, 2017
- 2. The undersigned and all related parties owned ten or fewer mining claims, mill, or tunnel sites located and maintained on Federal lands in the United States of America on September 1, 2016 AMOVICIA AMOVICIA
- 3. The undersigned have performed the assessment work required by law for each mining claim listed prior to filing this waiver and understand that by filing this form, the undersigned must file an affidavit of assessment work with the Bureau of Land Management (BLM) by the December 30th following the filing of this waiver.
- 4. The undersigned understand that if the assessment work obligation has not yet come due under 30 U.S.C. 28 (for those claims in their first assessment year only), a notice of intent to hold reciting this condition must be recorded by the December 30th following the filing of this waiver.
- 5. The undersigned understand that mill and tunnel sites may also be listed on this waiver and be waived from payment of the maintenance fee, and that a notice of intent to hold for these sites is required to be filed with the BLM by the December 30th following the filing of this waiver.
- 6. The undersigned understand and acknowledge that pursuant to 43 U.S.C. 1212 and 18 U.S.C. 1001, the filing or recording of a false, fictitious, or fraudulent document with the BLM may result in a fine of up to \$250,000, a prison term not to exceed five years, or both.
- 7. The mining claims, mill or tunnel sites for which this waiver from payment of the maintenance fees is requested are:

CLAIM OR SITE NAME


2.			
3.		-	
4.		70 8	<u> </u>
5.			3
6.		N 2	NZ
7.			SE I
8.		AR TO	A
9.		N	<u>_</u>
10.		ONA 3	1
The owner(s) (claimants) of the above mining claims and sites are:		1	7
Jeffery B Russler	ffly b	phose	
(Owner's Name - Please Print)	(Ov	vner's Signature)	
1000 El Reno Ave	Chickasha	Ok	73018
(Owner's Mailing Address)	(City)	(State)	(Zip Code)
(Owner's Name - Please Print)	(Ov	vner's Signature)	
(Owner's Mailing Address)	(City)	(State)	(Zip Code)
(Owner's Name - Please Print)	(Ov	wner's Signature)	
(Owner's Mailing Address)	(City)	(State)	(Zip Code)
(Owner's Name - Please Print)	(Ov	wner's Signature)	
(Owner's Mailing Address) 483	(City)	(State)	(Zip Code)
(Continued on page 2) SEP 0.7 2016	1		

	RECEIVED		
(Owner's Name - Please Print)	BLM AZ STATE OPFI	ers Signature)	
(Owner's Mailing Address)	2016 AUG: 24 P to	(State)	(Zip Code
	PHOENIX. ARIZON	A	
(Owner's Name - Please Print)	(Owne	er's Signature)	
(Owner's Mailing Address)	(City)	(State)	(Zip Code
(Owner's Name - Please Print)	(Owne	er's Signature)	
(Owner's Mailing Address)	(City)	(State)	(Zip Code
(Owner's Name - Please Print)	(Owne	er's Signature)	
(Owner's Mailing Address)	(City)	(State)	(Zip Code

INSTRUCTIONS

- 1. This certification is made under the provisions of 43 U.S.C. § 1744 and 30 U.S.C. §28-28k and the regulations thereunder (43 CFR Part 3830).
- 2. The claimant(s) must fill in the dates in paragraph 1 for the beginning and ending of the assessment year for which this waiver is sought.
- 3. The claiman(s) must fill in the date in paragraph 2 for the beginning of the assessment year for which this waiver is sought.
- 4. All claim and site names and BLM serial numbers must be listed for the mining claims, mill sites, and tunnel sites for which the waiver is sought.
- 5. All owners of the mining claims, mill sites, and tunnel sites and their addresses must be given.
- 6. This waiver form must be signed by all the claimants or their designated agent, in original form. If an agent is designated, a notarized designation of agent, signed by all of the claimants with proper address given, must be submitted with this waiver.
- 7. This form must be filed no later than September 1st for the upcoming assessment year in the BLM State Office where the mining claims or sites are recorded, or the waiver cannot be granted by the BLM. (Example: To obtain a waiver for the assessment year 2012, which begins on September 1, 2011, you must qualify for and file for a waiver no later than September 1, 2011, in the proper BLM State Office.)
- 8. For all mining claims which require assessment work, you must record an affidavit of labor on or before the December 30th immediately following the filing of this waiver. For all other mining claims or sites waived, you must record a notice of intent to hold on or before the December 30th immediately following the filing of this waiver.
- 9. Mill and tunnel sites may also be listed on this waiver and be waived from payment of the maintenance fee. A notice of intent to hold for these sites is required to be filed by the December 30th following the filing of this waiver.

FOR OFFICIAL USE ONLY



Form 3830-2 (October 2013)

L STATES DEPARTMENT OF THE INTERIOR BUREAU OF LAND MANAGEMENT

BUREAU OF LAND MANAGEMENT

MAINTENANCE FEE WAIVER CERTIFICATION

206

AMC 430525

FORM APPROVED OMB NO. 1004-0114 Expires: October 31, 2016

SEE INSTRUCTIONS ON PAGE 2

- . This small miner waiver is filed for the assessment year beginning on September 1, 30/5 and ending on September 1, 40/6.
- 2. The undersigned and all related parties owned ten or fewer mining claims, mill, or tunnel sites located and maintained on Federal lands in the United States of America on September 1, 2015.
- 3. The undersigned have performed the assessment work required by law for each mining claim listed prior to filing this waiver and understand that by filing this form, the undersigned must file an affidavit of assessment work with the Bureau of Land Management (BLM) by the December 30th following the filing of this waiver.
- 4. The undersigned understand that if the assessment work obligation has not yet come due under 30 U.S.C. 28 (for those claims in their first assessment year only), a notice of intent to hold reciting this condition must be recorded by the December 30th following the filing of this waiver.
- 5. The undersigned understand that mill and tunnel sites may also be listed on this waiver and be waived from payment of the maintenance fee, and that a notice of intent to hold for these sites is required to be filed with the BLM by the December 30th following the filing of this waiver.
- 6. The undersigned understand and acknowledge that pursuant to 43 U.S.C. 1212 and 18 U.S.C. 1001, the filing or recording of a false, fictitious, or fraudulent document with the BLM may result in a fine of up to \$250,000, a prison term not to exceed five years, or both.

7. The mining claims, mill or tunnel sites for which this waiver from payment of the	maintenance fees is requested are:		
CLAIM OR SITE NAME	BLM RECO	RDATION SERIA	L NUMBER
1. Mary Catherine	AMC 4	30525	
2.			
3.			
4.		- 2	
5.		5 S 3	
6.			20
7.		2 1 3	
8.		5 _ 3	_
9.		70	
10.		A 0 0	
The owner(s) (claimants) of the above mining claims and sites are:			
(Owner's Name - Please Print) 1000 EL Revo Chicksha (Owner's Mailing Address)	Chieleasha (City)	s Signature) (State) s Signature)	73 0 /8 (Zip Code)
(Owner's Name - Flease Film)	(Owner s	, Signature)	
(Owner's Mailing Address)	(City)	(State)	(Zip Code)
(Owner's Name - Please Print)	(Owner's	s Signature)	
(Owner's Mailing Address)	(City)	(State)	(Zip Code)
(Owner's Name - Please Print)	(Owner's	s Signature)	
(Owner's Mailing Address)	(City)	(State)	(Zip Code)
(Continued on page 2)			1.7

(Owner's Name - Please Print)	(Owr	ner's Signature)	
(Owner's Mailing Address)	(City)	(State)	(Zip Code)
(Owner's Name - Please Print)	(Owi	ner's Signature)	
(Owner's Mailing Address)	(City)	(State)	(Zip Code)
(Owner's Name - Please Print)	(Owi	ner's Signature)	
(Owner's Mailing Address)	(City)	(State)	(Zip Code)
(Owner's Name - Please Print)	(Owr	ner's Signature)	
(Owner's Mailing Address)	(City)	(State)	(Zip Code)

INSTRUCTIONS

- 1. This certification is made under the provisions of 43 U.S.C. § 1744 and 30 U.S.C. §28-28k and the regulations thereunder (43 CFR Part 3830).
- 2. The claimant(s) must fill in the dates in paragraph 1 for the beginning and ending of the assessment year for which this waiver is sought.
- 3. The claimant(s) must fill in the date in paragraph 2 for the beginning of the assessment year for which this waiver is sought.
- 4. All claim and site names and BLM serial numbers must be listed for the mining claims, mill sites, and tunnel sites for which the waiver is sought.
- 5. All owners of the mining claims, mill sites, and tunnel sites and their addresses must be given.

false, fictitious or fraudulent statements or representations as to any matter within its jurisdiction.

- 6. This waiver form must be signed by all the claimants or their designated agent, in original form. If an agent is designated, a notarized designation of agent, signed by all of the claimants with proper address given, must be submitted with this waiver.
- 7. This form must be filed no later than September 1st for the upcoming assessment year in the BLM State Office where the mining claims or sites are recorded, or the waiver cannot be granted by the BLM. (Example: To obtain a waiver for the assessment year 2012, which begins on September 1, 2011, you must qualify for and file for a waiver no later than September 1, 2011, in the proper BLM State Office.)
- 8. For all mining claims which require assessment work, you must record an affidavit of labor on or before the December 30th immediately following the filing of this waiver. For all other mining claims or sites waived, you must record a notice of intent to hold on or before the December 30th immediately following the filing of this waiver.
- 9. Mill and tunnel sites may also be listed on this waiver and be waived from payment of the maintenance fee. A notice of intent to hold for these sites is required to be filed by the December 30th following the filing of this waiver.

FOR OFFICIAL USE ONLY

Form 3830-2 (October 2013)

DEPARTMENT OF THE INTERIOR BUREAU OF LAND MANAGEMENT



430525 FORM APPROVED

OMB NO. 1004-0114 Expires: October 31, 2016

MAINTENANCE FEE WAIVER CERTIFICATION

SEE INSTRUCTIONS ON PAGE 2

1. This small miner waiver is filed for the assessment year beginning on September 1, 3615 and ending on September 1,

2. The undersigned and all related parties owned ten or fewer mining claims, mill, or tunnel sites located and maintained on Federal lands in the United States of America on September 1, 2015.

3. The undersigned have performed the assessment work required by law for each mining claim listed prior to filing this waiver and understand that by filing this form, the undersigned must file an affidavit of assessment work with the Bureau of Land Management (BLM) by the December 30th following the filing of this waiver. The undersigned understand that if the assessment work obligation has not yet come due under 30 U.S.C. 28 (for those claims in their first assessment year only),

a notice of intent to hold reciting this condition must be recorded by the December 30th following the filing of this waiver.

The undersigned understand that mill and tunnel sites may also be listed on this waiver and be waived from payment of the maintenance fee, and that a notice of intent to hold for these sites is required to be filed with the BLM by the December 30th following the filing of this waiver.

The undersigned understand and acknowledge that pursuant to 43 U.S.C. 1212 and 18 U.S.C. 1001, the filing or recording of a false, fictitious, or fraudulent document with the BLM may result in a fine of up to \$250,000, a prison term not to exceed five years, or both.

7. The mining claims, mill or tunnel sites for which this waiver from payment of the maintenance fees is requested are:

CLAIM OR SITE NAME	BLM RECORDATION SERIAL	LNUMBER
1. MARY CATHERINE	AMC 430535	V
2.		
3. A		
4. gitt not		
5. O Maria Company	70 P	<u>u</u>
6. A () O ()		3
7.	AUG I C	77
8.	× -0	्रेल
9.	R D	司系
10. Ge at		
1015	D	
The owner(s) (claimants) of the above mining claims and sites are:	ω	177
Jeffery Russler	Affeth ohn	
(Owner's Name - Please Print)	(Owner's Signature)	
1000 EL Revo Chickasha	chickasha ok	73018
(Owner's Mailing Address)	(City) (State)	(Zip Code)
		4.04.64
(Owner's Name - Please Print)	(Owner's Signature)	
(Owner's Mailing Address)	(City) (State)	(Zip Code)
	<u></u>	2
	M 0	3
(Owner's Name - Please Print)	(Owner's Signature)	RECE
(Owner's Mailing Address)	(City) (State)	Zip Code)
	2 :	1
(Owner's Name - Please Print)	(Owner's Signature)	
(Owner's Mailing Address)	(City) (State)	(Zip Code)
(Continued on page 2)	4.1	Deole

(Owner's Name - Please Print)		(Owner's Signature)	
(Owner's Mailing Address)	(City)	(State)	(Zip Code
	, ,		
(Owner's Name - Please Print)		(Owner's Signature)	
(Owner's Mailing Address)	(City)	(State)	(Zip Code
(Owner's Name - Please Print)		(Owner's Signature)	
(Owner's Name - Please Print) (Owner's Mailing Address)	(City)	(Owner's Signature)	(Zip Code
	and the state of t	5 4	(Zip Code
	(City)	5 4	(Zip Code

false, fictitious or fraudulent statements or representations as to any matter within its jurisdiction.

INSTRUCTIONS

- 1. This certification is made under the provisions of 43 U.S.C. § 1744 and 30 U.S.C. §28-28k and the regulations thereunder (43 CFR Part 3830).
- 2. The claimant(s) must fill in the dates in paragraph 1 for the beginning and ending of the assessment year for which this waiver is sought.
- 3. The claimant(s) must fill in the date in paragraph 2 for the beginning of the assessment year for which this waiver is sought.
- 4. All claim and site names and BLM serial numbers must be listed for the mining claims, mill sites, and tunnel sites for which the waiver is sought.
- 5. All owners of the mining claims, mill sites, and tunnel sites and their addresses must be given.
- 6. This waiver form must be signed by all the claimants or their designated agent, in original form. If an agent is designated, a notarized designation of agent, signed by all of the claimants with proper address given, must be submitted with this waiver.
- 7. This form must be filed no later than September 1st for the upcoming assessment year in the BLM State Office where the mining claims or sites are recorded, or the waiver cannot be granted by the BLM. (Example: To obtain a waiver for the assessment year 2012, which begins on September 1, 2011, you must qualify for and file for a waiver no later than September 1, 2011, in the proper BLM State Office.)
- 8. For all mining claims which require assessment work, you must record an affidavit of labor on or before the December 30th immediately following the filing of this waiver. For all other mining claims or sites waived, you must record a notice of intent to hold on or before the December 30th immediately following the filing of this waiver.
- 9. Mill and tunnel sites may also be listed on this waiver and be waived from payment of the maintenance fee. A notice offintent to hold for these sites is required to be filed by the December 30th following the filing of this waiver.

FOR OFFICIAL USE ONLY

Jeffey Russler 1000 EL Revo Chickasha Ok 73018

OKLAHOMA CITY OK 730 24 NOV 2015 PN 3 L USA

CONTROL DE LA CONTROL DE

PIM RECFIVED FFICE
2015 DEC - 1 P 12: 58

PHOENIX, ARIZONA

BLM ATTN Pauline
IN CENTRAL AVE
SUITE 800
Phy AZ 85004

eEDC44427CC

HANDER FOR NUMBER OF THE REPORT

Jeffey Russlet 1000 EL Revo Chickasha Ok 73018

OKLAHOMA CITY OK 730 24 NOV 2015 PM 3 L



PHOENIX, ARIZONA

BLM ATTN Pauline
IN CENTRAL AVE
SUITE 800
Phy AZ 85004

BB004442700

ակութարակարգակիկիագակութակութակութ



United States Department of the Interior

BUREAU OF LAND MANAGEMENT

In Reply Refer To: 3800 (9200) PB AMC430525

Me hard on hollow here

Mignal

CERTIFIED MAIL - RETURN RECEIPT REQUESTED 7010 2780 0003 1128 9599

NOTICE

JEFFERY B RUSSLER 1000 EL RENO AVE CHICKASHA, OK 73018-1754

MARY CATHERINE AMC430525

Maintenance Fee Waiver Held for Rejection

This office received the Maintenance Fee Waiver Certification (waiver) for the above listed mining claim(s). The waiver is not properly completed and does not meet the annual filing requirements.

In accordance with 43 Code of Federal Regulations (CFR) 3835.10, the name, address, and original signatures of all owners of the mining claim must be included on the waiver form. Please correct the discrepancy as noted below:

The document received does not contain original signatures, it is a copy. We require the original signatures of all owners of the mining claim(s). Please submit the original document.

In order to correct the defect in the waiver, per 43 CFR 3835.93, you must provide this office with the requested information within 60 days of your receipt of this notice. If you are unable to provide this information, you have the option of paying the annual maintenance fee of \$155 per claim (\$155 per 20 acres for placer claims larger than 20 acres). If we do not receive the requested corrections or the maintenance fees within the 60 day time frame, the claim(s) will be declared forfeited and closed.

77

0 П П П ПП

U.S. Postal Service™ CERTIFIED MAIL™ RÉCEIPT

(Domestic Mail Only; No Insurance Coverage Provided)

For delivery information visit our website at www.usps.com

OFFICIAL USE

Postage \$

Certified Fee

Return Receipt Fee (Endorsement Required)

Restricted Delivery Fee (Endorsement Required)

Total Postag JEFFERY B RUSSLER

Sent To 1000 EL RENO AVE

CHICKASHA, OK 73018-1754

920/PB/AMC430525

PS Form 3800, August 2006

Street, Apt. No.

or PO Box No City, State, Zli

See Reverse for Instructions

Postmark

Here

Certified Mail Provides:

- A mailing receipt
- A unique identifier for your mailpiece
- A record of delivery kept by the Postal Service for two years

Important Reminders:

- Certified Mail may ONLY be combined with First-Class Mail® or Priority Mail®.
- Certified Mail is not available for any class of international mail.
- NO INSURANCE COVERAGE IS PROVIDED with Certified Mail. For valuables, please consider Insured or Registered Mail.
 For an additional fee, a *Beturn Beceipt* may be requested to provide proof of
- For an additional fee, a Return Receipt may be requested to provide proof of delivery. To obtain Return Receipt service, please complete and attach a Return Receipt (PS Form 3811) to the article and add applicable postage to cover the fee. Endorse mailpiece "Return Receipt Requested". To receive a fee waiver for a duplicate return receipt, a USPS_® postmark on your Certified Mail receipt is required.
- For an additional fee, delivery may be restricted to the addressee or addressee's authorized agent. Advise the clerk or mark the mailpiece with the endorsement "Restricted Delivery".
- If a postmark on the Certified Mail receipt is desired, please present the article at the post office for postmarking. If a postmark on the Certified Mail receipt is not needed, detach and affix label with postage and mail.

IMPCTT: Save this receipt and present it when making an inquiry.

PS Fc 0, August 2006 (Reverse) PSN 7530-02-000-9047

64/1/2

In Reply Refer To: 3800 (9200) PB AMC430525

CERTIFIED MAIL - RETURN RECEIPT REQUESTED 7010 2780 0003 1128 9599

NOTICE

JEFFERY B RUSSLER 1000 EL RENO AVE CHICKASHA, OK 73018-1754

MARY CATHERINE AMC430525

Maintenance Fee Waiver Held for Rejection

This office received the Maintenance Fee Waiver Certification (waiver) for the above listed mining claim(s). The waiver is not properly completed and does not meet the annual filing requirements.

In accordance with 43 Code of Federal Regulations (CFR) 3835.10, the name, address, and original signatures of all owners of the mining claim must be included on the waiver form. Please correct the discrepancy as noted below:

The document received does not contain original signatures, it is a copy. We require the original signatures of all owners of the mining claim(s). Please submit the original document.

In order to correct the defect in the waiver, per 43 CFR 3835.93, you must provide this office with the requested information within 60 days of your receipt of this notice. If you are unable to provide this information, you have the option of paying the annual maintenance fee of \$155 per claim (\$155 per 20 acres for placer claims larger than 20 acres). If we do not receive the requested corrections or the maintenance fees within the 60 day time frame, the claim(s) will be declared forfeited and closed.

Please include your AMC serial number on all correspondence. If additional information is required, please contact Pauline Brown at 602-417-9360.

Sincerely,

Rebecca Heick Deputy State Director Lands, Minerals and Energy Division

Enclosure(s)

PBrown:x9360:ncj:11/27/2015:PB2016_002_Letter#30_CF

JEFFERY B RUSSLER 1000 EL RENO AVE CHICKASHA, OK 73018-1754 Form 3830-2 (October 2013)

(Continued on page 2)

L ED STATĖS DEPARTMENT OF THE INTERIOR BUREAU OF LAND MANAGEMENT



FORM APPROVED OMB NO. 1004-0114 Expires: October 31, 2016

NW- RE 9/4

MAINTENANCE FEE WAIVER CERTIFICATION

SEE INSTRUCTIONS ON PAGE 2

This small	miner	waiver is	filed f	or the asse	essment y	year l	beginni	ng on S	Septemb	er 1,	30	15	and e	endin	ig on S	Septemb	oer l	, 0	01	10

- 3. The undersigned have performed the assessment work required by law for each mining claim listed prior to filing this waiver and understand that by filing this form, the undersigned must file an affidavit of assessment work with the Bureau of Land Management (BLM) by the December 30th following the filing of this waiver.
- 4. The undersigned understand that if the assessment work obligation has not yet come due under 30 U.S.C. 28 (for those claims in their first assessment year only), a notice of intent to hold reciting this condition must be recorded by the December 30th following the filing of this waiver.
- The undersigned understand that mill and tunnel sites may also be listed on this waiver and be waived from payment of the maintenance fee, and that a notice of intent to hold for these sites is required to be filed with the BLM by the December 30th following the filing of this waiver.
- The undersigned understand and acknowledge that pursuant to 43 U.S.C. 1212 and 18 U.S.C. 1001, the filing or recording of a false, fictitious, or fraudulent document with the BLM may result in a fine of up to \$250,000, a prison term not to exceed five years, or both.

1. Mary Catherine 2. 3. 4. 5. 6. 7. 8. 9. 10. The owner(s) (claimants) of the above mining claims and sites are: Jeffery Cussler (Owner's Name - Please Print) (Owner's Naming Address) (City) (State) (Owner's Signature) (Owner's Name - Please Print)	CLAIM OR SITE NAME	BLM F	RECORDATION SERIA	AL NUMBER
2. 3. 4. 5. 6. 7. 8. 9. 10. The owner(s) (claimants) of the above mining claims and sites are: Jeffely Cusser (Owner's Name - Please Print) (Owner's Naming Address) (Owner's Name - Please Print)	1. MARY CATHERINE	AMC	430535	ν
4. 5. 6. 7. 8. 9. 10. 10. 10. 10. 10. 10. 10. 10. 10. 10				
5. 6. 7. 8. 9. 10. The owner(s) (claimants) of the above mining claims and sites are: Jeffer Cusler	3.			7
7. 8. 9. 10. 10. 10. 10. 10. 10. 10. 10. 10. 10	4.			
7. 8. 9. 10. 10. 10. 10. 10. 10. 10. 10. 10. 10	5.		70 73	<u>B</u>
The owner(s) (claimants) of the above mining claims and sites are: Teffery Cussic	5.			3
The owner(s) (claimants) of the above mining claims and sites are: Teffery Cussic	7.		2 5	m
10. The owner(s) (claimants) of the above mining claims and sites are: Jeffery Cussler (Owner's Name - Please Print) (Owner's Mailing Address) (Owner's Name - Please Print) (Owner's Signature) (Owner's Signature) (Owner's Name - Please Print) (Owner's Signature) (Owner's Name - Please Print) (Owner's Name - Please Print) (Owner's Signature)	3.			
The owner(s) (claimants) of the above mining claims and sites are: Teffery Cussed	9.		R T	1111
The owner(s) (claimants) of the above mining claims and sites are: Jeffery Cussler (Owner's Name - Please Print) (Owner's Mailing Address) (Owner's Mailing Address) (Owner's Mailing Address) (Owner's Mailing Address) (City) (Owner's Signature) (Owner's Mailing Address) (City) (State) (Zip Comprise Mailing Address) (Owner's Name - Please Print) (Owner's Name - Please Print) (Owner's Mailing Address) (City) (State) (Zip Comprise Mailing Address) (Owner's Mailing Address) (Owner's Name - Please Print) (Owner's Name - Please Print) (Owner's Signature)	10.			11
(Owner's Name - Please Print) (Owner's Name - Please Print) (Owner's Mailing Address) (Owner's Name - Please Print)	The owner(s) (claimants) of the above mining claims and sites are:		A -w	CE CE
(Owner's Mailing Address) (Owner's Name - Please Print) (Owner's Signature) (Owner's Signature) (Owner's Name - Please Print) (Owner's Name - Please Print) (Owner's Signature)	Jeffery Russler	Affects ohn	2	
(Owner's Mailing Address) (Owner's Name - Please Print) (Owner's Mailing Address) (Owner's Name - Please Print) (Owner's Name - Please Print) (Owner's Name - Please Print) (Owner's Mailing Address) (City) (Owner's Signature) (Owner's Mailing Address) (City) (State) (Zip Co	(Owner's Name - Please Print)	(0		
(Owner's Name - Please Print) (Owner's Mailing Address) (Owner's Name - Please Print) (Owner's Name - Please Print) (Owner's Mailing Address) (City) (State) (Zip Co		Chickasha		
(Owner's Mailing Address) (Owner's Name - Please Print) (Owner's Mailing Address) (City) (Owner's Signature) (Owner's Mailing Address) (City) (State) (Zip Co	(Owner's Mailing Address)	(City)	(State)	(Zip Code)
(Owner's Mailing Address) (Owner's Name - Please Print) (Owner's Mailing Address) (City) (Owner's Signature) (Owner's Mailing Address) (City) (State) (Zip Co			1 Thomas	copy
(Owner's Name - Please Print) (Owner's Mailing Address) (City) (State) (Zip Co	(Owner's Name - Please Print)	(C	Owner's Signature)	
(Owner's Mailing Address) (City) (State) (Zip Co	(Owner's Mailing Address)	(City)	(State)	(Zip Code)
(Owner's Name - Please Print) (Owner's Signature)	(Owner's Name - Please Print)	(C	Owner's Signature)	
	(Owner's Mailing Address)	(City)	(State)	(Zip Code)
	(Owner's Name - Please Print)	(C	Owner's Signature)	
(Owner's Mailing Address) (City) (State) (Zip Co	(Owner's Mailing Address)	(City)	(State)	(Zip Code)

^{2.} The undersigned and all related parties owned ten or fewer mining claims, mill, or tunnel sites located and maintained on Federal lands in the United States of America on September 1, 2015.

United States a	oartment or agency of the L	ngly and willfully to make to any dep r within its jurisdiction.	U.S.C. 1001 and 43 U.S.C. 1212 make it a crime for any person knowinge, fictitious or fraudulent statements or representations as to any matter
(abo Qqi Z)	(State)	(City)	(Owner's Mailing Address)
	Vwner's Signature)))	(Owner's Name - Please Print)
(əboO qiZ)	(State)	(City)	(Owner's Mailing Address)
	(Signature)))	(Owner's Name - Please Print)
(SboO qiS)	(State)	(City)	(Nwner's Mailing Address)
	(Signature)	0)	(Owner's Name - Please Print)
(SboO qiS)	(9181Z)	(City)	(Nuner's Mailing Address)
	Wner's Signature)	0)	(Owner's Name - Please Print)

- 3. The claimant(s) must fill in the date in paragraph 2 for the beginning of the assessment year for which this waiver is sought.
- 4. All claim and site names and BLM serial numbers must be listed for the mining claims, mill sites, and tunnel sites for which the waiver is sought.
- 5. All owners of the mining claims, mill sites, and funnel sites and their addresses must be given.
- 6. This waiver form must be signed by all the claimants or their designated agent, in original form. If an agent is designated, a notarized designation of
- agent, signed by all of the claimants with proper address given, must be submitted with this waiver.

 7. This form must be filed no later than September 1st for the upcoming assessment year in the BLM State Office where the mining claims or sites are recorded, or the waiver cannot be granted by the BLM. (Example: To obtain a waiver for the assessment year 2012, which begins on September 1, 2011,
- you must qualify for and file for a waiver no later than September I, 2011, in the proper BLM State Office.)

 8. For all mining claims which require assessment work, you must record an affidavit of labor on or before the December 30th immediately following the filing of this waiver. For all other mining claims or sites waived, you must record a notice of intent to hold on or before the December 30th immediately following the
- following the filing of this waiver.

 9. Mill and tunnel sites may also be listed on this waiver and be waived from payment of the maintenance fee. A notice of this waiver required to be filed by the December 30th following the filing of this waiver.

RECEIVED

Z STATE OFFIC

G 10 P 3: I

FOR OFFICIAL USE ONLY

Form 3830-4 (October 2013)

UNIT STATES.

DEPARTMENT OF THE INTERIOR
BUREAU OF LAND MANAGEMENT

AFFIDAVIT OF ANNUAL ASSESSMENT WORK

FORM APPROVED OMB NO.: 1004-0114 Expires: October 31, 2016

430525

WHEN	RECO	RDED.	MAIL	DOCUM	MENT	TO:

NAME: Jeffery Russler

ADDRESS: 1000 EL Reno

CITY, STATE, ZIP: Chickensha Ch

FOR COUNTY RECORDER'S USE

No. of Claims	1
x \$10/claim	**
Total due BLM \$	41000

TO ALL WHOM IT MAY CONCERN:

1. The undersigned certifies that at least \$100 per claim was expended for development, labor and improvements, or equivalent value added, as the annual assessment work for the assessment year ending September 1, 1016 for the following contiguous unpatented mining claim(s), located in the County of in the State of Arizona.

BLM Serial No.	Name of Claim	Tp Exar	Rg nple: 13N	Sec N 5E 14 N	Mer IDM	County Recordation Book and Page No.	Date
AMC430525	Mary Catherine	9/21	25	21	6-5R	(to the second	12-18-14
						2014-0052158	
						2015 PHC	2
						#OEN	3
						× -	OF THE STATE OF TH
						AR	M
						70 J	
						\$ ₩	



Value of Work Date Work V	
---------------------------	--

	Vork Performed	Performed	Performed
Trash Pickups Renelius	othe worked G-ravels	1000	2-14 10221
3. Name and mailing address of e	each person who performed the lab	oor and improvements:	
Name (please print) Jetlery Rossler	Current Mailing Add	ress (please print) Chickasha Ch	73018
4. Name and mailing address of e minerals contained therein. Be	ach person who holds and claims	the subject mining clai	m(s) for the valuable
	sure to indicate if there is a change	ge of address:	. ,
Name (please print)	Sure to indicate if there is a chang Current Mailing Adda (000 EL Zewer	ess (please print)	
Name (please print)	Current Mailing Adda	chicase print)	<u>73018</u> -
Name (please print)	Current Mailing Adda	ess (please print)	<u>73018</u> -

claim(s).
I hereby certify under penalty of perjury under the laws of the State of CKIALCAA that the foregoing statements are true and correct:
Date: 7/30/2015 (Signature of person responsible for above statement)
Title 18 U.S.C. 1001 and 43 U.S.C. 1212 make it a crime for any person knowingly and willfully to make to any department or agency of the United States any false, fictitious or fraudulent statements or representations as to any matter within its jurisdiction.
Notary Block
SUBSCRIBED AND SWORN TO before me, this 30th day of July 20 15
By: Dent Johnson
(Signature of Affiant) Title: Public Noting - Consumer Lender 2 Angert Bank PUBLIC DAVID JOHNSTON
My Commission Expires: April 24, 2018 Commission # 14003752 Expires April 24, 2018
INSTRUCTIONS
 This is an optional form that may be used to satisfy the requirements for the Bureau of Land Management (BLM) under the provisions of 43 U.S.C. §1744 and 30 U.S.C. §28-28d and the regulations thereunder (43 CFR part 3835). Since local and State laws may vary, you should contact your local and State agencies where the claims are located to ensure all applicable laws and requirements are satisfied. The claimant(s) must fill in the date in paragraph 1 for the applicable assessment year and the county and state where the claims are located. All claim names, BLM serial numbers, legal descriptions, and original county recording information must be listed for the claims pertaining to this assessment notice. The claimant(s) must complete paragraph 2 listing all labor or improvements which was performed on or did benefit the subject mining claims. The value and date of the labor or improvements must also be listed. The total amount of labor or improvements can be listed, but the total expenditure must equal at least \$100 for each claim. The names and current mailing addresses of the person(s) performing the labor shall be listed in paragraph 3. The name and current mailing address of each owner (claimant) of the claims shall be listed in paragraph 4. The mailing address shall be the owner's address and not the address of an agent or anyone representing the claimant. Be sure to note if there has been a change of address. Paragraph 5 shall be completed to show the date it was verified that all monuments required by law were properly erected, all notices were posted, and that corners were appropriately designated for all claims listed. An exact legible reproduction or duplicate (other than microfilm or other electronic media) of this afflidavit or another type of affidavit of assessment work that you file or will file in the county where accidenced to claims is located, must be filed with the BLM on or before December 30

(Form 3830-4, page 3)

(Continued on page 4)

markings sufficient to appropriately designate the corner of the claim to which it pertains and the name of the

When Recorded Return Document to: Setter Russle (1000 BL Revo Chickasha OK 73018	BLM Date Stamp	5	115 AUG 10 P 3: 1	RECEIVED M AZ S TE OFFI
☐ Check here if this is a change of address. Telephone: 405 → 305 / 114 →		1	> ~	E
E-mail Address: OKBASS Pro & Hoimail Com				
I (We) intend to hold the claims(s) and/or site(s) listed below for the cale file a Notice of Intent to Hold in the county where the claim (s) is located Reason for filing a Notice of Intent to Hold instead of an assessment wo Maintenance fee was paid to maintain claim(s) during this assessment will or tunnel sites. Claim(s) was located during the current assessment year. BLM has deferred assessment work (attach copy of decision grantic deferment including date petition was filed.)	rk filing (check lent year.	one):		

		-	•	·	·	y
Line No.	AMC NUMBER	CLAIM/SITE NAME	COUNTY RECORDER DATA (If available)	TWP	RNG	SEC
1	430.775	Mary Catherine	2014-0057158	91/2 N	1E	21
2						
3						
4						
5						
6						
7						V
8						
9						
10			INT	ERE		

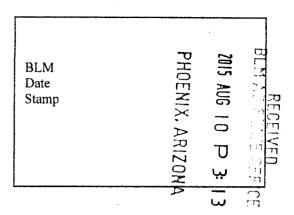
AUG 1 7 2015

Form: MCF110

Revised July 2014

Page 1 of 2

NOTICE OF	INTENTION	TO HOLD	MINING C	LAIMS/SITES
page 2				



1. State of Arizona, County of <u>LAVAPAI</u>	
2.1 (Name) Jeffery Russles	
3. Reside at (Address) 1000 EL Revo	
notice, subject to the provisions and penalties of 18 t statements with the United States, are true and corre	State <u>A2</u> Zip <u>S5551</u> being duly sworn, depose and n eighteen years of age, that all of the facts set forth in this J.S.C. 1001 pertaining to the filing of false, fictitious, or fraudulent ect according to the best of my knowledge, information and belief.
4. Owner's name and address (If not shown in Items	<i>A</i>
5. Dated: <u>7/31 / ルッ</u> Signature: <u>14/2</u>	/hml
Bureau of Land Management Arizona State Office www.blm.gov/az	No. of Claims: x \$10 = \$10.00 Check No: 10 Init. Receipt No.: For BLM Use Only

Form: MCF110 Revised July 2014 Page 2 of 2 Jeffery Russler 1000 EL Rano Chiclasha OK 73018

RECEIVED BLM AZ STATE OFFICE

2015 AUG 10 P 3: 03

PHOENIX, ARIZONA

ONLAND ONLAND



BLM

One North Central AUE

Suite 800

Phy Arizona 85004-4427

George Control of the Control of the

Jeffery Russler 1000 EL RAND Chiclasha Ok 73018

RECEIVED BLM AZ STATE OFFICE

2015 AUG 10 P 3: 03

PHOENIX, ARIZONA

BLM

One North Central AUE

Suite 800

Phy Arizona 85004-4427





United States Department of the Interior Bureau of Land Management

Receipt

LANDS/RECREATION & PLANNING ONE N CENTRAL AVE PHOENIX, AZ 85004 -2203 Phone: 602-417-9200

No:

3364222

Transaction #: 3462265

Date of Transaction: 08/11/2015

CUSTOMER:

JEFFERY RUSSLER 1000 EL RENO AVE

CHICKASHA,OK 73018-1754 US

LINE #	QTY	DESCRIPTION	REMARKS	UNIT PRICE	TOTAL
1	1.00	AUTH NO. ONLY / MINING CLAIM	MAINT FEE WAIVER (1) 2016 / POL (1) 2015 / NOI	- n/a -	10.00
			TOTA	L:	\$10.00

PAYMENT INFORMATION								
1	AMOUNT:	10.00	POSTMARKED:	08/06/2015				
	TYPE:	CHECK	RECEIVED:	08/10/2015				
	CHECK NO:	4028						
	NAME:	RUSSLER, JEFFERY						
		1000 EL RENO AVE						
		CHICKASHA OK 73018-1754 US						

REMARKS	

This receipt was generated by the automated BLM Collections and Billing System and is a paper representation of a portion of the official electronic record contained therein.



_DEPARTMENT OF THE INTERION UREAU OF LAND MANAGEMEN

MINING CLAIMS

Run Date/Time: 11/17/2015 04:04 PM

(LIVE) Serial Register Page

Page 1 of

01 10-21-1976;090STAT0090;43USC1744 Case Type 384201: PLACER CLAIM

Serial Number Total Acres AMC430525 20.000

Claim Name: MARY CATHERINE

Lead File Number AMC430525

Commodity:

Case Disposition: ACTIVE

Required Maintenance Fee: \$155.00

Int Rel

Name & Address RUSSLER JEFFERY B

1000 EL RENO AVE

CHICKASHA, OK 73018-1754

CLAIMANT

Mer T	'wp	Rng	Sec	Quadrant	District/Field Office	County
14 00	092N	0020	DE 021	SW	HASSAYAMPA FO	YAVAPAI

Act Date	Code	Action	Action Remarks	Receipt Number
12/14/2014	403	LOCATION DATE		
02/27/2015	395	RECORDATION NOTICE RECD	1	3239964
08/10/2015	483	SMALL MINER CERT FILED	2016	
02/27/2015	484	LOCATION YEAR / MAINTENANCE	2015;\$155	3239964
08/10/2015	481	NOTICE OF INTENT TO HOLD	2015	3364222
08/10/2015	247	FUTURE ACTION SUSPENSE	WVR-NOT ORIG SIGNATUR	
04/10/2015	669	LAND STATUS CHECKED		ì
02/27/2015	501	ACCT ADV IN LEAD FILE	AMC430525;	
12/18/2014	404	COUNTY RECORDATION	2014-0057158;	

Line Nr Remarks

NOTICE!!

These documents have been scanned! Do not place un-scanned documents beneath this notice! Do not remove this notice from this file!

> GPO Jacket No. 560-102 Print Order 61540 Rise Business Services, LLC Job=AZ15 5/9/2019



Box Number = AZ15029



Claim Begin-End: AMC430525-AMC430525

5 Miscellaneous



NO DOCUMENTS FOUND

NO DOCUMENTS FOUND

NOTICE!!

These documents have been scanned! Do not place un-scanned documents beneath this notice! Do not remove this notice from this file!

> GPO Jacket No. 560-102 Print Order 61540 Rise Business Services, LLC Job=AZ15 5/9/2019



Box Number = AZ15029



Claim Begin-End: AMC430525-AMC430525

6 Location Notices-Amendments and Supporting Documents



DEPARTMENT OF THE INTERIOR UREAU OF LAND MANAGEMEN

MINING CLAIMS

Run Date/Time: 03/05/2015 11:06 AM

(LIVE) Serial Register Page

01 10-21-1976;090STAT0090;43USC1744 Case Type 384201: PLACER CLAIM Claim Name: MARY CATHERINE

Total Acres 20.000

Serial Number AMC430525 **Lead File Number** AMC430525

Page 1 of 1

Commodity:

Case Disposition: ACTIVE

Required Maintenance Fee:

\$155.00

Name & Address

1000 EL RENO AVE CHICKASHA, OK 73018-1754 RUSSLER JEFFERY B

Int Rel CLAIMANT

Mer Twp	Rng Sec	Quadrant	District/Field Office	County
14 0092	N 0020E 021	SW	HASSAYAMPA FO	YAVAPAI

Act Date	Code	Action	Action Remarks	Receipt Number
12/14/2014	403	LOCATION DATE		
02/27/2015	395	RECORDATION NOTICE RECD	1	3239964
02/27/2015	484	LOCATION YEAR / MAINTENANC	2015;\$155	3239964
02/27/2015	501	ACCT ADV IN LEAD FILE	AMC430525;	
12/18/2014	404	COUNTY RECORDATION	2014-0057158;	
Line Nr Rema	rka			

MINING CLAIM STATUS REPORT

Data Entered: 03 /05 /15 R 19m	MTP Checked By: 03 05 15 RAM GEO Checked By: 03 05 115 RAM
LEAD SERIAL NUMBER: AMC 430525	thru AMC
NUMBER OF CLAIMS & TYPE:	CHARGES:
LODE	Location Fee @ \$37 = \$ 37.00
PLACER	Processing Fee @ \$20 = \$ 20 00
ASSOCIATION PLACER	Maintenance Fee @ \$155 = \$ 155 00
MILL SITE	Add'l Maint Fee for Assoc Placer = \$
TUNNEL SITE	SUBTOTAL \$ 2 12 - CC
TOTAL ACREAGE: Per Claim	Other Fees \$
(Placer Only)	Other Fees \$
NUMBER OF LOCATORS:	TOTAL \$212.00
DOCUMENTS RECEIVED VIA: Over-the-Counter []	Mail [] TIMELY FILED: Yes [] No []
LEGAL DESCRIPTION: T 9.5 N R QE	SEC 21
T R	SEC
T R	SEC SEC
T R	SEC
T R	SEC
BLM [] FOREST SERVICE [] WILDERNESS AREA []	SUBJ TO PL 359: Yes [] No []
SPLIT ESTATE: N/A [] SX [] PX [] OTHER SRHA [] Was proper Notice filed if loc	R[]
RECONVEYED MINERALS ON BLM LAND REQUIRE OPENI Open to Entry On N	
COMMENTS/STATUS: VOID [] PARTIALLY VOID [OTHER []] PVT MINERALS [] WITHDRAWN LANDS []
[] Claimant acknowledges that portions of the following cla	aim(s) site(s) may be void or voidable.
Printed Name of Claimant	Signature of Claimant
	DJUDICATION************************************

When recorded mail to:

Jeffery B. Russler 1000 El Reno Chickasha, OK 73018 2014-005715 :54 PM Page: 1 of 2 12/18/2014 :54 PM Page: 1 of 2 Leslie M. Hoffman OFFICIAL RECORDS OF YAVAPAI COUNTY \$10.00 JEFFERY RUSSIER

Location Notice For Placer Mining Claim

page 1 of 2

NOTICE IS HEREBY GIVEN

that the Mary Catherine

placer mining claim has been located by

Jeffery B. Russler

whose current mailing address is

1000 El Reno

Chickasha, OK 73018

2015 FEB 27 P 3: 27
PHCEMX, ARIZONA
BLM Batamp

The general course of this claim is East to West and it is situated in Yavapai County, Arizona.

This Claim is 1320 feet in length and 660 feet in width.

This claim runs from the location monument on which this location notice is posted approximately 660 feet in a North direction to the Northwest corner monument and 1320 feet in an East direction to the Southeast corner monument. The claim is marked by four monuments, one at each corner of the claim.

The location monument on which this notice is posted, is situated on Section 21

Township 9 1/2N Range 2E, Gila and Salt River Meridian, in the Bumble Bee Mining District,

Yavapai County, Arizona.

This claim encompasses portions of the following quarter section: the South half of the SWSW of Section 21, Township 9 1/2N Range 2E, Gila and Salt River Meridian, in the Bumble Bee Mining District, Yavapai County, Arizona.

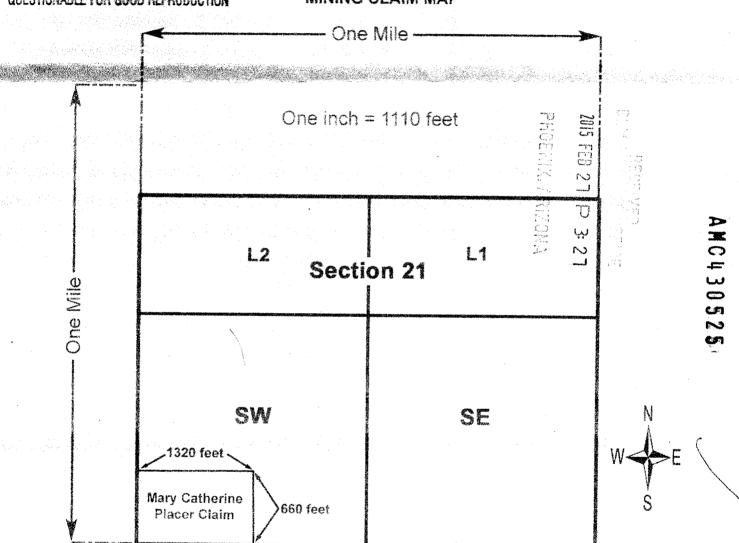
The locality of this claim with reference to some natural object or permanent monument and additional information concerning it's locality are as follows:

1. The Southwest corner of the claim is coincident with the Southwest corner of Section 21, Township 9 1/2N Range 2E

DATED AND POSTED on the ground this _	1474	day of	D COMME	2014
LOCATOR Ally Bohard				
LOCATOR ////////	en en samme de la company	er bei Skritt sjiddele system kannele i krient er ekkinnes er pekkinnes er pekkinnes er pekkinnes er pekkinnes	er truk togé serental agyara, tog forficiels/sector atticles sectors stylet a (-7422 byl) (make), delphara samb	national designation of the state of the sta

RECORDERS MEMO: LEGISILITY
QUESTIONABLE FOR GOOD REPRODUCTION

MINING CLAIM MAP



- 1. The above map depicts the Mary Catherine placer mining claim located on Section 21, Township 9 1/2N, Range 2E, the SW qq of the SW Quarter Section Gila and Salt River Meridian, the Bumble Bee Mining District, Yavapai County, Arizona.
- 2. The Type of corner and location monuments used are 4 inch capped pipe more than 4 foot tall.
- 3. The bearings and distances in degrees and feet between claim corners are as depicted on the above map.

DEPARTMENT OF INTERIOR
BUREAU OF LAND MANAGEMENT

RUN DATE:

03/05/2015

Page 1 of 1

Input Parameters for Geographic Report with Land

System Id = CR

Admin State = AZ

Geo State =

Casetype Begins With

Case Disp Txt = AUTHORIZED, CANCELLED, EXPIRED, PENDING, REJECTED, RELINQUISHED, WITHDRAWN

Mer Twp Rng =

Section =

Mtrs = 14 0092N 0020E 021, 14 0092N 0020E 999

Commodity =

Commodity Txt =

Pending Org =

Pend Org Decode =

Total Rows Returned: 20

RUN TIME: 11:03 AM

Adm State: AZ

UNITED STATES DEPARTMENT OF INTERIOR **BUREAU OF LAND MANAGEMENT** GEOGRAPHIC REPORT WITH LAND Sorted by Serial Number

RUN DATE:

03/05/2015

Page 1 of 3

Serial Number:

AZA 002936

Total Case Acres:

65.501.000

Casetype **Case Disp** 14 0092N 0020E Sect Sur Typ Sur Num Suff Subdivision **Act Pend**

246100 **AUTHORIZED** 021 **ALIQ** LOTS SW: 2;

Serial Number:

AZA 019323

Total Case Acres:

82.000

Sur Typ Sur Num Suff **Case Disp** 0092N 0020E Sect Subdivision **Act Pend** Casetype 14

282201

AUTHORIZED

SW: 021 **ALIQ** LOTS

2;

Serial Number:

AZA 022632

Total Case Acres:

35.980

Case Disp Sect Sur Typ Sur Num Suff **Subdivision Act Pend** Casetype 14 0092N 0020E

LOTS

286203

AUTHORIZED

ALIQ 021

E2SW: 2;

Serial Number:

AZA 022792BP

Total Case Acres:

7,891.200

Casetype **Case Disp** 14 0092N 0020E Sect Sur Typ Sur Num Suff **Subdivision**

Act Pend

220100

AUTHORIZED

021 FF LOT 1, SE, EXCEPT M&B;

Serial Number:

AZA 023641

Total Case Acres:

37.370

Case Disp Sect Sur Typ Sur Num Suff **Subdivision** Casetype 0092N 0020E 14 **Act Pend**

286203

AUTHORIZED

021

ALIQ LOTS E2SW:

2;

RUN TIME: 11:03 AM

UNITED STATES DEPARTMENT OF INTERIOR **BUREAU OF LAND MANAGEMENT GEOGRAPHIC REPORT WITH LAND** Sorted by Serial Number

RUN DATE: 03/05/2015

Page 2 of 3

Serial Number:

Adm State: AZ

AZA 031558

Total Case Acres:

1.000

<u>Casetype</u>	Case Disp	14	0092N	0020E	<u>Sect</u>	Sur Typ Sur Num	<u>Suff</u>	<u>Subdivision</u>	Act Pend
-----------------	-----------	----	-------	-------	-------------	-----------------	-------------	--------------------	----------

293200 **AUTHORIZED** 021 FF PORTIONS OF:

Serial Number:

AZA 031851

Total Case Acres:

1.000

Sur Typ Sur Num Suff **Subdivision** Casetype Case Disp 14 0092N 0020E Sect **Act Pend**

293200 **EXPIRED**

FF 021

PORTION OF:

Serial Number:

AZA 033350

Total Case Acres:

640.050

Sur Typ Sur Num Suff **Subdivision Act Pend** Casetype Case Disp 14 0092N 0020E Sect

LOTS

288100 AUTHORIZED

ALIQ 021

NESE, S2SE:

1;

Serial Number:

AZA 03335004

Total Case Acres:

928.320

Sur Typ Sur Num Suff 14 0092N 0020E **Sect** Subdivision **Act Pend** Casetype **Case Disp**

280004

AUTHORIZED

021 ALIQ NESE, S2SE;

1;

Serial Number:

AZA 03335005

Total Case Acres:

305.460

Sur Typ Sur Num Suff Sect Subdivision Casetype Case Disp 14 0092N 0020E **Act Pend**

LOTS

280004

AUTHORIZED

021 **ALIQ** E2SW;

RUN TIME: 11:03 AM

Adm State: AZ

UNITED STATES DEPARTMENT OF INTERIOR **BUREAU OF LAND MANAGEMENT GEOGRAPHIC REPORT WITH LAND Sorted by Serial Number**

RUN DATE:

03/05/2015

Page 3 of 3

Serial Number:

AZA 033433

Total Case Acres:

1.000

Case Disp Casetype 14

0092N 0020E Sect Sur Typ Sur Num Suff **Subdivision**

Act Pend

293200

EXPIRED

FF 021

PORTION OF;

Serial Number:

AZA 033821

Total Case Acres:

1.000

Casetype

Case Disp

0092N 14 0020E Sect Sur Typ Sur Num Suff

Subdivision

Act Pend

293200 **EXPIRED** 021

PORTION OF;

Serial Number:

AZA 035544

Total Case Acres:

5.000

Case Disp Casetype

14 0092N

Sect 0020E

Sur Typ Sur Num Suff

Subdivision

Act Pend

380913 **AUTHORIZED**

ALIQ 021

FF

W2W2;

Serial Number:

AZA 035766

Total Case Acres:

1.000

Casetype Case Disp

14 0092N 0020E

<u>Sect</u>

Sur Typ Sur Num Suff

Subdivision SW;

Act Pend

371511

AUTHORIZED

021 FF

TOWNSHIP 91/2 NORTH RANGE 2 EAST OF THE GILA AND SALT RIVER MERIDIAN, ARIZONA

YAVAPAI COUNTY

STATUS OF PUBLIC DOMAIN LAND AND MINERAL TITLES AND ACQUIRED LANDS

INDEX	TO	SE	GRE	GATED TRACTS						
RESURVEY		ORIGINAL SURVEY								
TRACT NO	Т	R	SEC	SUBDIVISION						
		Г								
		Ι								
		Г	_							

FOR ORDERS AFFECTING DISPOSAL OR USE OF UNIDENTRIED LANDS MITURAMN FOR CLASSFICATION, MINERALS, MATER AND/OR OTHER PUBLIC PURPOSES, REFER TO INDEX OF MISCELLANEOUS DOCUMENTS.

MDS 39 SE

AZA 27240 100° E 230° W

See 9 : ET/ZOEL/A, NM /4SE1/4, SW /4


See 31 : LOL 4, NEI/A, NW /4SE1/4, ET/ZSW /A

Sec 32 : NW /4NW /4

A 22689 Cooperation Hight Agreement		AZA 22192-8 55 14 VD Recon 55 14 AU Min D/C			3, ₃₇
1 1386, 2 1425 3 1425 1 1426 5 38.96	1 14.33 2 14.46 3 14.59 4 10.83 2 35.38	21 35.58 2 35.54 21 380377 AZA 22792- VD Recon	1 35.26 -22- 9 SEE SU NO 1	23 PPLEMENTAL PLAT AZA 23700 Bect of To	d 5
6 38.99	01629	1031935 / 11 D/C Alle Min	IZA 22792-8 S\$ 14 IB Recon Istd Min	1113	7 25.24 : All Hin
38.96 1 1 2 38.89	1 3913 4 36.76 A 2936 SO Des Black	AZA 23700-23 Bect of Taking AZA 22796 WD Recon	NO 1	IPPLEMENTAL PLAT	
	Canyon Traks Areas	1138507 1138507 11 D.C. All Hen D.C. All He	27	26	25
4 38.74	A 22632 7.5	1 1 1 1 1 1 1 1 1 1 1 1 1 1 1 1 1 1 1	PHX 084084 AR 032230		AZA 23700-23 Dect of Taking 1136856 D/C All No.
1 38.68 1 - 2 38.54		Pres 2001 - 2001 - A 1311 - A	200	ASS 8723 ASS	
3 38.50 3 38.50 1 1 1 A 22699 4 38.56 Deed Recon	32 A 22699	33 A 1910	A 2936 SII Des Black Canvon Trois Area	35 // 25700-25 // 26700 // 267	AZA 23700-23 Dect of Taking All Min
1139507 D/C All Hin	Beed Recon All Hin		Brt Au	Hin D/C F/s Lat	34'09'26.29"N Long
A 22689 Cooperation Mgmt Agreement		SCALE in chains to 5 o 10 20 30	60	Long WARNING STA This plot is the Bureou's Record only as a graphic display of the to	112'06'58.23"W

CURRENT TO GS T 9½ N R 2 E

34'09'00"N 112'06'00"W



OKLAHOMA CITY OK 730 24 FEB 2015 PM 5 L STATEMENT OF STATE

DLM /

12015 FEB 27 P 3: 24

PHCINIX, ARIZONA

BLM AZ STATE BITTUE

2015 FEB 27 P 3: 24

PHOENIX, ARIZONA

BLM

ONE North Central AVE. Suite 800

8500444270BW AZUMINISTISTATION HILLIAM