

**M
S
-**

0

1

6

4

8

6/30/02

(4-683.)

Mineral Survey No. 1648

Lot No. _____

GILA

_____ Land District.

FIELD NOTES

OF THE SURVEY OF THE MINING CLAIM OF

J.H. Mathias & Chas. Strang

KNOWN AS THE

High Card, New Era, Cochise, I. X. L. and Ohio.

Warren

_____ Mining District,

Cochise County, Arizona Territory, on unsurv. lands

Section Approximately. Township No. 23 S, Range 24 E 3d S R. B. & N

Surveyed under instructions dated March 27th 1902. 1

by Geo. C. Clark

U. S. Deputy Mineral Surveyor

Claim located Various Dates, 1

Survey commenced April 23th 1902, 1

Survey completed May 2nd 1902, 1

6-100

Claimants' Address: - Bisbee, Cochise County, Arizona Territory

PRELIMINARY OATHS OF ASSISTANTS IN SURVEY OF MINING CLAIM.

WE, B.F. Norton and F.W. Keksie, do solemnly swear that we will well and faithfully execute the duties of chain carriers; that we will level the chain upon even and uneven ground and plumb the tally-pins, either by sticking or dropping the same; that we will report the true distance to all notable objects, and the true length of all lines that we assist in measuring, to the best of our skill and ability, and in accordance with instructions given us, in the survey of the Mining Claim of _____

J.H. Mathias and Chas. Strong, known as the Highland, New Era, Cochise, T.X.L. and Ohio situate in Warren mining district, Cochise County, Arizona Territory, in Section _____, Township No. _____, Range No. On unsurv. Lands.

B.F. Norton, Chainman.
F.W. Keksie, Chainman.

Subscribed and sworn to by the above-named persons before me this 23th day of April, 1892, 18

J.M. McConnell

Notary Public in and for the County of Cochise, Territory of Arizona. My Commission expires Jan. 9 1904

I, _____ do solemnly swear that I will well and truly perform the duties of axeman, in the establishment of corners and other duties, according to instructions given me and to the best of my skill and ability, in the survey of the Mining Claim of _____

known as the _____, more fully described in the preceding affidavit.

_____, Axeman.

Subscribed and sworn to by the said _____ before me this _____ day of _____, 18

I, _____, do solemnly swear that I will well and truly perform the duties of flagman, in the establishment of corners and other duties, according to instructions given me and to the best of my skill and ability, in the survey of the Mining Claim of _____

known as the _____, more fully described in the preceding affidavit.

_____, Flagman.

Subscribed and sworn to by the said _____ before me this _____ day of _____, 18

HIGH CARD LODE

Feet.

1648

Beginning at cor No.1, the N.W.cor., identical with locat. and with cor.No.3, New Era Lode of this survey & S end cent. Pay Day Lode No.1563

A pine post 4 ft.long, 4 ins.sq.set in the ground in a mound of stones & scribed 1-1648 H.C.L.

Whence a rock in place 2.3 x 3 x 3.4 ft., chiseled x-1-1648 ^{B.R} bears S 45°13'W 113.50 ft. and U.S.M.M.No.4 bears N 47°12'W 6471 ft.

Thence N 49°13'E

300.00 To N end center, identical with cor.No.4 Pay Day Lode No.1563 and with location ^{for N end cent.} and with S.W.cor.Regular Lode unsurv.A pine post 4 ft.long, 4 ins.sq., set in a mound of stones.

600.00 Same bearing to cor.No.2, the N.E.cor., identical with location & with S end center & N.W.cor.respectively of the Regular & Well unsurveyed Claims.

A pine post 4 ft.long, 4 ins.sq.set 1 ft.in the ground in a mound of stones & scribed 2-1648 H.C.L.

Whence a rock in place 2.3 x 2.1 x 3 ft., chiseled x-2 1648 ^{B.R} bears S 19°27'W 67.50 ft.

Thence S 36°02'E

1487.20 To cor.No.3, the S.E.cor, identical with location & with the S.W., N.W.& N.E.cors.respectively of the Well, Fashion & Surplus, unsurv.Claims,

A pine post 4 ft.long, 4 ins.sq.set 1 ft.in the ground in a mound of stones & scribed 3-1648 H.C.L.

Whence a rock in place, level with surface, 2.3 x 2.8 ft. chiseled x-3-1648 B.R.bears N 81°35'W 211.6 ft.

Thence S 49°18'W

300.00 To S end center, a pine post in a mound of stones, identical with location

600.00 Same bearing to cor No.4, the S.W.cor.identical with location and with cors.No.3 & 4 respectively of the I.X.L.& New Era Lodes of this group & with the N.W.cor.unsurveyed Surplus Lode,

A pine post 4 ft.long, 4 ins.sq.set 1 ft.in the ground in a mound of stones & scribed 4-1648 H.C.L.

Whence a rock in place 1.2 x 1.6 x 2.3 ft.chiseled x-4-1648 B.R.bears N 52°24'W 114.5 ft.

Thence N 36°02'W

1487.20 To cor.No.1, the place of beginnig.

LEDGE

The presumable course of the mineral bearing vein on this claim as nearly as can be determined from the development work done, is, from the N end center of location S 36°02'E 1487.20 ft.

2

4

COCHISE

Feet.

1648

- Beginning at cor.No.1,the N.W.cor.,identical with location & with cor.No.6,Top Gallant Lode No.1564,
A pine post 4 ft.long,4 ins.sq.set 1 ft.in the ground in a mound of stones & scribed 1-1648 C.L.
Whence a rock in place .6 x 1.3 x 2.5 ft, chiseled x-1-1648 B.R.bears S 15°22'W 11.4 ft. *U.S.M.M. No 4 bears N 36° 37' W 64.351 Ft.*
Thence N 40°41'E
- 84.50 To cor No.7,Top Gallant Lode No.1564
- 147.50 Same bearing to intersection line 5-6 Oklahoma Lode No.1398 at S 87°48'W 84.46 ft.from cor.No.5
- 256.70 Same bearing to intersection line 4-5 Oklahoma Lode No.1398 at N 0°59'W 67.40 ft.from cor No.5
- 297.40 Same bearing to pine post in mound of stones,identical with location for the N end center
- 597.40 Same bearing to cor.No.2,the N.E.cor,identical with location & with cor.No.1,New Era Lode of this group,
A pine post & scribed 2-1648 C.L.
Thence S 35°47'30"E
- 1487.50 To cor.No.3,identical with location and with corners 1,2 & 6 of the I.K.L.,Ohio & New Era Lodes respectively,claims of this survey,a pine post & scribed 3-1648 C.L.
Thence S 49°41'E
- 300.00 To S end center,a pine post in a mound of stones,identical with location & with N end center Ohio Lode of this group
- 300.00 Same bearing to cor.No.4,the S.W.cor.identical with location & with cor.No.1,Ohio Lode of this survey & cor.No.2,Just Discoveret Lode No.1678,
A pine post & scribed 4-1648 C.L.
Thence N 35°39'W
- 635.70 To cor No.5 ,identical with cor.No.1,Just Discoveret Lode & on Line 2-3 St.Louis Lode No.1564
A pine post 4 ft.long,4 ins.sq.set 1 ft.in the ground in a mound of stones scribed 5-1648 C.L.
Whence a pointed rock in place 1.5 ft.high,2 ft.sq.at base,chiseled x-5-1648 B.R.bears S 15°26'E 106.5 ft.
Thence N 15°19'E
- 308.50 To cor.No.6,identical with cor.No.2,St Louis Lode No.1564,a pine post 4 ft.long.4 ins.sq.set 1 ft.in the ground in a mound of stones & scribed 6-1648 C.L.
Whence a rock in place 1.5 x 2.7 x 3.2 ft.chiseled x 6-1648 B.R.bears S 37°45'E 25.90 ft.

Feet.

(#2, Cochise)

Thence N 86°56'W

300.00 To N end center St Louis Lode No.1564

306.80 Same bearing to cor No.7, a pine post 4 ft. long, 4 ins. sq. set 1 ft. in the ground in a mound of stones & scribed 7-1648 C.L.

Whence a quartzite cropping 18 ins. high, course N.W. & S.E. chiseled on apex x-7-1648 B.R. bears S 88°25'W 112.3 ft. and cor. No.4, Top Gallant Lode No.1564, bears N 86°56'W 88.50 ft.

Thence N 35°46'W

302.00 To cor. No.5, Top Gallant Lode No.1564

468.00 Same bearing to cor. No.1, the place of beginning.

LEDGE

The course of the mineral bearing ledge on this claim as nearly as can be determined from the outcrop and development work done, is from the S end center of locat. N 35°47'30"W 1487.50 ft.

Feet.

1848

- Beginning at cor.No.1,the N.W.cor.,identical with locat.
and with cor.No.2,Cochise Lode of this survey,a pine
post 4 ft.long,4 ins.sq.set 1 ft.in the ground in a mound
of stones & scribed 1-1848 N.E.L.
Whence a rock in place 3.5 ft.high,18 ins.sq.chiseled
x 1-1848 B.R.bears S 50°31'W 127.4 ft.and U.S.M.M.No.4
bears N 41°58'30"W 6429.60 ft.
Thence N 49°41'E
- 293.50 To cor.No.2,identical with location for the N end center
and with cors.No.5 Pay Day Lode No.1563 & No.5,Sorrel Horse
Lode No.1476,a pine post 4 ft.long,4 ins.sq.set 1 ft.in the
ground in a mound of stones & scribed 2-1848 N.E.L.
Whence a rock in place .9 x 2.5 x 2 ft.chiseled x 2-
1848 B.R.bears S 63°02'E 239.4 ft.
Thence N 49°18'E
- 300.00 To cor.No.3,the N.E.cor.,identical with location & with
cor.No.1,High Card Lode of this Survey & with the S end
center Pay Day Lode No.1563,a pine post & scribed 3-
1848 N.E.L.
Thence S 36°02'E
- 1487.20 To cor.No.4,the S.E.cor.,identical with location & with
cors.No.3 & 4 of the I.X.L. & High Card respectively;
claims of this survey & with the N.W.cor of the unsurveyed
Surplus Lode;a pine post & scribed 4-1848 N.E.L.
Thence S 49°13'W
- 300.00 To cor.No.5,identical with location for the S end center
and with cor.No.2 I.X.L.Lode of this survey,a pine post
4 ft.long,4 ins.sq.set 1 ft.in the ground in amound of
stones & scribed 5-1848 N.E.L.
Whence a limestone cropping,1 ft.high,course N.E.& S.W.
chiseled x-5-1848 B.R. bears S 54°12'W 205.40 ft.
Thence S 49°41'E
- 300.00 To cor.No.3,The S.W.cor.,identical with location & with
corners No.1,2 & 3 respectively of the I.X.L.,Ohio & Cochise
Lodes of this group,a pine post & scribed 6-1848N.E.L.
Thence N 35°47'30"W
- 1487.50 ft.to cor.No.1,the place of beginning.

LEDGE

The presumable course of the mineral bearing ledge on
this claim as nearly as can be determined from the
development work done, is from cor.No.2 S 36°02'E 1487.20ft.

Feet.

1648

- Beginning at cor.No.1,the N.W.cor.,identical with locat.
and with corners No.2,3 & 6 respectively of the Ohio,
Cochise & New Era Lodes of this survey,a pine post 4 ft.
long,4 ins.sq.set 1 ft.in the ground in a mound of
stones & scribed 1-1648 I.X.L.
Whence a rock in place 1.3 x 1.9 x 2.4 ft.chiseled x-1
1648 B.R.bears N 65°07'W 56.8 ft.and U.S.M.M.No.4 brs.
N 40°47'W 7905 ft.
- Thence N 49°41'E
- 300.00 To cor.No.2,identical with location for N end center &
with cor.No.5 New Era Lode of this group
A pine post & scribed 2-1648 I.X.L.
- Thence N 49°18'E
- 300.00 To cor.No.3,identical with location & with corners No.
4 New Era & High Card Lodes of this survey & with the
N.W.cor.unsurveyed Surplus Lode,a pine post & scribed
3-1648 I.X.L.
- Thence S 35°49'E
- 1494.80 To cor.No.4,the S.E.cor.,identical with location & with
the S.W.cor.unsurveyed Surplus Lode,a pine post 4 ft.
long 4 ins.sq.set 1 ft.in the ground in a mound of
stones & scribed 4-1648 I.X.L.
Whence a rock in place 1.6 x 2 x 2.7 ft.,chiseled x 4-
1648 B.R.bears N 85°53'W 98.6 ft.
- Thence S 49°18'W
- 300.00 To cor.No.5,identical with location for the S end cent.
A pine post 4 ft.long,4 ins.sq.set 1 ft.in the ground
in a mound of stones & scribed 5-1648 I.X.L.
Whence a flat rock in place 2.7 x 5.7 ft.chiseled x-
5-1648 B.R.bears S 16°20'W 67.6 ft.
- Thence S 49°41'W
- 300.00 To cor.No.6,the S.W.cor.,identical with location & with
cor.No.3 Ohio Lode of this survey,a pine post 4 ft.long,
4 ins.sq.set 1 ft.in the ground in a mound of stones &
scribed 6-1648 I.X.L.-Whence a rock in place 2.5x 3.4x
4.3 ft.chiseled x 6-1648 B.R.bears N 21°E 32.1 ft.
- Thence N 35°49'W
- 1494.80 To cor.No.1,the place of beginning.
- LEDGE
- The presumable course of the mineral bearing ledge on
this claim as nearly as can be determined from the
development work done,is from cor.No.2 S 35°49'E 1494.80ft.

Feet.

1848

- Beginning at cor.No.1,the N.W.cor.,idencical with location & with cors.No.4,Cochise Lode of this group & No.2 Just discoveret Lode No.1678,a pine post 4 ft.long 4 ins.sq.set 1 ft.in the ground in a mound of stones & scribed 1-1848 O.L.
- Whence a rock in place 2 ft.sq.,1.2 ft.high,chiseled x-1-1848 B.R.bears S 32°14'E 117.4 ft.and U.S.M.M.No.4 bears N 36°26'30"W 7923 ft.
- Thence N 49°41'E
- 300.00 To N end center,identical with location & with S end & center Cochise Lode of this survey
- 300.00 Same bearing to cor.No.2,the N.E.cor,identical with location & with corners No.1,3 & 6 respectively of the I.X.L.,Cochise & New Era Lodes of this survey,a pine post & scribed 2-1848 O.L.
- Thence S 35°49'E
- 1494.80 To cor.No.3,the S.E.cor.,identical with location & with cor.No.6,I.X.L.Lode of this group,a pine post & scribed 3-1848 O.L.
- Thence S 49°41'W
- 300.00 To S end center,a pine post in a mound of stones,identical with location
- 600.00 Same bearing to cor.No.4,the S.W.cor.,identical with location & with the N.W.cor.,unsurveyed Wallace Lode,a pine post 4 ft.long,4 ins.sq.set 1 ft.in the ground in a mound of stones & scribed 4-1848 O.L.
- Whence a rock in place .5 x 15 x 2.5 ft.,chiseled x 4 1848 B.R.bsars N 36°09'W 33.8 ft.
- Thence N 55°49'W
- 608.40 To cor.No.3 Just discoveret Lode No.1678 & the N.E.cor. unsurveyed Key Mining Claim.
- 1494.80 Same bearing to cor.No.1,the place of beginning.

LEDGE

The presuable course of the mineral bearing ledge on this lode as nearly as can be determined from the development work done is from the N end center of location S 35°49'E 1494.80 ft.

IMPROVEMENTS

I certify that the value of the labor & improvements on this group, placed thereon by the claimants or their grantors, is not less than \$500.00 for each claim thereof & that said improvements consist of:-

HIGH CARD

No.1	Disc. Shaft 4x6x10ft. brs from N end cent. S 36°E	28ft.	\$ 100.00
No.2	Shaft 4x6x10ft. brs. from S end cent N 31°28'W	80ft.	100.00
No.3	Shaft 4x6x12ft. " " " " " N 8°53'W	118 ft	120.00
No.4	Shaft 4x6x10ft. " " " " " N 14°40'W	680.0ft	100.00
No.5	Shaft 4x6x13ft. " " " " " N 15°30'W	650ft.	130.00
Total improvements High Card Lode			\$550.00

NEW ERA

No.1	Disc. Shaft 4x6x10ft. brs. from cor. No. 2, S 35°45'E	680ft.	100.00
No.2	Shaft 4x6x11ft. brs. from cor. No. 6 N 31°56'W	1127 "	110.00
No.3	Shaft 4x6x10ft. " " " " " N 32°20'W	1130 "	100.00
No.4	Shaft 4x6x10ft. " " " " " N 32°05'W	1100 "	100.00
No.5	Shaft 4x6x10ft. " " " " " N 32°58'W	1053 "	100.00
No.6	Shaft 4x6x10ft. " " " " " N 1°58'W	858 "	100.00
Total Improvements New Era Lode			\$810.00

COCHISE

No.1	Disc. Shaft 4x6x10ft. brs. from cor. No. 3, N 46°32'W	1260 "	100.00
No.2	Shaft 4x6x10ft. brs. from cor. No. 3, N 68°31'W	730 "	100.00
No.3	Shaft 4x6x11ft. " " " " " N 50°00'W	100. "	110.00
No.4	Shaft 4x6x10ft. " " " " " N 68°51'W	50 "	100.00
No.5	Shaft 4x6x12ft. " " " " " S 60°55'W	85 "	120.00
No.6	Shaft 4x6x10ft. " " " " " N 68°47'W	661 "	100.00
Total Improvements Cochise Lode			\$630.00

OHIO

No.1	Disc. Shaft 4x6x10ft. brs from cor. No. 3 Just Discovered. No. 1678 on line 4-1 at 608.4ft. from cor. No. 4, N 1°15'W 472 ft.		100.00
No.2	Shaft 4x6x10ft. brs. from same point S 67°57'E	610 "	100.00
No.3	Shaft 4x6x12ft. " " cor. No. 2 S 18°25'E	478 "	120.00
No.4	Shaft 4x6x10ft. " " " " S 22°47'E	453 "	100.00
No.5	Shaft 4x6x10ft " " " " S 25°45'E	440.00	100.00
No.6	Shaft 4x6x11ft. " " " " S 8°51'E	550 "	110.00
Total Improvements Ohio Lode			\$630.00

I.X.L.

(Improvements cont.)

No.1	Disc. Shaft 4x5x11ft. brs. from cor. No.1,	S 57°20'E	770ft.	\$ 100.00
No.2	Shaft 4x6x10 ft. brs. from same point	S 67°35'E	642	100.00
No.3	Shaft 4x6x10ft. " " " "	S 57°46'E	675	100.00
No.4	Shaft 4x6x11ft. " " " "	S 56°10'E	655 "	100.00
No.5	Shaft 4x6x10ft. " " " "	S 53°24'E	650 "	100.00
No.6	Shaft 4x6x50ft. " " " "	S 70°00'E	722 "	300.00
Total Improvements I.X.L. Lode				\$1100.00
Total Improvements on Group				\$3520.00

LOCATION

This group of claims is located about 5 miles east of Bisbee, on unsurveyed public lands, approximately in Township No. 23 S, Range No. 24 E, Gila & Salt River Base & Meridian: in the Warren Mining District, Cochise County Arizona Territory.

AREAS

Total & Net Area High Card Lode	20.416 Acres
" " " " New Era "	20.312 "
" " " " I.X.L. "	20.510 "
" " " " Ohio "	20.525 "
" Area Cochise Lode	19.310 "
Less " in confl. Oklahoma 1528	<u>0.065</u> "
Net " Cochise Lode	<u>19.245</u> "
Total & Net Area Group	101.017 Acres

ADJOINING CLAIMS

North

Top Gallant No. 1564, Calumet & Pittsburg Mining Co. Owners
 Oklahoma No. 1308, Thomas Higgins, Owner
 Sorrel Horse No. 1476, Mason & Brophy, Owners
 Pay Day No. 1565, L.C. Shattuck, Owner
 Regular, unsurveyed, same owners.

East

Vacant Ground
 Well & Fashion, unsurveyed, Jacob Pirrung et al, Owners.
 Surplus " Same owners

South

Wallace Lode, unsurveyed, Same Owners

West

Key, unsurveyed, Martin O'Hare, Owner
 Just Discoveret No. 1678, Jacob Pirrung et al, Owners
 St Louis No. 1564 Shattuck & Grenfell, Owners
 Top Gallant No. 1564 Calumet & Pittsburg Mining Co. Owners.

Magnetic Variation 11°45'E

Bisbee Cochise Co, Arizona.

May 2nd, 1902

Geo. C. Clark
 U.S. Deputy Min. Surveyor

AMENDED

Notice of Mining Location.

LODE CLAIM.

To All Whom It May Concern:

This mining claim, the name of which is the New Era Mining Claim, situate on lands belonging to the United States of America, and in which there are valuable mineral deposits, was entered upon and located for the purpose of exploration and purchase by John H. Mathias, Charles Strong and Florence J. Foster as Administrators of the estate of E. R. Sampson, deceased, (Locator must insert either "a citizen of the United States," or, "who has declared his intention to become a citizen of the United States.") the undersigned, on the 5th day of March 1902

The length of this claim is 1500 feet, and we claim 660 feet in a N. Westerly direction, and 740 feet in a N. Easterly direction from the center of the discovery shaft, at which this notice is posted, lengthwise of the claim, together with 300 feet in width of the surface grounds, on each side of the discovery monument of said claim. The general course of the lode deposit and premises is from the NW to the SE

The claim is situated and located in the Warren Mining District, in Cochise County, in the Territory of Arizona, about 2 miles in a N. Easterly direction from Bisbee and is bounded on the N by Sorel Horse & Pay Day Patent survey - on the E by High Cold Lode, unsurveyed, on S by J. L. & on West by Cochise unsurveyed claims.

The surface boundaries of the claim are marked upon the ground as follows: Beginning at

at a point in a N. Westerly direction 660 feet from the discovery shaft (at which this notice is posted), being in the center of the North end line of said claim; thence N. Easterly 300 feet to a Monument & post, being the NE corner of said claim; thence N. Easterly 1500 feet to a Monument & post, being at the NE corner of said claim; thence N. Westerly 300 feet to a Monument & post at the center of the S end of said claim; ~~thence~~ same bearing 600 feet to a Monument & post, being at the SE corner of said claim; thence N. Westerly 1500 feet to a Monument & post at the NW corner of said claim; thence N. Easterly 300 feet to the place of beginning.

All done under the provisions of Chapter Six, of Title XXXII, of the Revised Statutes of the United States, and of an Act of the General Assembly of Arizona, entitled "An Act to Revise and Codify the Laws of the Territory of Arizona," approved March 16, 1901.

This is an Amended Location Notice of the New Era Mining Claim, located by J. H. Mathias and Chas Strong on the 29th day of August 1893 ~~190~~, and recorded in Book 12 of Records of Mines, at page 624, in the office of the County Recorder of the aforesaid County of Cochise to which reference is hereby made, and this Amended Location Notice is made and posted to correct errors in the description in the said original Location Notice.

Dated and posted on the ground this 5th day of March 1902

John H. Mathias
Charles Strong
Florence J. Foster as
Administrators of Estate
of E. R. Sampson, deceased

County of Cochise } ss

I, Frank Stare, County Recorder in and for the County and

Territory aforesaid, do hereby certify that the within instrument was filed for record at 1 o'clock, P M.,

on this 6th day of March, 1902, and duly recorded in Book No. 20

of Records of Mines Records of Cochise County, Arizona, at page 31

WITNESS my hand and official seal the day and year first above written,

Frank Stare

County Recorder.

By R. M. Battick,
Deputy.

AMENDED

Notice of Location.

LODE CLAIM.

New Era
Mining Claims,

Dated March 5th 1902

Filed and recorded at request of

J. M. O'Connell

Mar. 6 A. D. 1902

at 1 P. M.

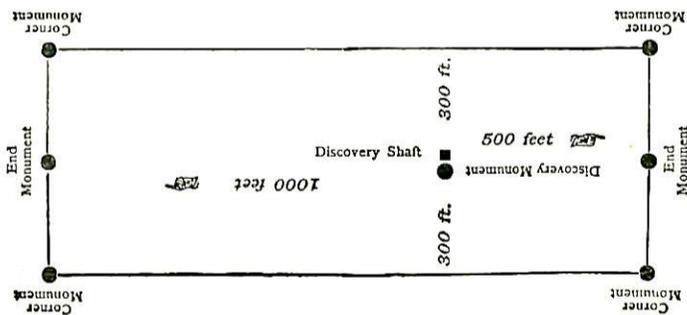
Book 20 Records of Mines

Page 31

Frank Stare
County Recorder.

By _____
Deputy Recorder.

The H. H. McNeill Co., Printers, Phoenix, Arizona



This diagram is to give locator a general idea of plan of location under the new law. The Discovery Shaft can be in the center of claim or any distance from either end desired. In the diagram it is placed 500 feet from one end and 1000 feet from the other. Commence description of claim at a center end monument, giving its distance and direction from center of Discovery Shaft; thence bound the claim in either direction. In description be careful to state locality of claim with reference to some natural object, or permanent monument, as will identify the claim.

ref

Notice of Mining Location.

LODE CLAIM.

To All Whom It May Concern:

This mining claim, the name of which is the High Card Mining Claim, situate on lands belonging to the United States of America, and in which there are valuable mineral deposits, was entered upon and located for the purpose of exploration and purchase by John H. Mathias, Charles Strong and Florence J. Foster as Administrators of Estate of E. R. Rampson deceased (Locator must insert either "a citizen of the United States," or, "who has declared his intention to become a citizen of the United States.")

the undersigned, on the 5th day of March 1902

The length of this claim is 1500 feet, and WE claim 28' feet

in a N Westerly direction, and 1472 feet in a S. Easterly direction from

the center of the discovery shaft, at which this notice is posted, lengthwise of the claim, together with 300 feet in width of the surface grounds, on each

side of the discovery monument of said claim. The general course of the lode deposit and premises is from the N.W. to the S.E.

The claim is situated and located in the Warren Mining District, in Coconino County, in the Territory of Arizona, about 2 miles

in a S. Easterly direction from Bisbee and is bounded on the North by the Pay Day, Patented Lode & Regular, Unsurveyed claims, on the E. by Well claim, unsurveyed; on the S. by Surplus Lode, unsurveyed; on W by unsurveyed New Era Lode

The surface boundaries of the claim are marked upon the ground as follows: Beginning at

at a point in a N Westerly direction 28 feet from the discovery shaft (at which this notice is posted), being in the center of the North end line of said claim; thence N. Easterly 300 feet to a Monument & post, being the N.E. corner of said claim; thence S. Easterly 1500 feet to a Monument & post, being at the S.E. corner of said claim; thence S. Westerly 300 feet to a Monument & post at the center of the S end of said claim; thence S. Westerly 300 feet to a Monument & post, being at the S.W. corner of said claim; thence N. Easterly 1500 feet to a Monument & post at the NW corner of said claim; thence N. Easterly 300 feet to the place of beginning.

All done under the provisions of Chapter Six, of Title XXXII, of the Revised Statutes of the United States, and of an Act of the General Assembly of Arizona, entitled "An Act to Revise and Codify the Laws of the Territory of Arizona," approved March 16, 1901.

This is an Amended Location Notice of the High Card Mining Claim, located by J. H. Mathias & Chas Strong on the 29th day of August 1893, and recorded in Book 12 of Records of Mines, at page 623 in the office of the County Recorder of the aforesaid County of Coconino to which reference is hereby made, and this Amended Location Notice is made and posted to correct errors in the description in the said original Location Notice.

Dated and posted on the ground this 5th day of March 1902

John H Mathias
Charles Strong
Florence J Foster, as
Administrators of Estate
of E. R. Rampson, deceased

County of Cochise } ss

I, Frank Hare, County Recorder in and for the County and

Territory aforesaid, do hereby certify that the within instrument was filed for record at 1 o'clock, P M.,

on this 6th day of March 1902, and duly recorded in Book No. 20,

of Records of Mines, Records of Cochise County, Arizona, at page 36

WITNESS my hand and official seal the day and year first above written.

Frank Hare

County Recorder.

By R. M. Battich
Deputy

AMENDED

Notice of Location.

LODE CLAIM.

High Carol
Mining Claim

Dated March 5th 1902

Filed and recorded at request of

J. M. O'Connell

Mar. 6 A. D. 1902

at P. M.

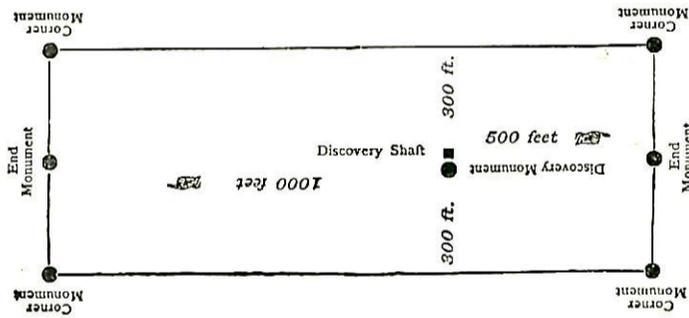
Book Records of Mines

Page 36

Frank Hare
County Recorder.

By Deputy Recorder.

pd



This diagram is to give locator a general idea of plan of location under the new law. The Discovery Shaft can be in the center of claim or any distance from either end desired. In the diagram it is placed 500 feet from one end and 1000 feet from the other. Commence description of claim at a center end monument, giving its distance and direction from center of Discovery Shaft; thence bound the claim in either direction. In description be careful to state locality of claim with reference to some natural object, or permanent monument, as will identify the claim.

Notice of Mining Location.

LODE CLAIM.

To All Whom It May Concern:

This mining claim, the name of which is the Ohio, Mining Claim, situate on lands belonging to the United States of America, and in which there are valuable mineral deposits, was entered upon and located for the purpose of exploration and purchase by John H. Mathias, Charles Strong and Florence J. Foster as administrators of Estate of E. R. Sampson deceased.

(Locator must insert either "a citizen of the United States," or, "who has declared his intention to become a citizen of the United States.")
the undersigned, on the 5th day of March 1902

The length of this claim is 1500 feet, and We claim 440 feet

in a N Westerly direction, and 1060 feet in a S Easterly direction from

the center of the discovery shaft, at which this notice is posted, lengthwise of the claim, together with 300 feet in width of the surface grounds, on each

side of the discovery monument of said claim. The general course of the lode deposit and premises is from the N W to the N, E,

The claim is situated and located in the Warren Mining District, in Cochise County, in the Territory of Arizona, about 2 miles

in a South Easterly direction from Beber and is bounded on the N, E + S respectively by the Cochise, J. K. L and Wallace unsurveyed claims and the North half of the W side line is identical with the E side line of Sampson fraction unsurveyed lode.

The surface boundaries of the claim are marked upon the ground as follows: Beginning at

at a point in a N Westerly direction 440 feet from

the discovery shaft (at which this notice is posted), being in the center of the North end line of said claim; thence North Easterly 300 feet to a Monument

and post, being the N East corner of said claim; thence South Easterly 1500 feet to a Monument & post, being at the

S East corner of said claim; thence S Westerly 300 feet to a Monument & post at the center of the S end of said claim;

thence same bearing 600 feet to a Monument & post, being at the S W corner

of said claim; thence N Westerly 1500 feet to a Monument & post at the N. W. corner of said claim; thence

300 feet to the place of beginning.

All done under the provisions of Chapter Six, of Title XXXII, of the Revised Statutes of the United States, and of an Act of the General Assembly of Arizona, entitled "An Act to Revise and Codify the Laws of the Territory of Arizona," approved March 16, 1901.

This is an Amended Location Notice of the Ohio Mining Claim, located by J. H. Mathias & Chas. Strong on the 29th day of

August 1893 ~~190~~, and recorded in Book 12 of Records of Mines, at page 624, in the office of the County Recorder of the aforesaid County of Cochise

to which reference is hereby made, and this Amended Location Notice is made and posted to correct errors in the description in the said original Location Notice.

Dated and posted on the ground this 5th day of March 1902

John H Mathias
Charles Strong
Florence Foster ad
Administrators of Estate
of E. R. Sampson deceased.

County of Cochise } ss

I, Frank Hare

County Recorder in and for the County and Territory aforesaid, do hereby certify that the within instrument was filed for record at 1 o'clock, P M., on this 6th day of March 1902 and duly recorded in Book No. 20 of Records of Mines Records of Cochise County, Arizona, at pages 37

WITNESS my hand and official seal the day and year first above written.

Frank Hare

County Recorder.

By C. M. Battich Deputy.

AMENDED

Notice of Location.

LODE CLAIM.

Ohio Mining
Claim

Dated March 5th 1902

Filed and recorded at request of

J. M. O'Donnell

Mar. 6, A. D. 1902.

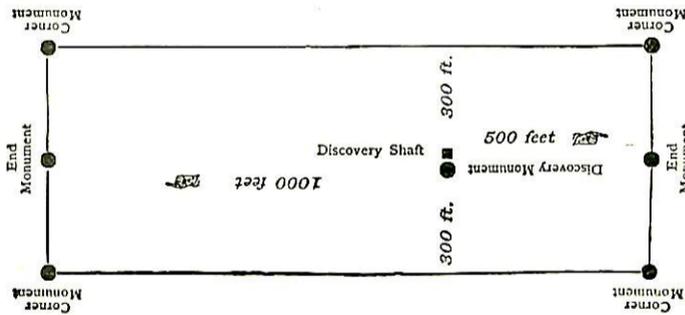
at 1 P M.

Book 20 Records of Mines

Page 37

Frank Hare
County Recorder. R

By Deputy Recorder.



This diagram is to give locator a general idea of plan of location under the new law. The Discovery Shaft can be in the center of claim or any distance from either end desired. In the diagram it is placed 500 feet from one end and 1000 feet from the other. Commence description of claim at a center end monument, giving its distance and direction from center of Discovery Shaft; thence bound the claim in either direction. In description be careful to state locality of claim with reference to some natural object, or permanent monument, as will identify the claim.

pd

AMENDED

Notice of Mining Location.

LODE CLAIM.

To All Whom It May Concern:

This mining claim, the name of which is the J. K. L. Mining Claim, situate on lands belonging to the United States of America, and in which there are valuable mineral deposits, was entered upon and located for the purpose of exploration and purchase by John H. Mathias, Charles Strong and Florence I. Foster as Administratrix of Estate of E. R. Sampson Deceased (Locator must insert either "a citizen of the United States," or, "who has declared his intention to become a citizen of the United States.")

the undersigned, on the 5th day of March 1902

The length of this claim is 1500 feet, and WE claim 580 feet

in a N Westerly direction, and 920 feet in a N Easterly direction from

the center of the discovery shaft, at which this notice is posted, lengthwise of the claim, together with 300 feet in width of the surface grounds, on each

side of the discovery monument of said claim. The general course of the lode deposit and premises is from the N.W. to the N.E.

The claim is situated and located in the Warren Mining District, in

Cochise County, in the Territory of Arizona, about 2 miles in a South Easterly direction from Bisbee. It is bounded on

the N.E. & W. respectively by New Era, Surplus, Wallace & Ohio unsurveyed claims

The surface boundaries of the claim are marked upon the ground as follows: Beginning at

at a point in a N Westerly direction 580 feet from the discovery shaft (at which this notice is posted), being in the center of the North

end line of said claim; thence N Easterly 300 feet to a Monument and post, being the N East

corner of said claim; thence N Easterly 1500 feet to a Monument & post, being at the N.E.

corner of said claim; thence South Westerly 300 feet to a Monument & post at the center of the N. end of said claim;

thence S Westerly 300 feet to a Monument & post, being at the S.W.

corner of said claim; thence N Westerly 1500 feet to a Monument & post at the N.W. corner of said claim; thence N Easterly 300 feet to the place of beginning.

All done under the provisions of Chapter Six, of Title XXXII, of the Revised Statutes of the United States, and of an Act of the General Assembly of Arizona, entitled "An Act to Revise and Codify the Laws of the Territory of Arizona" approved March 16, 1901.

This is an Amended Location Notice of the J. K. L. Mining Claim, located by J. H. Mathias & Chas. Strong on the 29th day of

August 1893, and recorded in Book 12 of Records of Mines, at page 625, in the office of the County Recorder of the aforesaid County of Cochise

to which reference is hereby made, and this Amended Location Notice is made and posted to correct errors in the description in the said original Location Notice.

Dated and posted on the ground this 5th day of March 1902

John H Mathias
Charles Strong
Florence I Foster as
Administratrix of Estate
of E. R. Sampson Deceased

TERRITORY OF ARIZONA,
County of Cochise } ss

I, Frank Hare, County Recorder in and for the County and Territory aforesaid, do hereby certify that the within instrument was filed for record at 1 o'clock, P M., on this 6th day of March 1902, and duly recorded in Book No. 20, of Records of Mines, Records of Cochise County, Arizona, at page 35

WITNESS my hand and official seal the day and year first above written.

Frank Hare
County Recorder.
By R. M. Battich,
Deputy.

AMENDED
Notice of Location.

LODE CLAIM.

L X L
Mung Claim

Dated March 5 1902

Filed and recorded at request of
J. M. O'Connell

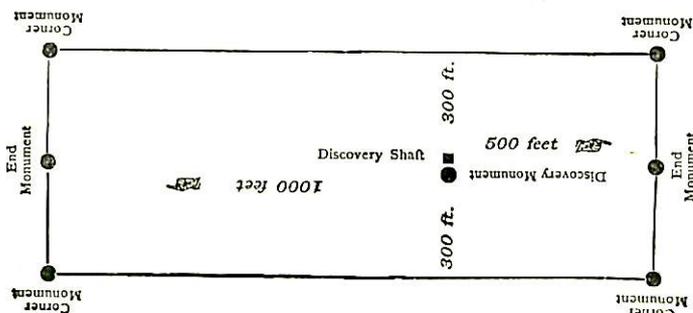
at Mar. 6 A. D. 1902
1 P. M.

Book 20 Records of Mines
Page 35

By Frank Hare
County Recorder.

Deputy Recorder.

The H. H. McNeil Co., Printers, Phoenix, Arizona.



This diagram is to give locator a general idea of plan of location under the new law. The Discovery Shaft can be in the center of claim or any distance from either end desired. In the diagram it is placed 500 feet from one end and 1000 feet from the other. Commence description of claim at a center end monument, giving its distance and direction from center of Discovery Shaft; thence bound the claim in either direction. In description be careful to state locality of claim with reference to some natural object, or permanent monument, as will identify the claim.

AMENDED

Notice of Mining Location.

LODE CLAIM.

To All Whom It May Concern:

This mining claim, the name of which is the Cochise Mining Claim, situate on lands belonging to the United States of America, and in which there are valuable mineral deposits, was entered upon and located for the purpose of exploration and purchase by John H Mathias, Charles Strong and Florence J Foster, as administrators of the estate of O. R. Sampson, (Locators must insert either "a citizen of the United States," or, "who has declared his intention to become a citizen of the United States.") the undersigned, on the 5th day of March 1902

The length of this claim is 1500 feet, and WE claim 280 feet in a N. Westerly direction, and 1220 feet in a S. Easterly direction from the center of the discovery shaft, at which this notice is posted, lengthwise of the claim, together with 300 feet in width of the surface grounds, on each side of the discovery monument of said claim. The general course of the lode deposit and premises is from the N. W. to the S. E.

The claim is situated and located in the Warren Mining District, in Cochise County, in the Territory of Arizona, about 2 miles in a S. Easterly direction from Bisbee and is bounded on N by the Sorel Horse, Oklahoma, & Top Gallant, all patented mining claims and on the W by the Top Gallant and St Louis Patent Mining claims and Professor Foster unpatented lode

The surface boundaries of the claim are marked upon the ground as follows: Beginning at

at a point in a N. Westerly direction 280 feet from the discovery shaft (at which this notice is posted), being in the center of the N end line of said claim; thence N Easterly 300 feet to a Monument and post, being the NE corner of said claim; thence S. Easterly 1500 feet to a Monument & post, being at the S. E. corner of said claim; thence 300 feet to a Monument & post at the center of the S end of said claim; thence same bearing 600 feet to a Monument & post, being at the S. W. corner of said claim; thence N Westerly 1500 feet to a Monument & post at the N W corner of said claim; thence N Easterly 300 feet to the place of beginning.

All done under the provisions of Chapter Six, of Title XXXII, of the Revised Statutes of the United States, and of an Act of the General Assembly of Arizona, entitled "An Act to Revise and Codify the Laws of the Territory of Arizona," approved March 16, 1901.

This is an Amended Location Notice of the Cochise Mining Claim, located by J. H Mathias and Char Strong on the 30th day of August 1893, and recorded in Book 12 of Records of Mines, at page 625, in the office of the County Recorder of the aforesaid County of Cochise to which reference is hereby made, and this Amended Location Notice is made and posted to correct errors in the description in the said original Location Notice.

Dated and posted on the ground this 5th day of March 1902

John H Mathias
Charles Strong
Florence J Foster
as administrators of the estate

of O. R. Sampson, deceased

TERRITORY OF ARIZONA,
County of Cochise } ss

I, Frank Hare, County Recorder in and for the County and Territory aforesaid, do hereby certify that the within instrument was filed for record at 1 o'clock, P. M., on this 6th day of March, 1902, and duly recorded in Book No. 20 of Records of Mines, Records of Cochise County, Arizona, at page 34

WITNESS my hand and official seal the day and year first above written.

Frank Hare
County Recorder.
By R. M. Kattich, Deputy

AMENDED
Notice of Location.
LODE CLAIM.

Cochise
Mining Claim

Dated March 5th, 1902

Filed and recorded at request of
J. M. O'Connell

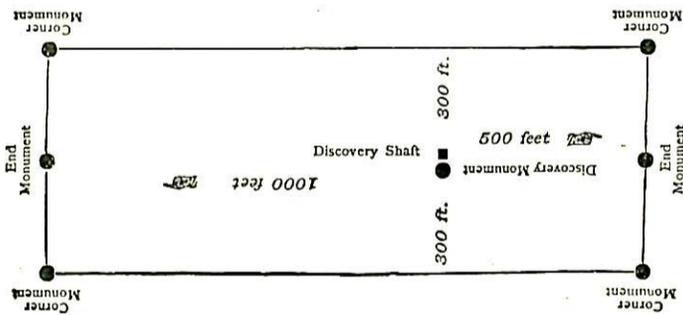
Mar. 6 A. D. 1902
at P. M.

Book 20 Records of Mines.
Page 34

Frank Hare
County Recorder.

By _____
Deputy Recorder.

Geo H. H. McNeil Co., Printers, Phoenix, Arizona.



This diagram is to give locator a general idea of plan of location under the new law. The Discovery Shaft can be in the center of claim or any distance from either end desired. In the diagram it is placed 500 feet from one end and 1000 feet from the other. Commence description of claim at a center end monument, giving its distance and direction from center of Discovery Shaft; thence bound the claim in either direction. In description be careful to state locality of claim with reference to some natural object, or permanent monument, as will identify the claim.

pd

FINAL OATHS FOR SURVEYS.

LIST OF NAMES.

A list of the names of the individuals employed by Geo. C. Clark
 United States Deputy Mineral Surveyor, to assist in running, measuring, and marking the lines
 corners and boundaries described in the foregoing field notes of the survey of the mining claim
 of J. H. Mathias and Chas. Strong
 known as the High Card, New Era, Cochise, I. X. L. and OHIO
 and showing the respective capacities in which they acted.

B. F. Horton, Chairman.
F. W. Keksie, Chairman.
 _____, Axman.
 _____, Flagman.

FINAL OATHS OF ASSISTANTS.

We, B. F. Horton and F. W. Keksie
 and _____, do solemnly swear that we assisted
Geo. C. Clark, United States Deputy Mineral Surveyor, in marking the corners and
 surveying the boundaries of the mining claim of
J. H. Mathias and Chas. Strong
 _____, known as the
Cochise, New Era, High Card, I. X. L. and Ohio, represented
 in the foregoing field notes as having been surveyed by said deputy mineral surveyor and under
 his direction; and that said survey has been in all respects, to the best of our knowledge and
 belief, faithfully and correctly executed, and the corner and boundary monuments established
 according to law and the instructions furnished by the United States Surveyor-General for

Arizona

B. F. Horton, Chairman.
F. W. Keksie, Chairman.
 _____, Axman
 _____, Flagman.

Subscribed and sworn to by the above-named persons before me
 this 2nd day of May, 1902, 1

J. M. O'Connell

**Notary Public in and for the County
 of Cochise, Territory of Arizona.
 My Commission expires Jan. 9 1904**

Affidavit of Five Hundred Dollars Improvements.

We, B. F. Norton, and F. W. Kelsie

of lawful age, being first duly sworn according to law, depose and say: that we are
and Ohio

acquainted with the Hitch. Concl. Mex. Mts. Cochise, I. X. I. mining claim, situate

in Warren ~~CA~~ Mining district, COCHISE County,

Arizona Territory, for which

J. H. Mathias and Chas. Strong

have made application for survey prior to application for patent under the provisions of the Act of Congress, approved May 10, 1872; and that the labor done and improvements made thereon by the applicant and their grantor exceed Five Hundred Dollars in value, and further that we are not personally interested in said mine.

B. F. Norton

F. W. Kelsie

TERRITORY OF ARIZONA, }
County of Cochise } ss:

Sworn to and subscribed before me, this 2nd

day of May, 1892, 189

J. M. O'Connell

Notary Public in and for the County of Cochise, Territory of Arizona. My Commission expires Jan. 9 1904

FINAL OATH OF U. S. DEPUTY MINERAL SURVEYOR

I, Geo. C. Clark, U. S. Deputy Mineral Surveyor, do solemnly swear that, in pursuance of instructions received from the United States Surveyor General for Arizona Territory, dated March 27th 1892, I have, in strict conformity to the laws of the United States, the official regulations and instructions thereunder, and the instructions of said Surveyor General, faithfully and correctly executed the survey of the Mining Claim of J. H. Mathias and Chas. Strong, known as the High Card, New Era, Cochise, I. X. L. and Ohio, situate in WARREN Mining District, Cochise County, Arizona, in Section Approximately Township No. 25 S, Range No. 24 E (unsurv.) G & S. R. B. & M and designated as Survey No. 1643, as represented in the foregoing field notes, which accurately show the boundaries of said mining claim as distinctly marked by monuments on the ground, and described in the attached copy of the location certificate, which was received by me from the Surveyor General with said instructions, and that all the corners of said survey have been established and perpetuated in strict accordance with the law, official regulations and instructions thereunder; and I do further solemnly swear that the foregoing are the true and original field notes of said survey and my report therein, and that the labor expended and improvements made upon said mining claim by claimant or their grantors are as therein fully stated, and that the character, extent, location and itemized value thereof are specified therein with particularity and full detail, and that no portion of said labor or improvements so credited to this claim has been included in the estimate of expenditures upon any other claim.

Geo. C. Clark, U. S. Deputy Mineral Surveyor.

Subscribed and sworn to by the said Geo. C. Clark, U. S. Deputy Mineral Surveyor, before me this 2nd day of May 1892.

J. M. Connel, Notary Public in and for the County of Cochise, Territory of Arizona. My Commission expires Jan. 9 1904

(4-687.)

Surveyor General's Certificate of Approval of Field Notes and Survey of Mining Claim.

Department of the Interior,

Office of U. S. Surveyor General,

Phoenix, Arizona

Sept. 15th, 1902

I, U. S. Surveyor General for *the District of Arizona*

do hereby certify that the foregoing and hereto attached Field Notes and Return of the

Survey of the Mining Claim of *J. H. Mathias & Chas. Strong*

....., known as the

Highland, New Era, Cochise, J. S. L. Ohio

situate in *Warren* mining district,

Cochise County, *Arizona*

in Section, Township No., Range No.

....., designated as Survey No. *1448*

executed by *Geo. G. Clark*, U. S. Deputy Mineral

Surveyor, *April 28th to May 2nd*, 1902, under my instructions dated

March 27th, 1902, have been critically examined and the

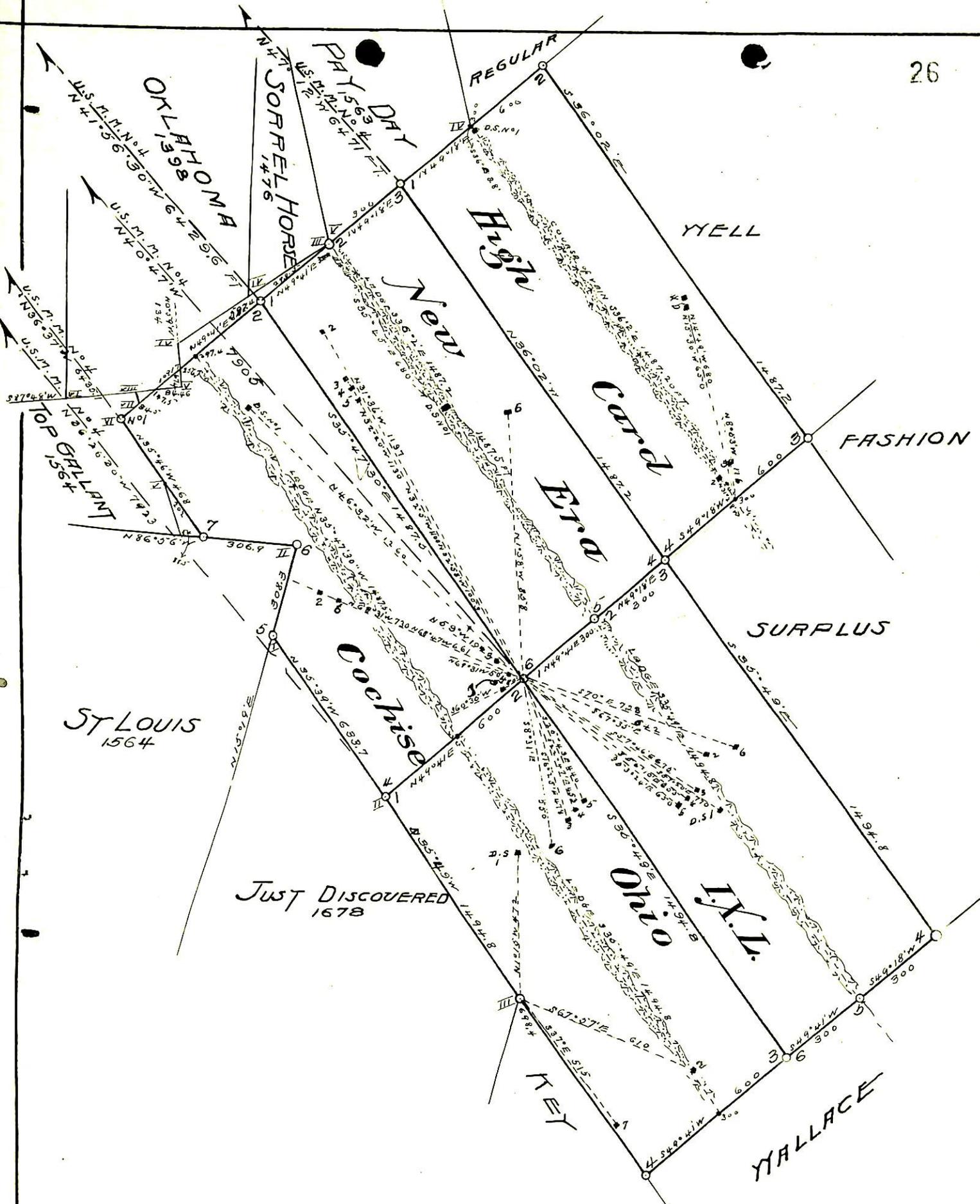
necessary corrections and explanations made, and the said Field Notes and Return, and

the Survey they describe, are hereby approved. A true copy of the copy of the location

certificate filed by the applicant for survey is included in the field notes.

Hugh A. Price

U. S. Surveyor General for *Arizona*



HIGH CARD GROUP

1648

