

Copied 4-14-1909.
A. L. H.

*W. H. A.
Platted*

1

FEB 17 1909
mch 23-09
April 8-09

4-683.

MINERAL SURVEY No. 2601

LOT No.

Arizona Land District.

FIELD NOTES

OF THE SURVEY OF THE MINING CLAIM OF

Mrs Anna Schurrer

KNOWN AS THE

Butter Cup

Cochise Mining District,

Cochise County, Arizona

Section ^{34~~7~~} 35, Township 155, Range 22E
₃ ₁₆₅

Surveyed under instructions dated Oct 16, 1908

by John A. Rockfellow
U. S. Mineral Surveyor.

Claim located See Location Notice, 1908

Survey commenced Dec 2, 1908

Survey completed Dec 3, 1908

6-822

Address of Claimant
Dragoon
Ariz

SURVEY No. 2601

BUTTERCUP LODE.

Beginning at Cor. No. 1, identical with Cor. No. 2 Sur. No. 2595 Eureka Lode, a granite rock 12 ins. above ground chiseled S.E.C.-E.2-2595 to which add S.W.C.-B.1-2601

Whence:-

Closing ~~cor.~~ Standard Sec. cor. secs. 34-35 Tp. 15 S. R. 22 E. as described by Deputy Wright in the field notes of the subdivision of T. 15 S. R. 22 E. in the year 1907, bears N. 43° 50' W. 572.6 ft.

Loc. cor. a mound of stones 3 ft. high 3 ft. base bears S. 52° 03' W. 163 ft.

A cross (x) and B.R. 2-2595, to which add 1-2601, bears N. 8° 2' W. 113.5 ft.

*Cor No 1 Eureka Lode Sur No 2595 b7s N 19° 07' W 538.35 ft
Cor No 1 Black Hawk Lode Sur No 2288 b7s N 19° 20' E 594.6 ft*

Thence N. 32° 33' W.

490.0 Intersect 3rd std. Parallel South at East 133.0 ft. from

C.C. Secs. 34-35 and West 2553.3 ft ^{from} ~~1/4~~ cor on S. bdy Sec 35.

511.0 Center of road course E.N.E.

557.0 Slab fence ~~course~~ bears E. & W.

737.0 Intersect sec. line between secs. 34 and 35 at N. 0° 02'

E. 208.25 ft. from C.C. and S. 0° 02' W. ~~5071.75~~ ^{2431.75} ft

from ~~1/4~~ Cor. bet. Secs. ~~26-27~~ 34-35

825.4 Intersect line 7-6 Sur. No. 2595 ^{Eureka Lode} at S. 70° 15' W. 160.4

ft. from Cor. No. 7 Whence Cor No 1 Eureka Lode b7s S 25° 50' E 268.2 ft

865.0 Center of ~~road~~ ^{60 ft. wide} course E.N.E.

1470.1 To Cor. No. 2, identical with location, only a few rocks of the original monument remaining. Set a granite rock 28 x 15 x 8 ins. 16 ins. in ground, chiseled N.W.C.-B.2-2601

Whence:-

A cross (x) and B.R. 2-2601 chiseled on granite bedrock bears N. 28° 6' W. 80.0 ft.

A cross (x) and B.R.2-2601 chiseled on granite bedrock bears N.70° 08' W. 80.7 ft.

Thence N. 54° 12' E.

305.5 To Cor. No.3, set a granite rock 30 x 14 x 6 ins. 15 ins. in ground to bedrock, chiseled N.C.E.-B.3-2601

Whence:-

Loc. N. Center end bears N.24° 52' W. 19.0 ft.

A cross (x) and B.R.3-2601 chiseled on granite bedrock bears S.9° 7' W. 75.4 ft.

No other bearings available

Thence N. 64° 15' E.

163.4 Intersect sec. line between secs. 34 and 35

at N.0° 02' E. 1075.90 ft. from C.C. and

S.0° 02' W. ~~1564.10~~^{1564.10} ft. from ~~1/4~~ corner bet secs. ~~36-37~~ 34-35

300.0 To Cor. No.4, identical with location, a pine post 4 ins. sq. 3 ft above ground in mound of stone, scribe N.E.C.-B.4-2601

Whence:-

A cross (x) and B.R.4-2601 chiseled on granite bedrock bears S.37° 13' W. 35.95 ft.

A cross (x) and B.R.4-2601 chiseled on granite bedrock bears S.32° 28' E. 10.80 ft.

Thence S. 23° 12' 30" E.

66.0 Monument of stone

400.0 W. end retaining wall 12 ft. high, of old smelter.

580.0 Center of sand wash 60 ft. wide course E.N.E.

615. Fence corner brs. S.66° 47' 30" W. 3.0 ft.

650. Point on fence. Continue on fence to

995. S. E. Corner post of fence (*barbed wire*)
 1022.0 Monument of stone
 1042. Center of road course E.N.E.
 1231.95 Intersect 3rd. Std. Parallel South at East 609.25 ft.
 from the cor. of secs. 34 and 35 as described by
 Deputy Wright in the field notes of the subdivision
 of Tp. 15 S. R. 22 E. in the year 1907 *and West 2077.05 ft*
from the 1/4 cor on S. by Sec 35.
 1455.4 To Cor. No.5. Set a granite rock 24 x 17 x 8 ins. 14 ins.
 in the ground, chiseled S.E.C.-B.5-2601

Whence:-

- . Loc. cor, a mound of stones 3 ft. high
 3-1/2 ft. base bears N.54° 12' E.19.3
 ft.
 - . A cross (x) and B.R.1-1-1800, to which
 add 5-2601, chiseled on granite bed-
 rock bears S.28° 17' E. 148.5 ft.
- No other bearings available.

Thence S. 54° 12' W.

107.05 Cor. Nos.1-1-1800 Hidden Treasure and Cracker Jack Lodes
a granite rock firmly set in the ground
chiseled a cross (x) and 1-1800 H.T. 1-1800 C

262.65 To Cor. No.6, identical with location, a mound of stone
 3 ft. high 4 ft. base. Set a granite stone 26 x 14 x
 6 ins. 14 ins. in the ground, chiseled S.C.E.-B.6-
 2601. No other bearings available.

Thence S. 56° 59' W.

104.6 To Cor. No.1, the place of beginning
 Variation at all corners 13° 05' E.

A R E A.

	Acres
Total Area Butter Cup Lode	16.376 ✓
Less area in conflict with	
Sur.No.2595 Eureka Lode	Acres 1.676 ✓
Net Area Butter Cup Lode	<u>1.676</u> 14.700 Acres ✓

L O C A T I O N.

This claim is located in the S.E.1/4 of the S.E.1/4 of Sec.34 and S.W.1/4 of the S.W.1/4 of Sec.35 Tp.15 S. and N.E.1/4 of the N.E.1/4 Sec.3 Tp.16 S. R. 22 E. G. & S.R. B. & M. *in Cochise Mining District, Cochise Co., Arizona.*
 The presumed course of the lode is S.24° 52' E. 1500 ft. from N.C.E. (Cor.No.3) to S.C.E.(Cor.No.6)

A D J O I N I N G C L A I M S .

On the South:
 Cracker Jack and Hidden Treasure lodes Survey No.1800, Stein & Boerecka claimants.

On the West:
 Eureka lode Survey No.2595, B. F. Halderman claimant.

E x p e n d i t u r e o f F i v e H u n d r e d D o l l a r s .

I certify that the value of the labor and improvements on this claim, placed thereon by the claimant or her grantors, is not less than five hundred dollars, and that said improvements consist of:-

- From Cor. No.3.
- Nº 1. The discovery shaft 6 x 8 ft. 10 ft. deep which bears S.20° 47' E. 97 ft.
The vein is broad extending to the lode line

Value at \$10 per ft. \$100.00

No. 2. A shaft 5 x 7 ft. 12 ft. deep
which bears S.40° 50' E. 216 ft.

Value at \$10 per ft. 120.00

No. 3. A shaft 4 x 5 ft. inside cribbing
25 ft. deep in decomposed granite bears S.27° 45' E. 770 ft.

Value at \$5 per ft. 125.00

No. 4. A shaft 6 x 6 ft. inside cribbing
24 ft. deep to water bears
S.44° 55' E. 710 ft.

Value at \$5 per ft. 120.00

No. 5. A shaft 5 x 5 ft. inside cribbing
25 ft. deep to water bears
S.40° 10' E. 750 ft.

Value at \$5 per ft. 125.00

From Cor. No. 5.

No. 6. A shaft 6 x 8 ft. 10 ft. deep
bears N.31° W. 230 ft.

Value at \$10 per ft. 100.00

\$690.00

Other Improvements.

From Cor. No. 5.

A shaft 5 x 7 ft. 10 ft. deep bears
N:60° 55' W. 230 ft., claimant unknown.

A house 12 x 48 ft. course of long dimension
S.66° W., the S.E. Cor. of which bears
N.23° 32' W. 682 ft.

*A barn the S.E. Cor. of which
bears N32°38'W 713 ft. Barn approx-
imately 18ft N70°E X 12ft*

I N S T R U M E N T .

This survey was made with a Young & Sons Mountain transit provided with Smith Solar attachment. The courses were deflected from the true meridian as determined by direct solar observations. The distances were measured with 50 ft. and 500 ft. steel tapes.

The disagreement bet. these field notes and Tombstone, Ariz., those of adjoining surveys are due to errors in the latter.

Jan. 23, 1909.

John A. Rockfellow
U. S. Mineral Surveyor.

FINAL OATHS FOR SURVEYS.

LIST OF NAMES.

A list of the names of the individuals employed by John A. Rockfellow
United States Mineral Surveyor, to assist in running, measuring, and marking the lines, corners, and
boundaries described in the foregoing field notes of the survey of the mining claim of _____

known as the Mrs Anna Scherrer
Butter Cup

and showing the respective capacities in which they acted.

John M. Ritchie, Chainman.
_____, Chainman.

_____, Axman.

_____, Flagman.

FINAL OATHS OF ASSISTANTS.

I
We,

~~James M. Platt~~ John M. Ritchie
and ~~S. B. Mitchell~~, do solemnly swear that we assisted John A.

Rockfellow, United States Mineral Surveyor, in marking the corners and surveying
the boundaries of the mining claim of Mrs Anna Scherrer

known as the Butter Cup

represented in the foregoing field notes as having been surveyed by said mineral surveyor and under his
direction; and that said survey has been in all respects, to the best of our knowledge and belief, faithfully
and correctly executed, and the corner and boundary monuments established according to law and the instruc-
tions furnished by the United States Surveyor-General for Arizona

John M. Ritchie, Chainman.

_____, Chainman.

_____, Axman.

_____, Flagman

Subscribed and sworn to by the above-named persons before me this 24

day of January, 1909

John A. Rockfellow
Notary Public
My Com. expires Mar 14 1911


FINAL OATH OF U. S. MINERAL SURVEYOR.

I, John A. Rockfeller, U. S. Mineral Surveyor, do solemnly swear that, in pursuance of instructions received from the United States Surveyor General for Arizona, dated Oct 16 1908, I have, in strict conformity to the laws of the United States, the official regulations and instructions thereunder, and the instructions of said Surveyor General, faithfully and correctly executed the survey of the Mining Claim of Mrs Anna Scherrer, known as the Butter Cup, situate in Cochise Mining District, Cochise County, Arizona, in Section 34 + 35, Township No. 155, Range No. 22 E, and designated as Survey No. 2601, as represented in the foregoing field notes, which accurately show the boundaries of said mining claim as distinctly marked by monuments on the ground, and described in the attached copy of the location certificate, which was received by me from the Surveyor General with said instructions, and that all the corners of said survey have been established and perpetuated in strict accordance with the law, official regulations and instructions thereunder; and I do further solemnly swear that the foregoing are the true and original field notes of said survey and my report therein, and that the labor expended and improvements made upon said mining claim by claimant or her grantors are as therein fully stated, and that the character, extent, location, and itemized value thereof are specified therein with particularity and full detail, and that no portion of said labor or improvements so credited to this claim has been included in the estimate of expenditures upon any other claim.

John A. Rockfeller
U. S. Mineral Surveyor.

Subscribed and sworn to by the said John A. Rockfeller
U. S. Mineral Surveyor, before me Saml L. Rockfeller
this Twenty Third
day of Jan, 1909

Saml L. Rockfeller
Notary Public
by Commission Expires
Oct 15 1912



Affidavit of Five Hundred Dollars Improvements.

We, *James M. Platt* and *J. M. Ritchie*

of lawful age, being first duly sworn according to law, depose and say: That we are

acquainted with the *Buttercup* mining claim,

situate in *Cochise* Mining district, *Cochise* County,

Arizona Territory, for which *Mrs Anna Scherrer*

has made application for survey prior to application for patent under the provisions

of the act of Congress, approved May 10, 1872; and that the labor done and improve-


ments made thereon by the applicant and her grantor exceed Five Hundred

Dollars in value, and further that we are not personally interested in said mine.

James M. Platt
J. M. Ritchie

TERRITORY OF ARIZONA, }
County of *Cochise* } ss:

Sworn to and subscribed before me, this *21*



day of *January*, 190*9*
and *19* day of *February* 190*9*

John A. Rockwell
Notary Public

27669b1m2-07

My Com. expires *Mar 14* 1911

Notice of Mining Location

11

LODE CLAIM

To All Whom It May Concern:

This Mining Claim, the name of which is the Butter Cup.
Mining Claim, situate on lands belonging to the United States of America, and in which there are valuable mineral deposits, was entered upon and located for the purposes of exploration and purchase by Mrs. Annie Scherrer

Citizen of U.S.A.
(Locator must insert either "a citizen of the United States," or, "who has declared his intention to become a citizen of the United States.")

the undersigned, on the 26th day of August 1905.

The length of this claim is Fifteen hundred feet,
and I claim 600 feet,
in a northwesterly direction and 900

feet in a southeasterly direction from
the center of the discovery shaft, at which this notice is posted, lengthwise of the claim, together
with 300 feet in width of the surface grounds, on each
side of the center of said claim. The general course of the lode deposit and premises is from the
Northwest to the Southeast

The claim is situated and located in the Cochise Mining District, in
Cochise County, in the Territory of Arizona, about 250 yards
in a westerly direction from Russellville School house Partly
Parallel with Patented Millsite of W.D.Hubbards on the south about 5 miles
in a north westerly direction from Dagoon.

The surface boundaries of the claim are marked upon the ground as follows: Beginning at
Monument of stone.

at a point in a northwesterly direction 600 feet from
the discovery shaft (at which this notice is posted), being in the center of the Northwest
end line of said claim; thence 300 feet to a monument of
stone, being the north corner of said claim; thence
1500 feet to a monument of stone, being at the
east corner of said claim; thence 300 feet
to a monument of stone at the center of the southeast end of said claim;
thence 300 feet to a monument of stone, being at the
south corner of said claim; thence 1500
feet to a monument of stone at the west corner of said claim;
thence 300 feet to the place of beginning.

All done under the provisions of Chapter Six, of Title XXXII, of the Revised Statutes of
the United States, and of an Act of the General Assembly of Arizona, entitled "An Act to
Revise and Codify the Laws of the Territory of Arizona," approved March 16, 1901.

Dated and posted on the ground this 26th day of August 1905.

Mrs. Annie Scherrer

Witness

Alexander Bannow.

Filed and recorded at request of Geo. Scherrer Nov. 4 A.D. 1905

at 9: A.M., in Book 35, Records of Mines at Page 81.

Territory of Arizona,)
County of Cochise.) SS.

I, C.A.McDonald, County Recorder in and for the County of Cochise, Territory of Arizona, do hereby certify that I have compared the annexed and foregoing copy with the original location notice of the Butter Cup mining Claim, situated in the Cochise Mining District, filed for record in my office on the 4th day of November A.D. 1905 and recorded in Book 35, Records of Mines at Page 81, and that the same is a full, true and correct copy of said original and of the whole thereof.

Given under my hand and seal of office this 14th day of October, A.D. 1908.


County Recorder.

U. S. SURVEYOR-GENERAL'S FINAL CERTIFICATE ON FIELD NOTES.

Department of the Interior,

OFFICE OF U. S. SURVEYOR-GENERAL,

Phoenix, Arizona,

June 10, 1909.

I, U. S. Surveyor-General for District of Arizona.

do hereby certify that the foregoing transcript of the Field Notes, return and approval of the survey of the mining claim of

MRS. ANNA SCHERRER

known as the BUTTER CUP

situate in COCHISE

Mining District, COCHISE County, ARIZONA

in Sections 34 & 35, Township No. 15 S., 16 S., Range No. 22 E., 22 E., and

designated as Survey No. 2601, has been correctly copied from the originals on file in this office; that said Field Notes furnish such an accurate description of said mining claim as will, if incorporated into a patent, serve fully to identify the premises, and that such reference is made therein to natural objects or permanent monuments as will perpetuate and fix the locus thereof.

And I further certify that five hundred dollars' worth of labor has been expended or improvements made upon said mining claim by claimant or her grantors, and that said improvements consist of 6 shafts, total value \$690.00

and that no portion of said labor or improvements has been included in the estimate of expenditures upon any other claim.

I further certify that the plat thereof, filed in the U. S. Land Office at Phoenix, Arizona, is correct and in conformity with the foregoing Field Notes.

Frank S. Ingalls,

United States Surveyor-General for Arizona.

4-687.

**SURVEYOR-GENERAL'S CERTIFICATE OF APPROVAL OF FIELD
NOTES AND SURVEY OF MINING CLAIM.**

Department of the Interior,

Office of U. S. Surveyor-General,

Phoenix, Arizona,

June 10, 1909.

I, U. S. Surveyor-General for District of Arizona

do hereby certify that the foregoing and hereto attached Field Notes and Return of the Survey of the
Mining Claim of MRS. ANNA SCHERRER

....., known as the

BUTTER CUP

situate in COCHISE Mining District,

COCHISE

County,

ARIZONA

in Section S 34 & 35, Township No. 15 S., 16 S., Range No. 22 E. 22 E.

....., designated as Survey No. 2601

executed by John A. Rockfellow, U. S. Deputy Mineral

Surveyor, Dec. 2-3, 1908., under my instructions dated

Oct. 16, 1908., have been critically examined and the necessary

corrections and explanations made, and the said Field Notes and Return, and the Survey they describe,

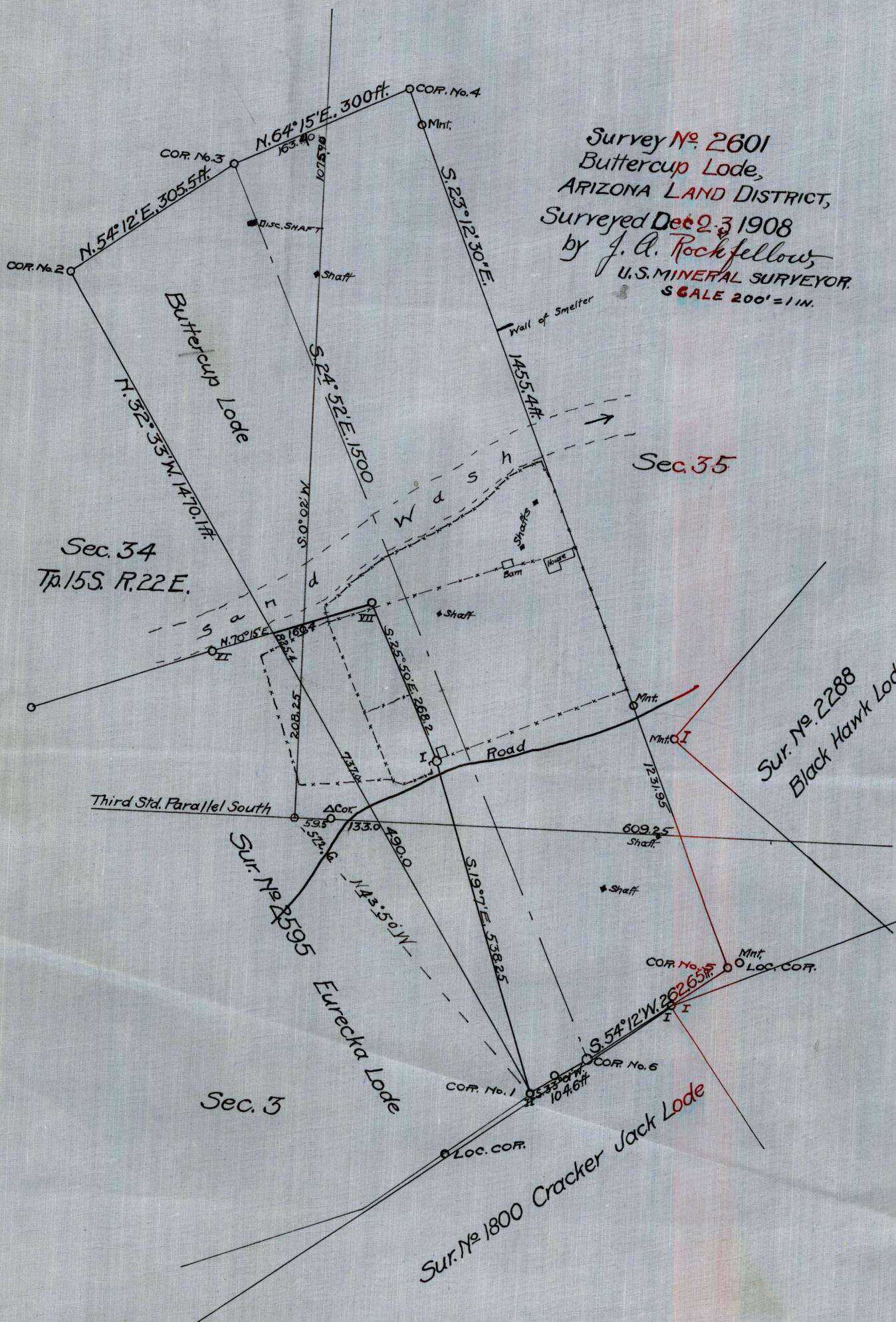
are hereby approved. A true copy of the copy of the location certificate filed by the applicant for

survey is included in the field notes.

Frank A. Dgalls

U. S. Surveyor-General for Arizona.

Survey No. 2601
Buttercup Lode,
ARIZONA LAND DISTRICT,
 Surveyed Dec 2-3 1908
 by *J. A. Rockefeller,*
 U.S. MINERAL SURVEYOR.
 SCALE 200' = 1 IN.



UNITED STATES DEPARTMENT OF THE INTERIOR
BUREAU OF LAND MANAGEMENT
ARIZONA STATE OFFICE

NOTICE OF CANCELLATION OF MINERAL SURVEY

The Butter Cup lode, M.S. 2601, located in sections 34 and 35, Township 15 South, Range 22 East, and section 3, Township 16 South, Range 22 East, Gila and Salt River Meridian, Arizona, is hereby canceled.

This claim has not been filed with the Arizona State Office, Bureau of Land Management, in accordance with Section 314, 90 STAT. 2769 (43 U.S.C. 1744).


This cancellation was necessitated to clear the record.

The Mineral Survey Plat shall be noted as follows:

“Butter Cup lode, M.S. 2601, was canceled December 6, 2017, by memo 9605 (956) M.S. 2601, which is now a part of the original field notes.”

December 5, 2017

Date


Chief Cadastral Surveyor of Arizona